THE IWI AND HAPŪ OF TE ROHE O TE WAIROA and TRUSTEES OF THE TĀTAU TĀTAU O TE WAIROA TRUST and THE CROWN

DEED OF SETTLEMENT SCHEDULE: ATTACHMENTS

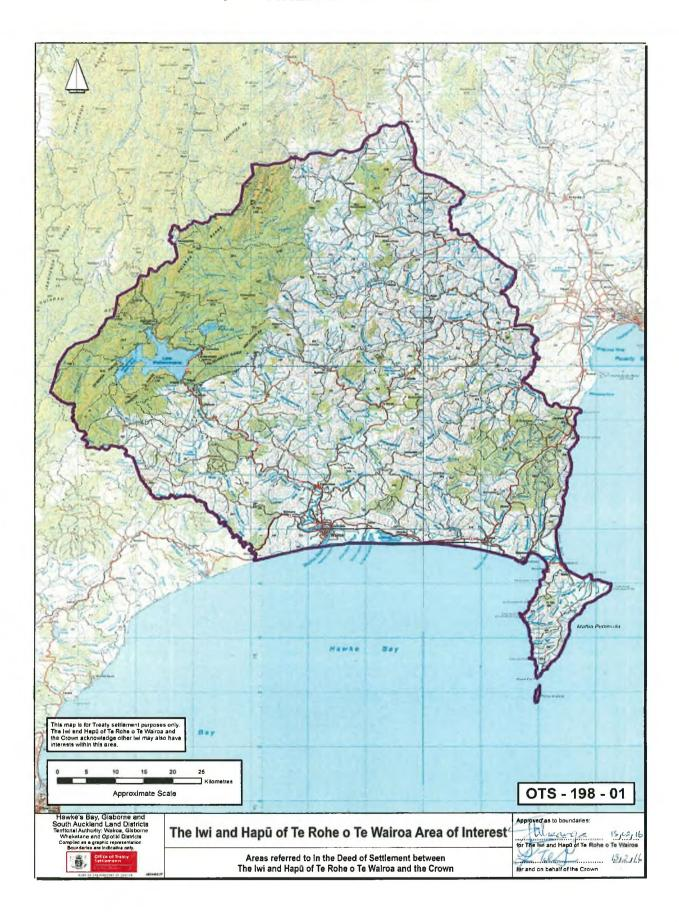


TABLE OF CONTENTS

1	AREA OF INTEREST	1
2	DEED PLANS	2
3	RFR LAND	. 31
4	DRAFT SETTI EMENT BILL	. 49



1 AREA OF INTEREST





Kumi Pakarae Conservation Area (OTS-198-02)

Mahia Peninsula Scenic Reserve (OTS-198-03)

Te Reinga Scenic Reserve Property A (OTS-198-04)

Mahia Peninsula Scenic Reserve (OTS-198-05)

Te Reinga Scenic Reserve Property A (OTS-198-06)

Wharerata Hill Scenic Reserve (OTS-198-07)

Hangaroa River and its tributaries (OTS-198-08)

Kumi Pakarae Conservation Area (OTS-198-09)

Mahia Peninsula Local Purpose (Esplanade) Reserve (OTS-198-10)

Mangaone Caves Historic Reserve (OTS-198-11)

Mangapoike River and its tributaries (OTS-198-12)

Maungawhio Lagoon (OTS-198-13)

Nuhaka River and its tributaries (OTS-198-14)

Otoki Government Purpose (Wildlife Management) Reserve (OTS-198-15)

Panekirikiri Conservation Area (OTS-198-16)

Portland Island Marginal Strip (OTS-198-17)

Ruakituri River and its tributaries (OTS-198-18)

Te Reinga Scenic Reserve property B (OTS-198-19)

Waiatai Scenic Reserve (OTS-198-20)

Waiau River and its tributaries within the area of interest (OTS-198-21)

Waikaretaheke River and its tributaries (OTS-198-22)

Wairoa River and its tributaries (OTS-198-23)

Whangawehi Stream and its tributaries (OTS-198-24)

Morere Recreation Reserve (OTS-198-25)

Morere Springs Scenic Reserve (OTS-198-26)

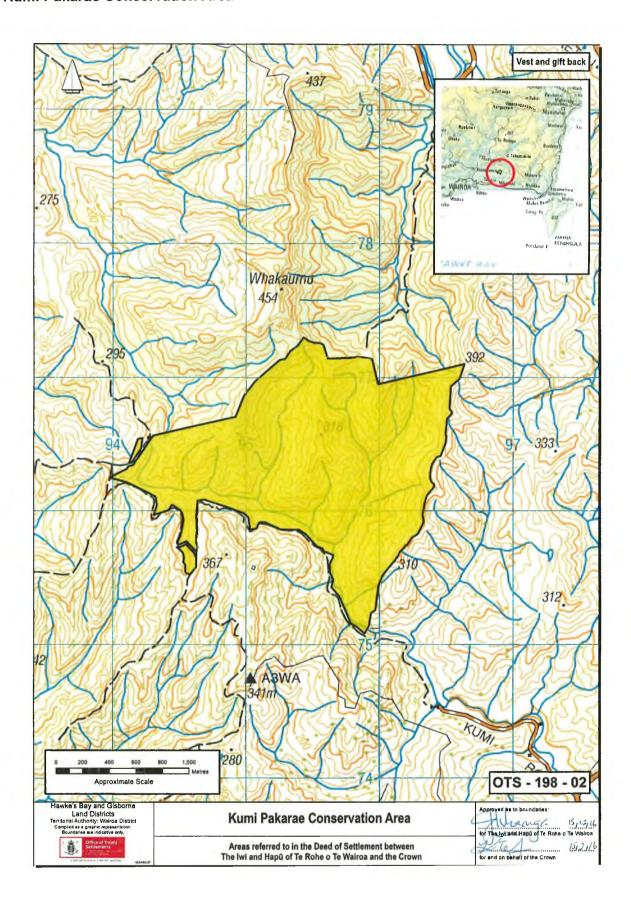
Morere Springs Scenic Reserve (OTS-198-27)


Un-named marginal strip (Waitaniwha) (OTS-198-28)

Otoki Government Purpose (Wildlife Management) Reserve (OTS-198-29)

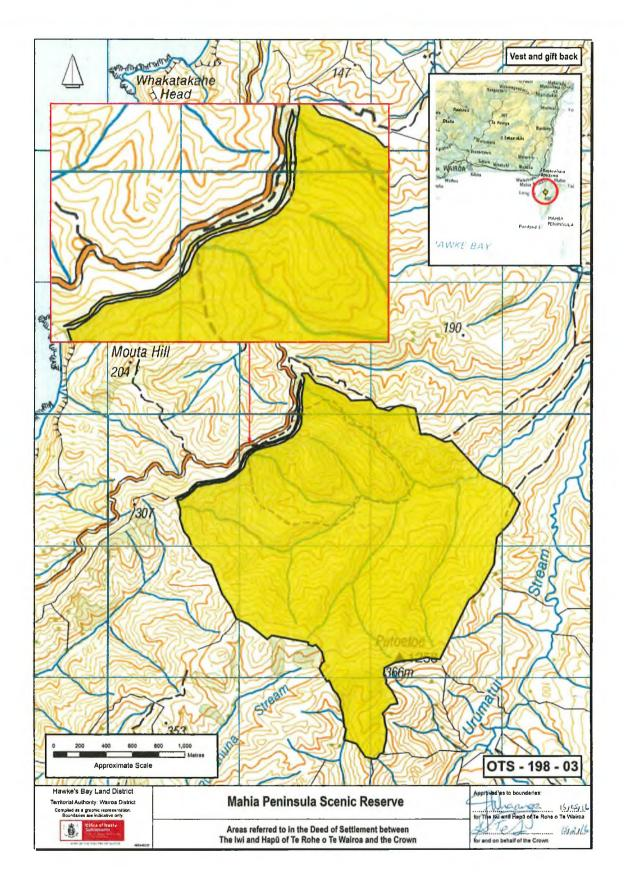
0

Kumi Pakarae Conservation Area



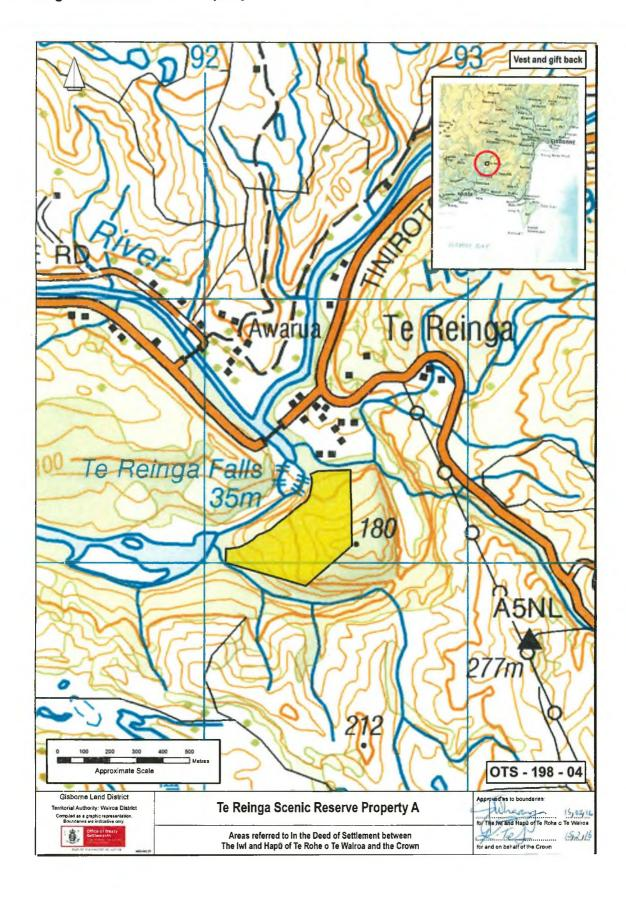


Mahia Peninsula Scenic Reserve



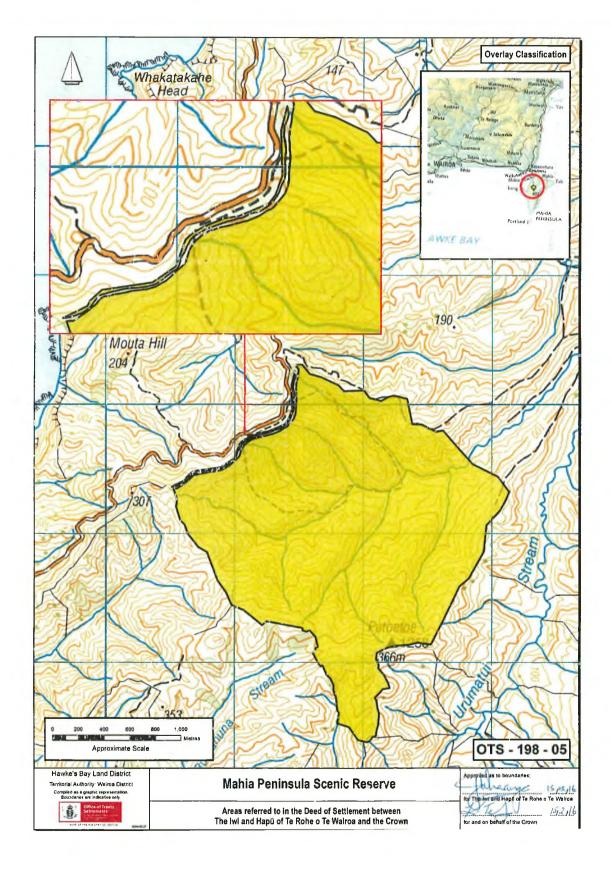
4

Te Reinga Scenic Reserve Property A



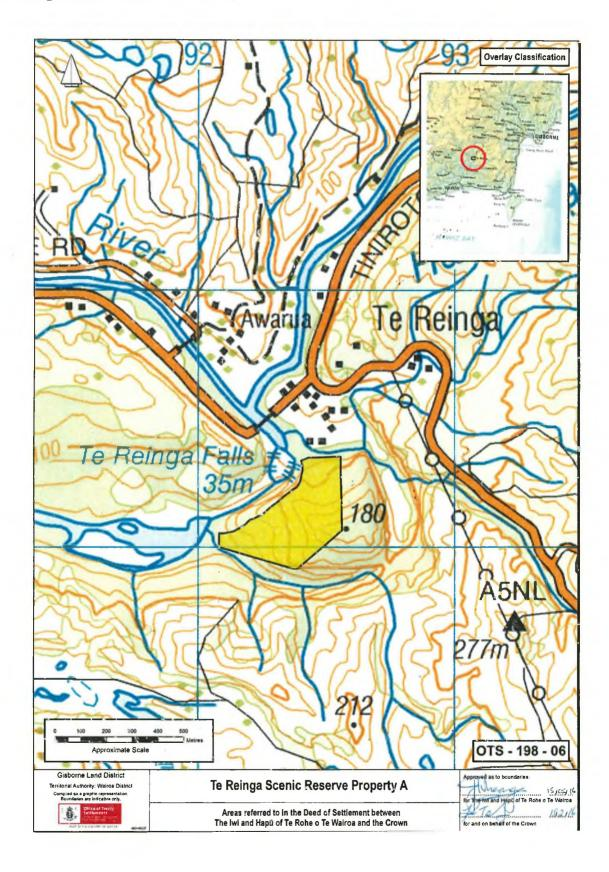


Mahia Peninsula Scenic Reserve



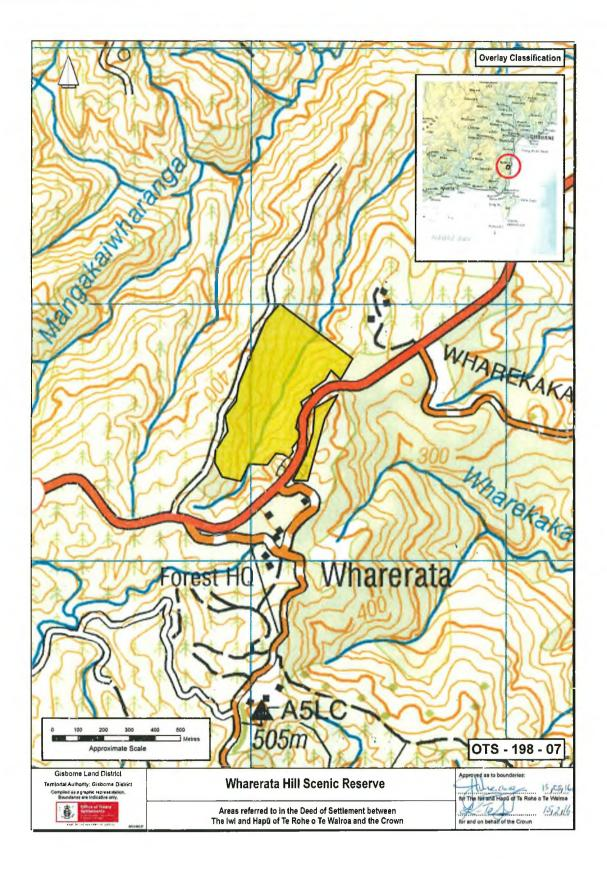


Te Reinga Scenic Reserve Property A



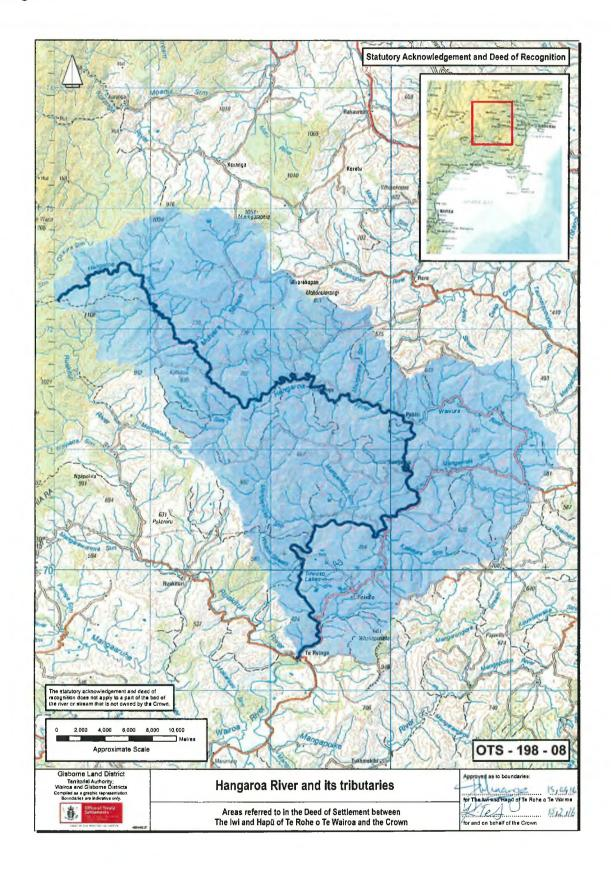


Wharerata Hill Scenic Reserve



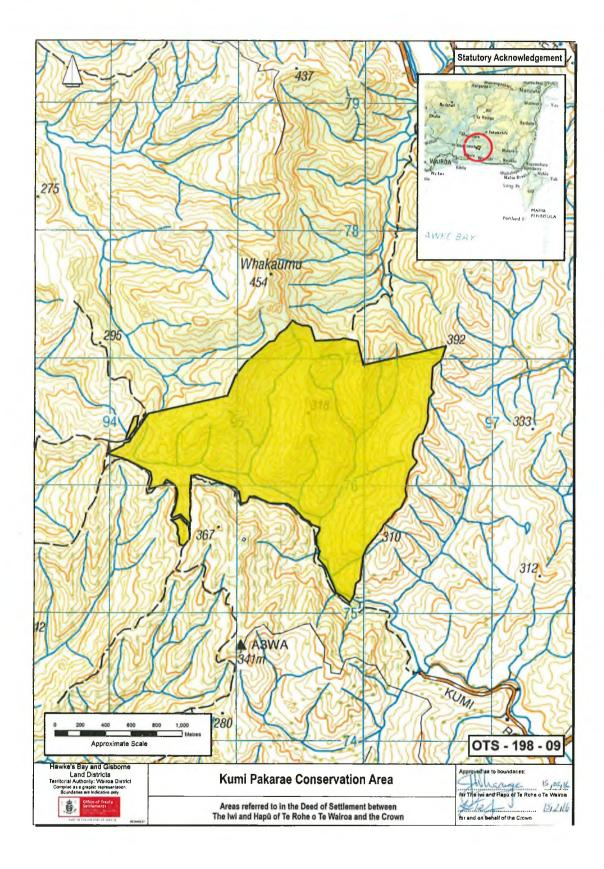


Hangaroa River and its tributaries



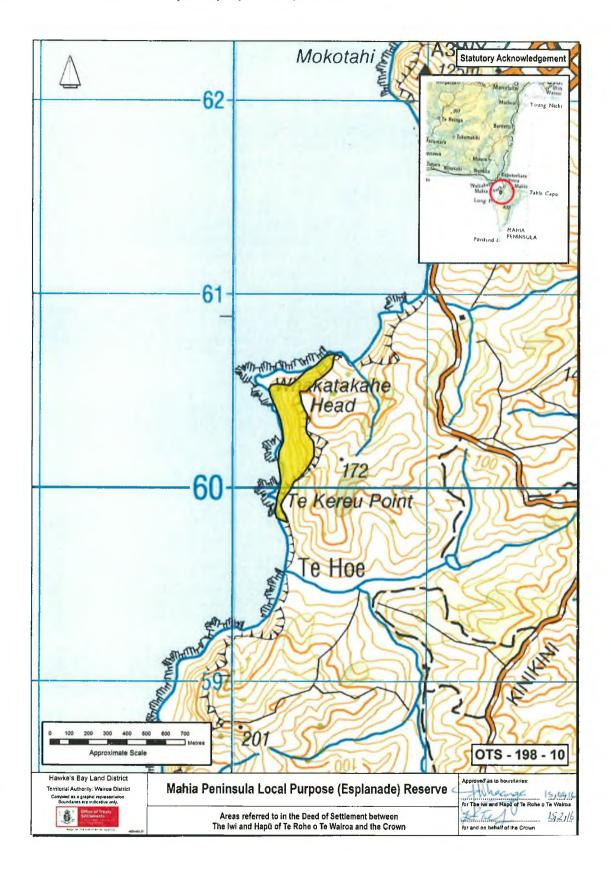


Kumi Pakarae Conservation Area





Mahia Peninsula Local Purpose (Esplanade) Reserve



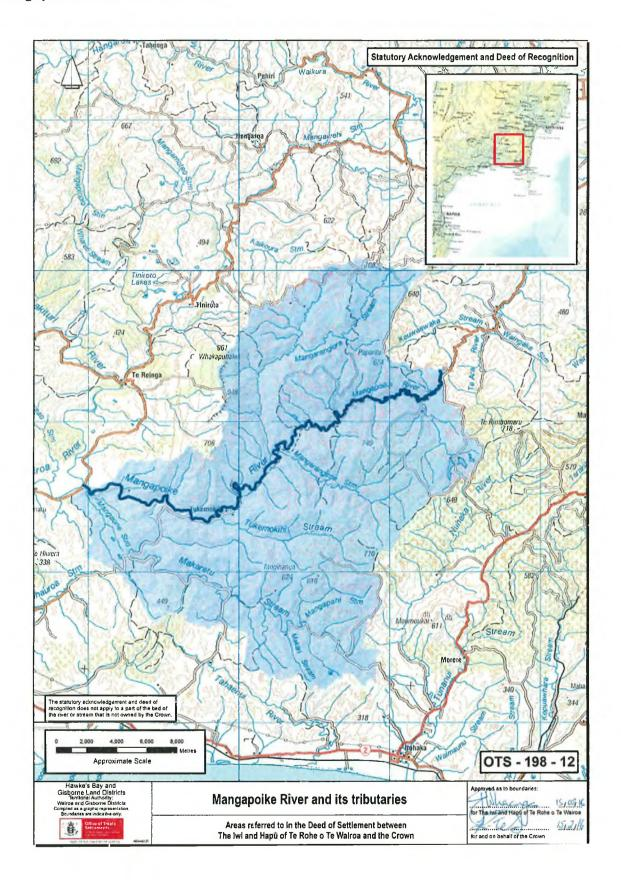


Mangaone Caves Historic Reserve



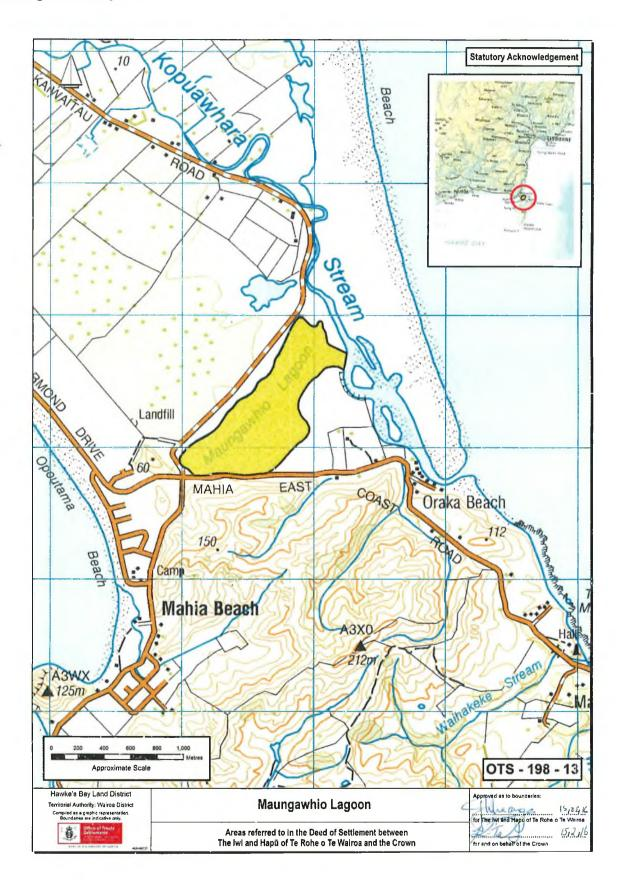


Mangapoike River and its tributaries



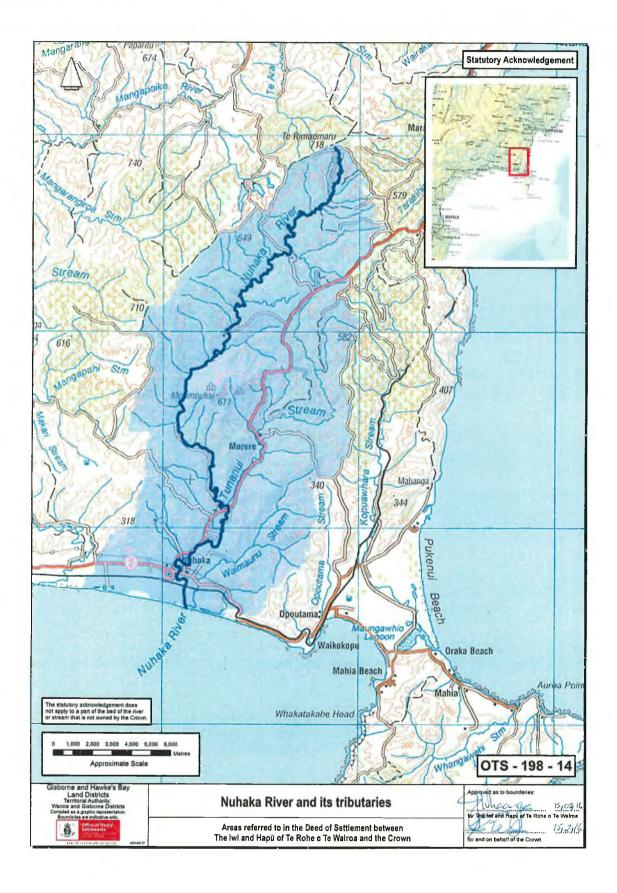


Maungawhio Lagoon



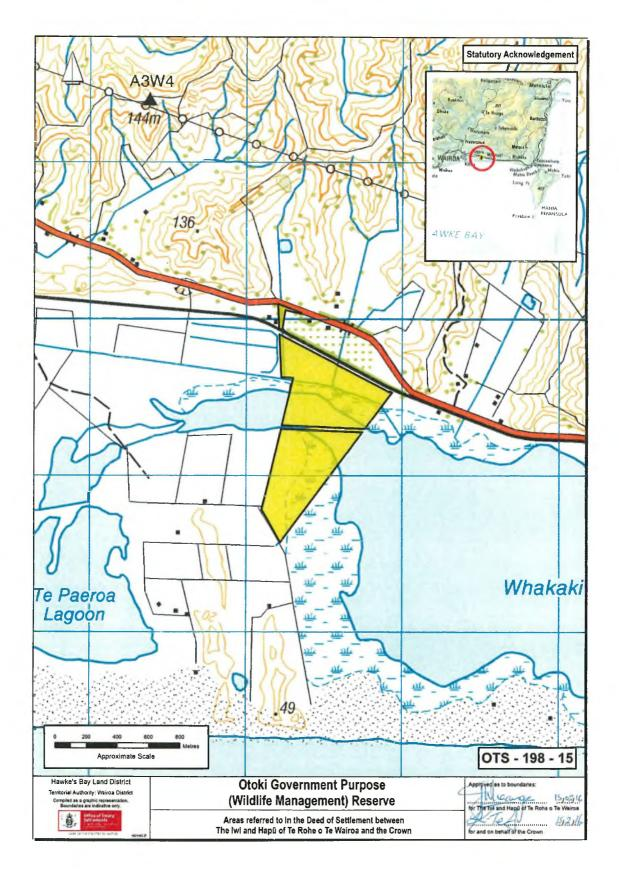


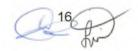
Nuhaka River and its tributaries



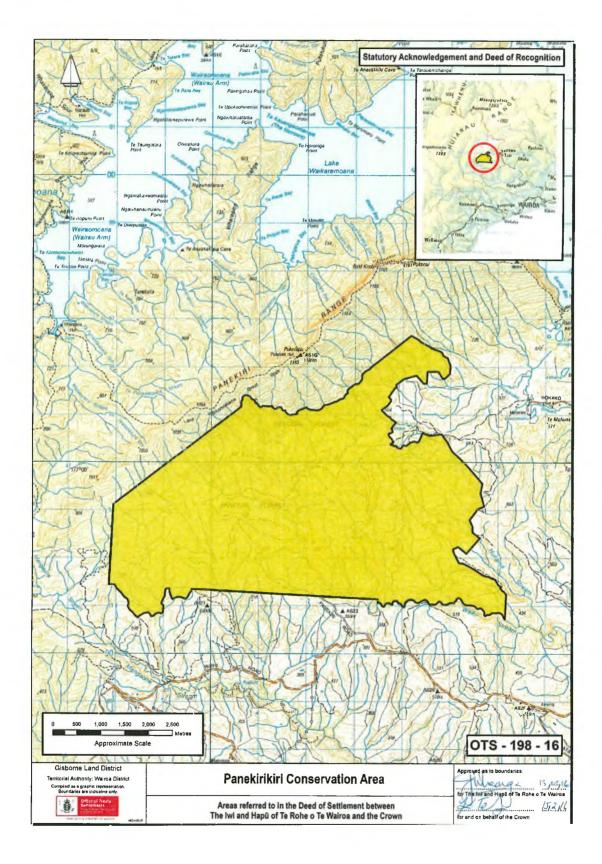


Otoki Government Purpose (Wildlife Management) Reserve

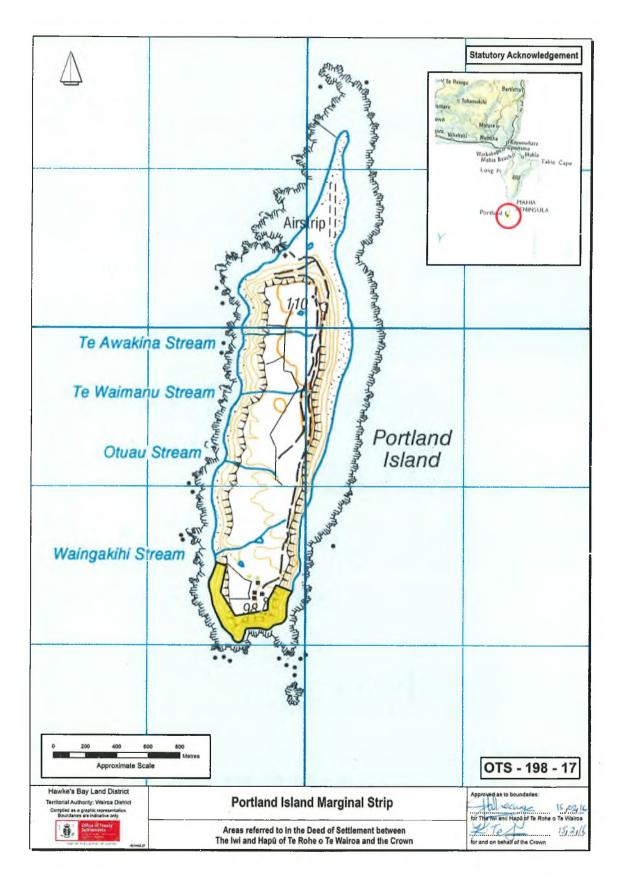




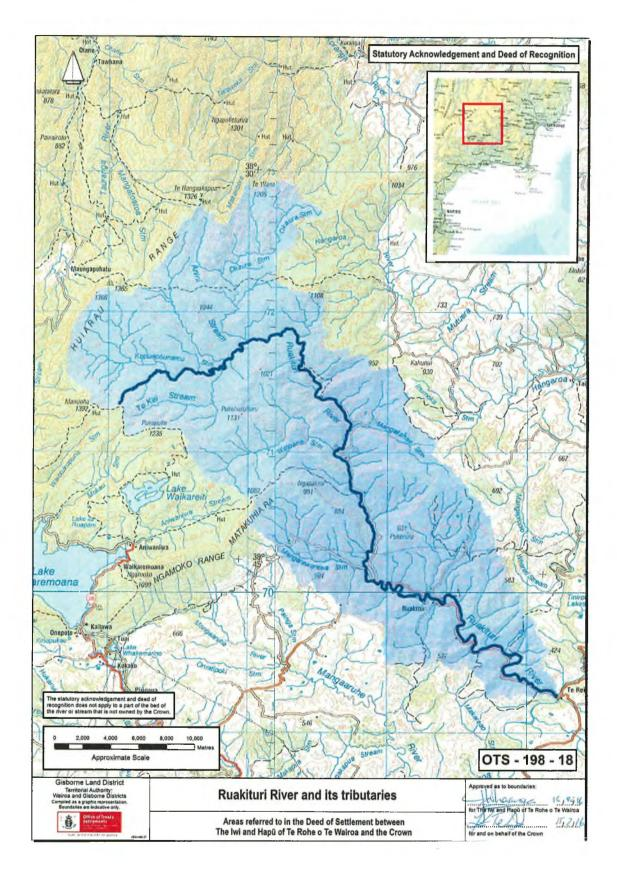
Panekirikiri Conservation Area



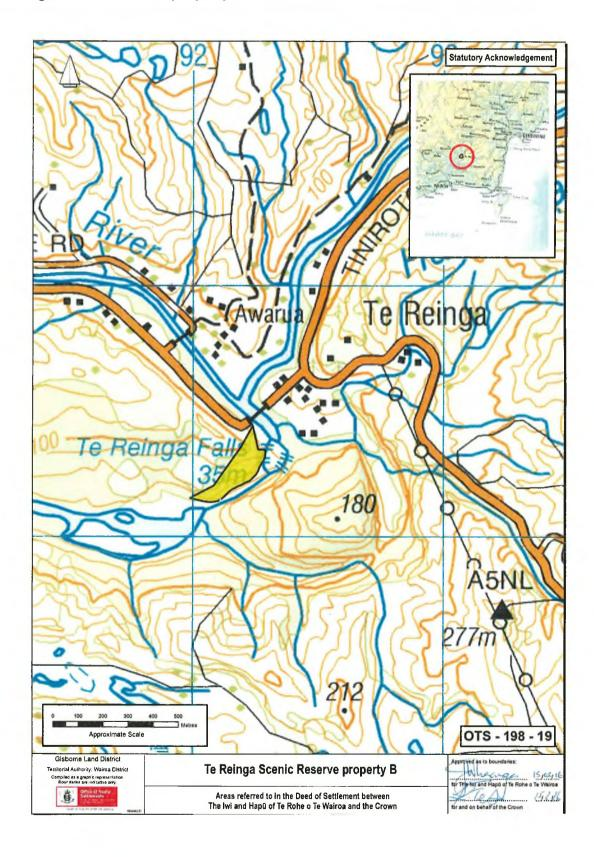
Portland Island Marginal Strip



Ruakituri River and its tributaries



Te Reinga Scenic Reserve property B



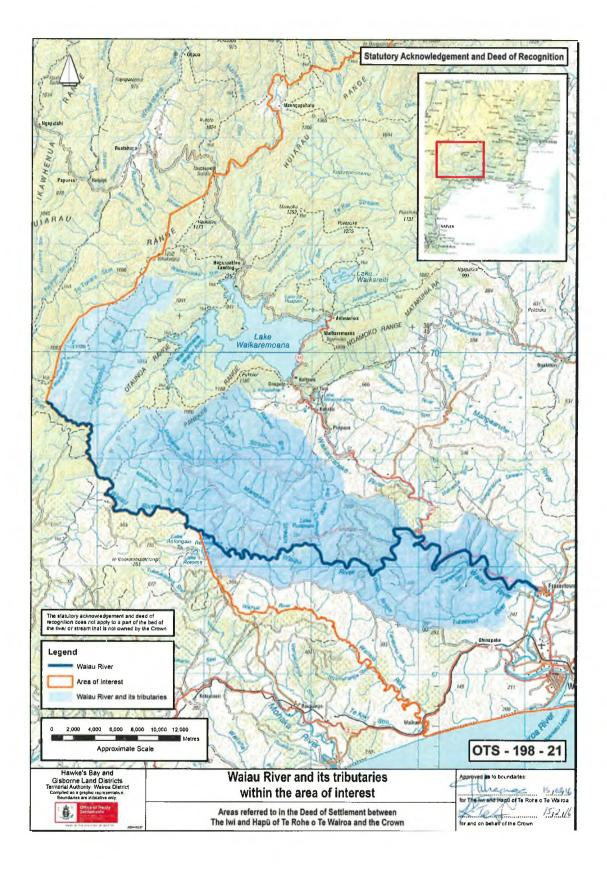


Waiatai Scenic Reserve



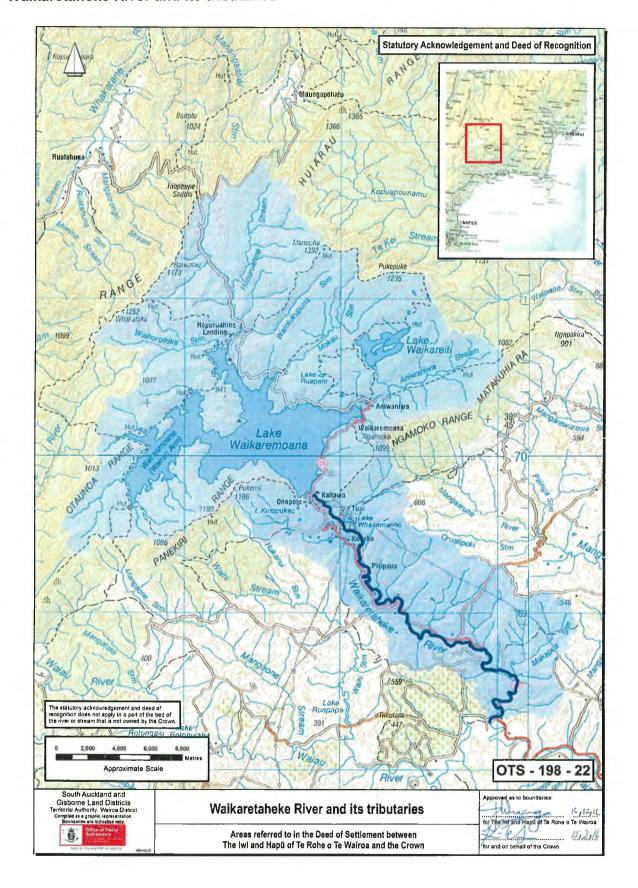


Waiau River and its tributaries



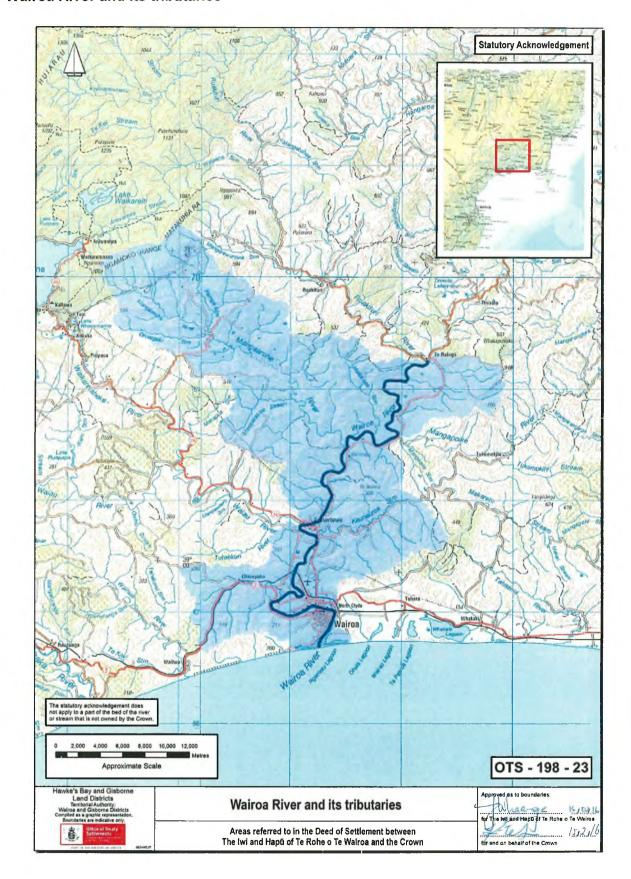


Waikaretaheke River and its tributaries



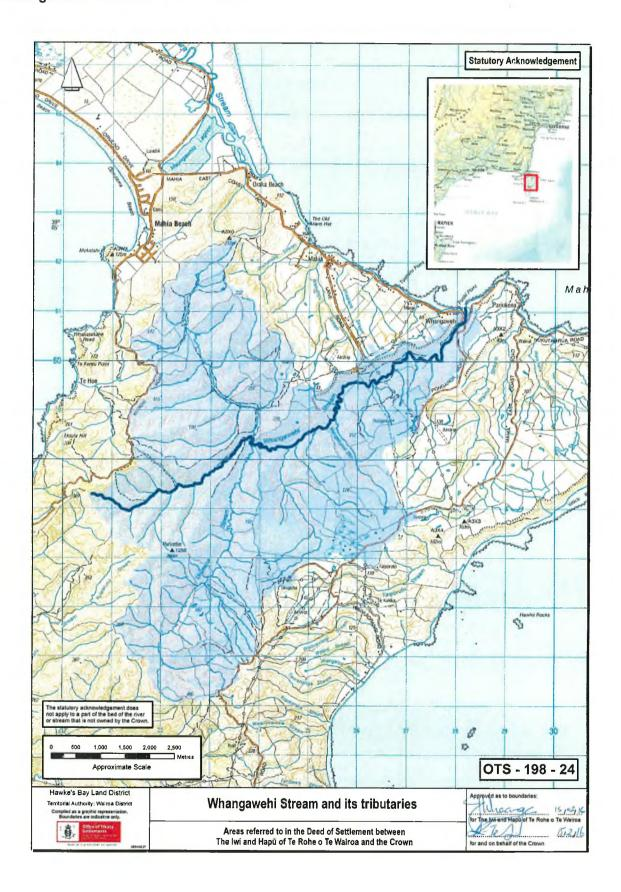


Wairoa River and its tributaries





Whangawehi Stream and its tributaries

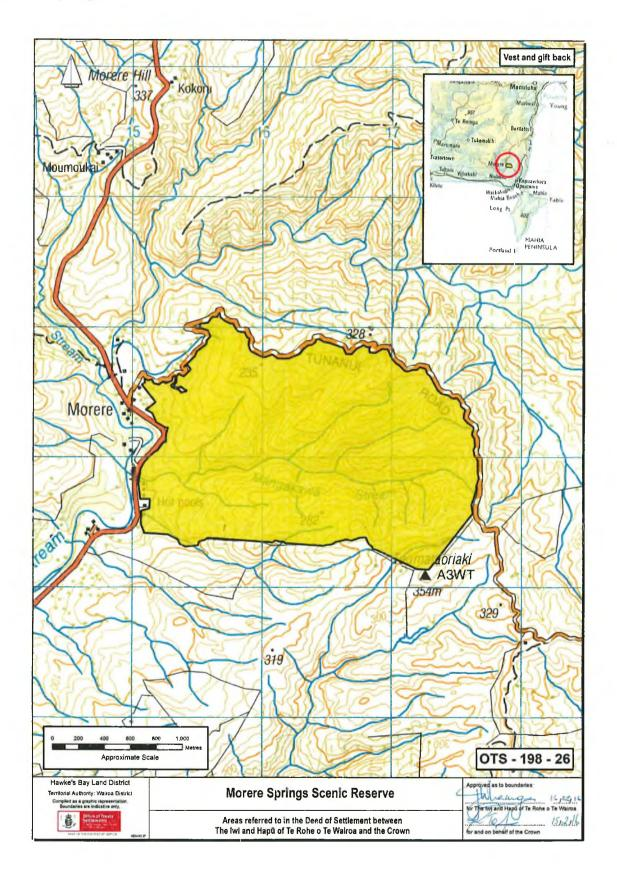


Morere Recreation Reserve



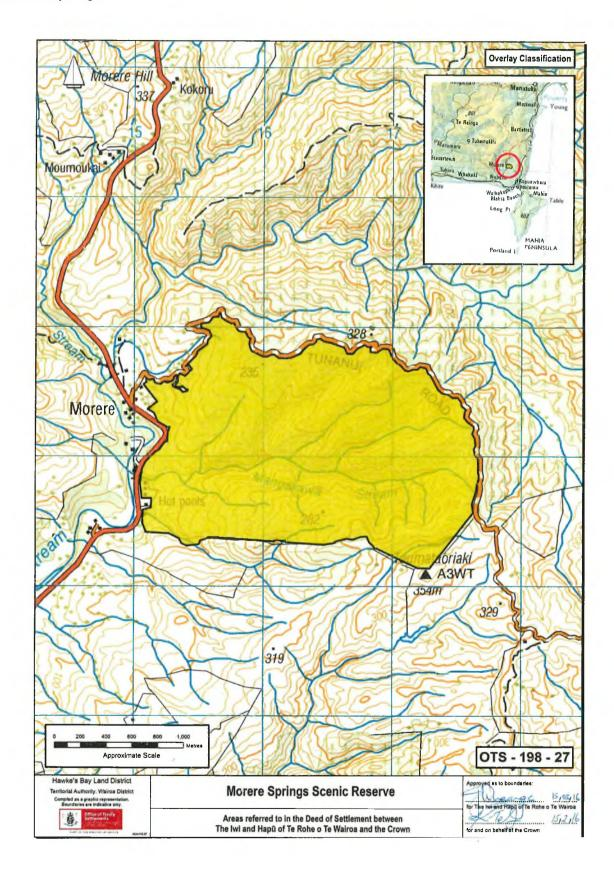


Morere Springs Scenic Reserve

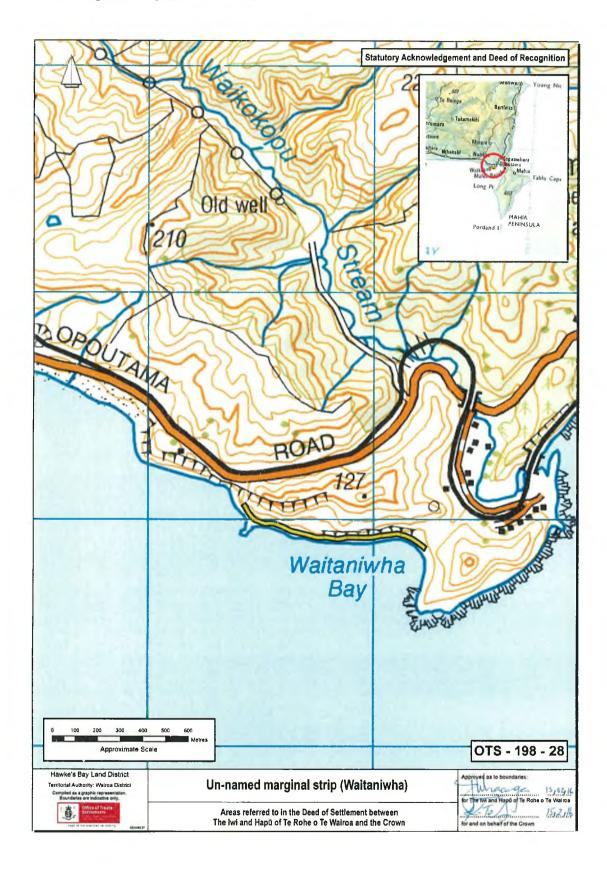




Morere Springs Scenic Reserve

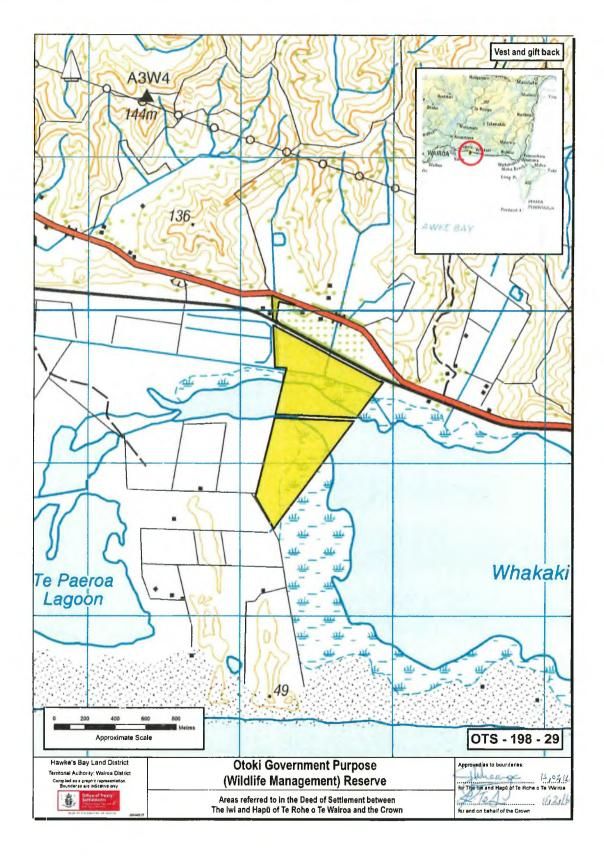


Un-named marginal strip (Waitaniwha)





Otoki Government Purpose (Wildlife Management) Reserve





3 RFR LAND

Land Holding Agency	Department of Cons	ervation
Agency ID	Property	Legal Description
80305	Erepeti Scenic Reserve	Gisborne Land District – Wairoa District 49.7763 hectares, more or less, being Section 1 Block XIIA Tuahu Survey District. All Gazette 1905, p 1919.
80358	Huramua Nature Reserve	Hawke's Bay Land District – Wairoa District 0.2517 hectares, more or less, being Lots 1 and 2 DP 6318. All computer freehold register HBK/1193.
80359	Jobsons Swamp Wildlife Reserve	Hawke's Bay Land District – Wairoa District 6.7538 hectares, more or less, being Block 15 Kopuawhara Crown Grant District. All Gazette notice 367003.1.
80375	Long Point Conservation Area	Hawke's Bay Land District – Wairoa District 0.5500 hectares, more or less, being Rural Section 43 Mahia.
80370	Kumi Pakarae Conservation Area	Gisborne Land District — Wairoa District 254.3607 hectares, more or less, being Lots 4, 5, and 6 DP 8027. Part Gazette 1985, p 1658. Hawke's Bay Land District — Wairoa District 9.7089 hectares, more or less, being Lots 2, 3, 4, 5, and 8 DP 22114. Part Gazette 1985, p 1658.
80378	Mahia Esplanade Reserve	Hawke's Bay Land District — Wairoa District 8.7800 hectares, more or less, being Rural Section 40 Mahia. All computer freehold register HBL1/659.
80380	Mahia Peninsula Scenic Reserve	Hawke's Bay Land District — Wairoa District 373.7955 hectares, more or less, being Lots 1 and 2 DP 8528, Lots 1 and 4 DP 6009, Lot 1 DP 17776 and Lot 1 DP 17799. All computer freehold register HBJ1/1273.



3: RFR LAND

Land Holding Agency	Department of Conservation		
Agency ID	Property	Legal Description	
80389	Mangaone Caves Historic Reserve	Hawke's Bay Land District – Wairoa District 1.3563 hectares, more or less, being Section 3 Block XVIII Nuhaka North Survey District. All Gazette notice 349888.2.	
80396	Mangatahae Conservation Area	Gisborne Land District – Wairoa District 1.3563 hectares, more or less, being Sections 1 and 2 Block VIII Tuahu Survey District. Part Gazette 1905, p 2765.	
80422	Morere Recreation Reserve	Hawke's Bay Land District – Wairoa District 0.2656 hectares, more or less, being Lot 12 DP 5368 and Section 84 Block XV Nuhaka North Survey District. All computer freehold register HBL1/1244.	
80423	Morere Springs Scenic Reserve	Hawke's Bay Land District – Wairoa District 362.1788 hectares, more or less, being Section 35 SO 6591, Section 37 SO 6342, Section 80 SO 8057, Section 36 SO 6641, Section 21 and Part Sections 11 and 14 SO 1800. All computer freehold register HBJ4/626 1.3807 hectares, more or less, being Lot 1 DP 19799. All computer freehold register HBL4/411.	
80434	Ngamotu Lagoon Wildlife Reserve	Hawke's Bay Land District – Wairoa District 101.2726 hectares, more or less, being Section 2 Block VI Clyde Survey District. All Gazette notice 242488.	
80459	Opoutama Sections Conservation Area	Hawke's Bay Land District – Wairoa District 10.6264 hectares, more or less, being Sections 38, 39, 41, 42, 43, 44, 45, 46, 47, 48, 49, 50, 51, 52 and Part Section 40 Block III Mahanga Survey District. All Gazette 1958, p 1082.	

3: RFR LAND

Land Holding Agency	Department of Conservation		
Agency ID	Property	Legal Description	
80460	Opoutama Stock Reserve	Hawke's Bay Land District – Wairoa District	
		0.8094 hectares, more or less, being Section 20 Block III Mahanga Survey District. Part <i>Gazette</i> 1922, p 3112.	
80710	Otoki Wildlife	Hawke's Bay Land District – Wairoa District	
	Reserve	0.7186 hectares, more or less, being Lot 1 DP 324372. All computer freehold register 98449.	
		9.3830 hectares, more or less, being Lot 3 DP 324372. All computer freehold register 98451.	
		39.4806 hectares, more or less, being Part Whakaki 1. All computer freehold register HBE3/889.	
80588	Te Reinga Scenic Reserve	Gisborne Land District – Wairoa District	
		15.6815 hectares, more or less, being Section 1 Block II and Section 5 Block VI Opoiti Survey District. Part <i>Gazette</i> 1912, p 1612.	
80653	Whakamahi Lagoon Wildlife Reserve	Hawke's Bay Land District – Wairoa District	
		136.9427 hectares, more or less, being Part Section 2 Block V Clyde Survey District. All computer freehold register HBM3/248	
		2.3478 hectares, more or less, being Part Section 3R SO 3991 and Section 4R SO 3991. All computer freehold register HBM3/249.	
80696	Wairoa River No 1	Gisborne Land District – Wairoa District	
	Marginal Strip	0.6900 hectares, more or less, being Section 1 SO 8364.	
80697	Wairoa River No 2 Marginal Strip	Hawke's Bay Land District – Wairoa District	
		0.4047 hectares, more or less, being Section 6 Block XVI Taramarama Survey District.	

3: RFR LAND

Land Holding Agency	Department of Conservation		
Agency ID	Property	Legal Description	
80719	Te Reinga Marginal Strip	Gisborne Land District – Wairoa District 6.4 hectares, approximately, being Crown Land SO 2392. Subject to Survey	
	Marginal Strip Waiau River	Gisborne Land District – Wairoa District 11.5335 hectares, more or less, being Crown Land SO 3621.	
80720	Ruakituri River Marginal Strips	Gisborne Land District – Wairoa District 19.6 hectares, approximately, being Crown Land SO 1405 and Crown Land SO 1648. Subject to Survey	
	Waiatai Scenic Reserve	Hawke's Bay Land District – Wairoa District 0.3920 hectares, more or less, being Section 26 Block II Clyde Survey District. All computer freehold register HBK1/1197	
	Marginal Strip Wairoa River	Gisborne Land District – Wairoa District 1.770 hectares, more or less, being Section 2 SO 8364.	
	Marginal Strip Mangapoike River	Gisborne Land District – Wairoa District 6.2700 hectares, more or less, being Section 2 SO 8365.	
	Marginal Strip Waiau River	Gisborne Land District – Wairoa District 7.0820 hectares, more or less, being Crown Land SO 3621.	
	Marginal Strip Waiau River	Gisborne Land District – Wairoa District 0.3768 hectares, more or less, being Section 53 Ardkeen Settlement.	
	Marginal Strip Waiau River	Gisborne Land District – Wairoa District 6.3535 hectares, more or less, being Section 14 Block XIV Taramarama Survey District.	

Land Holding Agency	Department of Conservation	
Agency ID	Property	Legal Description
	Marginal Strip Makaretu River	Hawke's Bay Land District – Wairoa District 6.6400 hectares, more or less, being Section 7 Block XVI Opoiti Survey District.
	Marginal Strip Mangaone Stream	Hawke's Bay Land District – Wairoa District 3.3000 hectares, more or less, being Section 12 Block XIII Nuhaka North Survey District.
	Marginal Strip Mangaone Stream	Hawke's Bay Land District – Wairoa District 4.8070 hectares, more or less, being Part Section 13 Block XIII Nuhaka North Survey District.
	Marginal Strip Mangaone Stream	Hawke's Bay Land District – Wairoa District 0.2610 hectares, more or less, being Section 14 Block XIII Nuhaka North Survey District.
	Marginal Strip Wairoa River	Hawke's Bay Land District – Wairoa District 0.3035 hectares, more or less, being Section 7 Block XVI Taramarama Survey District.
	Marginal Strip Tutaekuri River	Hawke's Bay Land District – Wairoa District 3.9000 hectares, more or less, being Section 10 Block XIX Taramarama Survey District.
	Marginal Strip Tunanui River	Hawke's Bay Land District – Wairoa District 0.2111 hectares, more or less, being Section 109 Block XV Nuhaka North Survey District.
	Marginal Strip Tunanui River	Hawke's Bay Land District – Wairoa District 0.1005 hectares, more or less, being Section 20 Block XIX Nuhaka North Survey District.
	Marginal Strip Tunanui River	Hawke's Bay Land District – Wairoa District 0.0305 hectares, more or less, being Section 21 Block XIX Nuhaka North Survey District.

Land Holding Agency	Department of Conservation	
Agency ID	Property	Legal Description
	Marginal Strip Wairoa River	Hawke's Bay Land District – Wairoa District 1.0125 hectares, more or less, being Section 33 Block I Clyde Survey District.
	Marginal Strip Wairoa River	Hawke's Bay Land District – Wairoa District 0.4125 hectares, more or less, being Section 34 Block I Clyde Survey District.
	Marginal Strip Waikokopu Stream	Hawke's Bay Land District – Wairoa District 0.6275 hectares, more or less, being Section 25 Block X Nuhaka Survey District.
	Marginal Strip Waikokopu Stream	Hawke's Bay Land District – Wairoa District 0.3680 hectares, more or less, being Section 26 Block X Nuhaka Survey District.
	Marginal Strip Waikokopu Stream	Hawke's Bay Land District – Wairoa District 0.1060 hectares, more or less, being Section 27 Block X Nuhaka Survey District.
	Marginal Strip Waitaniwha Bay	Hawke's Bay Land District – Wairoa District 2.1650 hectares, more or less, being Section 29 Block X Nuhaka Survey District.
	Marginal Strip Mokotahi	Hawke's Bay Land District – Wairoa District 1.9120 hectares, more or less, being Section 45 Block V Mahanga Survey District.
	Marginal Strip Portland Island	Hawke's Bay Land District – Wairoa District 6.8700 hectares, more or less, being Section 3 Block XI Mahia Survey District. Part Gazette 1983, p 864
	Marginal Strip Kinikini (Parcel ID. 4221313)	Hawke's Bay Land District – Wairoa District 1.61 hectares, approximately, being Crown Land situated in Block VIII Mahia Survey District. Subject to Survey.

Land Holding Agency	Housing New Zealand Corporation	
Agency ID	Property	Legal Description
HSM0001240	Wairoa	Hawke's Bay Land District – Wairoa District
		0.1012 hectares, more or less, being Section 608 SO 9437. All computer freehold register HBC1/1313.
HSS0020203	Wairoa	Hawke's Bay Land District – Wairoa District
		0.0677 hectares, more or less, being Lot 21 DP 8125. All computer freehold register HBK1/499.
HSS0020204	Wairoa	Hawke's Bay Land District – Wairoa District
		0.0664 hectares, more or less, being Lot 12 DP 8125. All computer freehold register HBK1/496.
HSS0020206	Wairoa	Hawke's Bay Land District – Wairoa District
		0.0782 hectares, more or less, being Lot 26 DP 8127. All computer freehold register HBP1/1147.
HSS0020207	Wairoa	Hawke's Bay Land District – Wairoa District
		0.0859 hectares, more or less, being Lot 28 DP 8127. All computer freehold register HBP1/1149.
HSS0020220	Wairoa	Hawke's Bay Land District – Wairoa District
		0.0801 hectares, more or less, being Lot 32 DP 8127. All computer freehold register HBP1/1162.
HSS0020341	Wairoa	Hawke's Bay Land District – Wairoa District
		0.0930 hectares, more or less, being Lot 6 DP 8181. All computer freehold register HBP1/880.
HSS0020342	Wairoa	Hawke's Bay Land District – Wairoa District
		0.1007 hectares, more or less, being Lot 5 DP 8181. All computer freehold register HBP1/879.
HSS0020367	Wairoa	Hawke's Bay Land District – Wairoa District
		0.0765 hectares, more or less, being Lot 4 DP 8183. All computer freehold register HBJ4/214.



Land Holding Agency	Housing New Zealand Corporation	
Agency ID	Property	Legal Description
HSS0020453	Wairoa	Hawke's Bay Land District – Wairoa District
		0.0695 hectares, more or less, being Lot 20 DP 8567. All computer freehold register HBJ2/5.
HSS0020454	Wairoa	Hawke's Bay Land District – Wairoa District
		0.0948 hectares, more or less, being Lot 21 DP 8567. All computer freehold register HBJ2/6.
HSS0020456	Wairoa	Hawke's Bay Land District – Wairoa District
		0.1069 hectares, more or less, being Lot 29 DP 8567. All computer freehold register HBJ2/11.
HSS0020457	Wairoa	Hawke's Bay Land District – Wairoa District
		0.0876 hectares, more or less, being Lot 30 DP 8567. All computer freehold register HBJ2/12.
HSS0020464	Wairoa	Hawke's Bay Land District – Wairoa District
		0.0670 hectares, more or less, being Lot 12 DP 8567. All computer freehold register HBJ1/1497.
HSS0020465	Wairoa	Hawke's Bay Land District – Wairoa District
		0.0678 hectares, more or less, being Lot 13 DP 8567. All computer freehold register HBJ1/1498.
HSS0020466	Wairoa	Hawke's Bay Land District – Wairoa District
		0.0832 hectares, more or less, being Lot 14 DP 8567. All computer freehold register HBJ1/1499.
HSS0020471	Wairoa	Hawke's Bay Land District – Wairoa District
		0.0892 hectares, more or less, being Lot 16 DP 8567. All computer freehold register HBJ2/1.
HSS0020472	Wairoa	Hawke's Bay Land District – Wairoa District
		0.0769 hectares, more or less, being Lot 17 DP 8567. All computer freehold register HBJ2/2.

Land Holding Agency	Housing New Zealand Corporation	
Agency ID	Property	Legal Description
HSS0020625	Wairoa	Hawke's Bay Land District – Wairoa District
		0.0896 hectares, more or less, being Lot 6 DP 8813. All computer freehold register HBE3/799.
HSS0020626	Wairoa	Hawke's Bay Land District – Wairoa District
		0.0927 hectares, more or less, being Lot 7 DP 8813. All computer freehold register HBE3/800.
HSS0020749	Wairoa	Hawke's Bay Land District – Wairoa District
	-	0.0888 hectares, more or less, being Lot 2 DP 9984. All computer freehold register HBP1/1154.
HSS0020750	Wairoa	Hawke's Bay Land District – Wairoa District
		0.1057 hectares, more or less, being Lot 7 DP 9984. All computer freehold register HBP1/1158
HSS0020751	Wairoa	Hawke's Bay Land District – Wairoa District
		0.0797 hectares, more or less, being Lot 8 DP 9984. All computer freehold register HBP1/1159.
HSS0020752	Wairoa	Hawke's Bay Land District – Wairoa District
		0.0814 hectares, more or less, being Lot 9 DP 9984. All computer freehold register HBP1/1160.
HSS0020762	Wairoa	Hawke's Bay Land District – Wairoa District
		0.0781 hectares, more or less, being Lot 4 DP 9984. All computer freehold register HBP1/1155.
HSS0020882	Wairoa	Hawke's Bay Land District – Wairoa District
		0.0667 hectares, more or less, being Lot 2 DP 10920. All computer freehold register HBK1/310.
HSS0020883	Wairoa	Hawke's Bay Land District – Wairoa District
		0.0796 hectares, more or less, being Lot 3 DP 11395. All computer freehold register HBK2/469.



Land Holding Agency	Housing New Zealand Corporation	
Agency ID	Property	Legal Description
HSS0020930	Wairoa	Hawke's Bay Land District – Wairoa District 0.0743 hectares, more or less, being Lot 5 DP 10920.
		All computer freehold register HBK1/313.
HSS0020931	Wairoa	Hawke's Bay Land District – Wairoa District
		0.0662 hectares, more or less, being Lot 4 DP 10920. All computer freehold register HBK1/312.
HSS0020933	Wairoa	Hawke's Bay Land District – Wairoa District
		0.0832 hectares, more or less, being Lot 1 DP 11395. All computer freehold register HBK2/467.
HSS0021002	Wairoa	Hawke's Bay Land District – Wairoa District
		0.0657 hectares, more or less, being Lot 19 DP 10974. All computer freehold register HBM4/139.
HSS0021003	Wairoa	Hawke's Bay Land District – Wairoa District
		0.1110 hectares, more or less, being Lot 24 DP 10974. All computer freehold register HBM4/141.
HSS0021062	Wairoa	Hawke's Bay Land District – Wairoa District
		0.0688 hectares, more or less, being Lot 4 DP 10974. All computer freehold register HBP1/873.
HSS0021110	Wairoa	Hawke's Bay Land District – Wairoa District
		0.0634 hectares, more or less, being Lot 9 DP 11723. All computer freehold register HBK2/670.
HSS0021182	Wairoa	Hawke's Bay Land District – Wairoa District
		0.0711 hectares, more or less, being Lot 12 DP 12210. All computer freehold register HBP1/882.
HSS0021250	Wairoa	Hawke's Bay Land District – Wairoa District
		0.0733 hectares, more or less, being Lot 15 DP 12210. All computer freehold register HBP1/885.

Land Holding Agency	Housing New Zealand Corporation	
Agency ID	Property	Legal Description
HSS0021366	Wairoa	Hawke's Bay Land District – Wairoa District 0.0783 hectares, more or less, being Lot 3 DP 15337.
HSS0021429	Wairoa	All computer freehold register HBH1/1022. Hawke's Bay Land District – Wairoa District
		0.0696 hectares, more or less, being Lot 9 DP 14009. All computer freehold register HBH1/705.
HSS0021430	Wairoa	Hawke's Bay Land District – Wairoa District 0.0696 hectares, more or less, being Lot 10 DP
HSS0021431	Wairoa	14009. All computer freehold register HBH1/706. Hawke's Bay Land District – Wairoa District
		0.0613 hectares, more or less, being Lot 11 DP 14009. All computer freehold register HBH1/707.
HSS0021513	Wairoa	Hawke's Bay Land District – Wairoa District 0.0613 hectares, more or less, being Lot 11 DP 15337. All computer freehold register HBH1/1030.
HSS0021514	Wairoa	Hawke's Bay Land District – Wairoa District 0.0923 hectares, more or less, being Lot 8 DP 15337. All computer freehold register HBH1/1027.
HSS0021515	Wairoa	Hawke's Bay Land District – Wairoa District 0.0593 hectares, more or less, being Lot 10 DP 15337. All computer freehold register HBH1/1029.
HSS0021546	Wairoa	Hawke's Bay Land District – Wairoa District 0.0659 hectares, more or less, being Lot 2 DP 15337. All computer freehold register HBH1/1021.
HSS0021579	Wairoa	Hawke's Bay Land District – Wairoa District 0.0674 hectares, more or less, being Lot 18 DP 15337. All computer freehold register HBH1/1037.



Land Holding Agency	Housing New Zealand Corporation	
Agency ID	Property	Legal Description
HSS0021613	Wairoa	Hawke's Bay Land District – Wairoa District
		0.0920 hectares, more or less, being Lot 2 DP 15492. All computer freehold register HBM2/244.
HSS0021620	Wairoa	Hawke's Bay Land District – Wairoa District
		0.0635 hectares, more or less, being Lot 2 DP 16324. All computer freehold register HBJ1/386.
HSS0021624	Wairoa	Hawke's Bay Land District – Wairoa District
		0.1019 hectares, more or less, being Lot 9 DP 8716. All computer freehold register HBK1/1309.
HSS0021633	Wairoa	Hawke's Bay Land District – Wairoa District
		0.0620 hectares, more or less, being Lot 15 DP 17407. All computer freehold register HBK1/1095.
HSS0021641	Wairoa	Hawke's Bay Land District – Wairoa District
		0.0883 hectares, more or less, being Lot 31 DP 17406. All computer freehold register HBK1/1080.
HSS0021659	Wairoa	Hawke's Bay Land District – Wairoa District
		0.0573 hectares, more or less, being Lot 39 DP 17406. All computer freehold register HBK1/1088.
HSS0021682	Wairoa	Hawke's Bay Land District – Wairoa District
		0.0580 hectares, more or less, being Lot 40 DP 17406. All computer freehold register HBK1/1089.
HSS0023480	Wairoa	Hawke's Bay Land District – Wairoa District
		0.0635 hectares, more or less, being Lot 3 DP 16324. All computer freehold register HBJ1/387.
HSS0026265	Wairoa	Hawke's Bay Land District – Wairoa District
		0.0645 hectares, more or less, being Lot 8 DP 17406. All computer freehold register HBK1/1072.

Land Holding Agency	Housing New Zealand Corporation	
Agency ID	Property	Legal Description
HSS0026640	Nuhaka	Hawke's Bay Land District – Wairoa District
		0.1012 hectares, more or less, being Lot 7 DP 1955. All computer freehold register HB109/286.
HSS0026641	Nuhaka	Hawke's Bay Land District – Wairoa District
		0.1392 hectares, more or less, being Lot 2 DP 1955. All computer freehold register HBK3/1223.
HSS0026642	Nuhaka	Hawke's Bay Land District – Wairoa District
		0.0809 hectares, more or less, being Lot 3 DP 1955. All computer freehold register HBK1/1067.
TUD0001039 and	Wairoa	Hawke's Bay Land District – Wairoa District
TUD0001040	i e	0.1510 hectares, more or less, being Lot 5 DP 9984. All computer freehold register HBP1/1156.
TUS0003530	Wairoa	Hawke's Bay Land District – Wairoa District
		0.0506 hectares, more or less, being Lot 1 DP 27127. All computer freehold register HBW3/534.
TUS0003531	Wairoa	Hawke's Bay Land District – Wairoa District
		0.0730 hectares, more or less, being Lot 2 DP 27127. All computer freehold register HBW3/535.
TUS0003570 and	Wairoa	Hawke's Bay Land District – Wairoa District
TUS0003571		0.1016 hectares, more or less, being Lot 9 DP 8125. All computer freehold register HBK1/493.
TUS0003574	Wairoa	Hawke's Bay Land District – Wairoa District
TUS0003575	, ÷	0.1230 hectares, more or less, being Lot 22 DP 8127. All computer freehold register HBP1/1144.
TUS0003576	Wairoa	Hawke's Bay Land District – Wairoa District
		0.0554 hectares, more or less, being Lot 1 DP 27563. All computer freehold register HBW4/343.

Land Holding Agency	Housing New Zealand Corporation		
Agency ID	Property	Legal Description	
TUS0003577	Wairoa	Hawke's Bay Land District – Wairoa District	
	-	0.0673 hectares, more or less, being Lot 2 DP 27563. All computer freehold register HBW4/344.	
TUS0003586	Wairoa	Hawke's Bay Land District – Wairoa District	
		0.0631 hectares, more or less, being Lot 1 DP 27066. All computer freehold register HBW3/401.	
TUS0003587	Wairoa	Hawke's Bay Land District – Wairoa District	
		0.0627 hectares, more or less, being Lot 2 DP 27066. All computer freehold register HBW3/402.	
TUS0003599*	Wairoa	Hawke's Bay Land District – Wairoa District	
		0.0478 hectares, more or less, being Lot 2 DP 9761. All computer freehold register HBP1/981.	
TUS0003997 and	Wairoa	Hawke's Bay Land District – Wairoa District	
TUS0003998		0.1147 hectares, more or less, being Lot 15 DP 15337. All computer freehold register HBH1/1034.	
TUS0004001 and	Wairoa	Hawke's Bay Land District – Wairoa District	
TUS0004002		0.1082 hectares, more or less, being Section 854 SO 5361. All computer freehold register HBP2/704.	
HSS0026844	Wairoa	Hawke's Bay Land District – Wairoa District	
		0.3958 hectares, more or less, being Town Section 492 Clyde and Part Town Sections 490, 491, 619 and 620 Clyde. All computer freehold register HBD4/748.	
HSS0027302 and	Wairoa	Hawke's Bay Land District – Wairoa District	
HSS0027303		0.1790 hectares, more or less, being Lots 9 and 10 DP 12092. All computer freehold register HBV1/560.	

^{*} Properties for sale on the open market as at 16 October 2015.



Land Holding Agency	Land Information New Zealand	
Agency ID	Property	Legal Description
LIPS 11356	Awamate Road, Wairoa	Hawke's Bay Land District – Wairoa District 0.7663 hectares, more or less, being Section 11 Block I Clyde Survey District. Part Gazette 1956, p 1031.
LIPS 11391	Nuhaka-Opoutama Road, Waikokopu	Hawke's Bay Land District – Wairoa District 1.46 hectares, approximately, being Part Waikokopu 3A Block. Part Gazette 1922, p 2234.
LIPS 11451, 11452, 11453, 11454, 11455, 11486, 11487, 11449 and 11450	Ormond Street, Wairoa	Hawke's Bay Land District – Wairoa District 0.7790 hectares, more or less, being Part Orangitirohia 14B. Part Gazette 1927, p 735. Subject to Survey
LIPS 11443	Kaimoana Street, Wairoa	Hawke's Bay Land District - Wairoa District 0.4250 hectares, approximately, being Part Railway. Located on Parcel ID 4242869. Subject to Survey.
LIPS 11444	Kaimoana Street, Wairoa	Hawke's Bay Land District – Wairoa District 0.2236 hectares, approximately, being Part Railway. Located on Parcel ID 4242869. Subject to Survey.
LIPS 11445	Ormond Street, Wairoa	Hawke's Bay Land District – Wairoa District 0.1752 hectares, approximately, being Part Railway. Located on Parcel ID 4242869. Subject to Survey.
LIPS 11446	Ormond Street, Wairoa	Hawke's Bay Land District – Wairoa District 0.4600 hectares, approximately, being Part Railway. Located on Parcel ID 4242869. Subject to Survey.
LIPS 11447	Ormond Street, Wairoa	Hawke's Bay Land District – Wairoa District 0.1190 hectares, approximately, being Part Railway. Located on Parcel ID 4242869. Subject to Survey.
LIPS 11448	Kaimoana Street, Wairoa	Hawke's Bay Land District – Wairoa District 1.0640 hectares, approximately, being Part Railway. Located on Parcel ID 4242869. Subject to Survey.

Land Holding Agency	Land Information New Zealand	
Agency ID	Property	Legal Description
LIPS 11482	Ormond Street, Wairoa	Hawke's Bay Land District - Wairoa District 0.3600 hectares, approximately, being Part Railway. Located on Parcel ID 4242869. Subject to Survey.
LIPS 15237	North Clyde, Wairoa	Hawke's Bay Land District – Wairoa District 0.1296 hectares, more or less, being Part Orangitirohia 20 Block. All computer freehold register HBK2/761.

Land Holding Agency	Ministry of Justice (Office of Treaty Settlements)	
Agency ID	Property	Legal Description
692	5 Scott Street, Wairoa	Hawke's Bay Land District – Wairoa District 0.1011 hectares, more or less, being Section 1 SO 9480. Part Gazette notice 614656.1.
693	7 Scott Street, Wairoa	Hawke's Bay Land District – Wairoa District 0.1013 hectares, more or less, being Section 2 SO 9480. Part Gazette notice 614656.1.
694	9 Scott Street, Wairoa	Hawke's Bay Land District – Wairoa District 0.1013 hectares, more or less, being Section 3 SO 9480. Part Gazette notice 614656.1.
695	29 & 31 Scott Street, Wairoa	Hawke's Bay Land District – Wairoa District 0.20 hectares, approximately, being Lots 27 and 28 Deeds Plan 577. All computer freehold register HBL3/889. Limited as to parcels. Subject to survey.
696	146 McLean Street, Wairoa	Hawke's Bay Land District – Wairoa District 0.1015 hectares, more or less, being Section 5 SO 9480. Part Gazette notice 614656.1.

Land Holding Agency	Ministry of Justice (Office of Treaty Settlements)
Agency ID	Property	Legal Description
783	27-35 Kitchener Road, Wairoa	Hawke's Bay Land District – Wairoa District 0.5059 hectares, more or less, being Lot 4 DP 13446. All computer freehold register HBE4/1289.
10		0.1012 hectares, more or less, being Lot 3 DP 18315. Part Transfer 698772.2.
1163	Corner of Paul	Hawke's Bay Land District – Wairoa District
	Street & Queen Street, Wairoa	0.1226 hectares, more or less, being Part Lot 1 DP 1839 and Part Lot 2 DP 9153. Part <i>Gazette</i> Notice 594604.1.
	· ea	0.0500 hectares, approximately, Part Town Section 360 Clyde. Part <i>Gazette</i> notice 594604.1. Limited as to parcels. Subject to survey.
1332	East end of Ormond	Hawke's Bay Land District – Wairoa District
	Drive, Opoutama	4.3400 hectares, more or less, being Section 35 SO 3066. All <i>Gazette</i> notice 709317.1.
1500	1105 -1117 Nuhaka Opoutama Road, Opoutama	Hawke's Bay Land District – Wairoa District
		1.6956 hectares, more or less, being Section 1 SO 351224. All computer freehold register 219158.
1522	5 Te Maara Street,	Hawke's Bay Land District – Wairoa District
	Nuhaka	0.2363 hectares, more or less, being Lot 3 DP 24030. All computer freehold register HBV1/1207.
1543	596 SH2 - ex Turiroa	Hawke's Bay Land District – Wairoa District
	School, Wairoa	2.2713 hectares, more or less, being Lot 1 Agricultural Section 3 Turiroa. All computer freehold register 208619.
1633	158 Carroll Street (SH 38), Wairoa	Hawke's Bay Land District – Wairoa District
		2.6737 hectares, more or less, being Lot 2 DP 390414. All computer freehold register 362719.
1856	Mahia East Coast	Hawke's Bay Land District – Wairoa District
	Road	524.4585 hectares, more or less, being Lots 1, 2 and 3 DP 23976. All Transfer 9249187.



Land Holding Agency	Ministry of Justice (Office of Treaty Settlements)	
Agency ID	Property	Legal Description
1892	103 Haramua Road, Wairoa	Hawke's Bay Land District – Wairoa District 42.6539 hectares, more or less, being Lot 12 DP 8981. All computer freehold register HBC1/1280.
1893	207 Awamate Road, Wairoa	Hawke's Bay Land District – Wairoa District 26.4487 hectares, more or less, being Lot 3 DP 8981. All computer freehold register HBC1/1271. 16.4201 hectares, more or less, being Lot 4 DP 8981. All computer freehold register HBC1/1272.
1894	2603 Tiniroto Road, Tiniroto	Gisborne Bay Land District – Wairoa District 2.0235 hectares, more or less, being Parts Mangapoike 2A2. All computer freehold register 265799. 0.1315 hectares, more or less, being Part Managapoike 2A2. All computer freehold register 265795.
1895	2589 Tiniroto Road, Tiniroto	Gisborne Land District – Wairoa District 0.5746 hectares, more or less, being Sections 6 and 8 Mangapoike 2A2. All computer freehold register 270182.