RANGITĀN	IE O WAIRARAPA AN NUI-Ā-RI	ID RANGITĀNE O TAMAK UA
	and	
THE TRUS	TEES OF THE RANG	ITĀNE TŪ MAI RĀ TRUST
	and	
	THE CRO	WN
DE	ED OF SETTLEME	NT SCHEDULE:
	ATTACHM	ENTS

## **TABLE OF CONTENTS**

1	AREA OF INTEREST	1
2	DEED PLANS	2
3	WAIRARAPA MOANA RESERVES AND MARGINAL STRIPS TO BE CONTROLLED AND MANAGED BY THE WAIRARAPA MOANA STATUTORY BOARD	
4	WAIRARAPA MOANA AND RUAMAHANGA RIVER CATCHMENT	32
5	NGAUMU FOREST LICENSED LAND	33
6	RFR LAND	34
7	DRAFT SETTLEMENT BILL	39

## 1 AREA OF INTEREST



## 2 DEED PLANS

Akitio River and its tributaries

Coastal Marine Area

Manawatū River and its tributaries within the Area of Interest

Ruamahanga River and its tributaries

Wainui River and its tributaries

Lowes Bush Scenic Reserve

Oumakura Scenic Reserve

Pukeahurangi / Jumbo

Pukeamoamo / Mitre

Rewa Bush Conservation Area

Castlepoint Scenic Reserve

Haukōpuapua Scenic Reserve

Pukaha / Mount Bruce Scenic Reserve & Pukaha / Mount Bruce National Wildlife Centre Reserve

Hāmua property

Kumeti Road property

Rongokaha property

Te Taumata property

Wi Waka property

Wi Waka property Survey Areas

Māharahara Peak property

Mākirikiri property

Matanginui Peak property

Te Punanga property

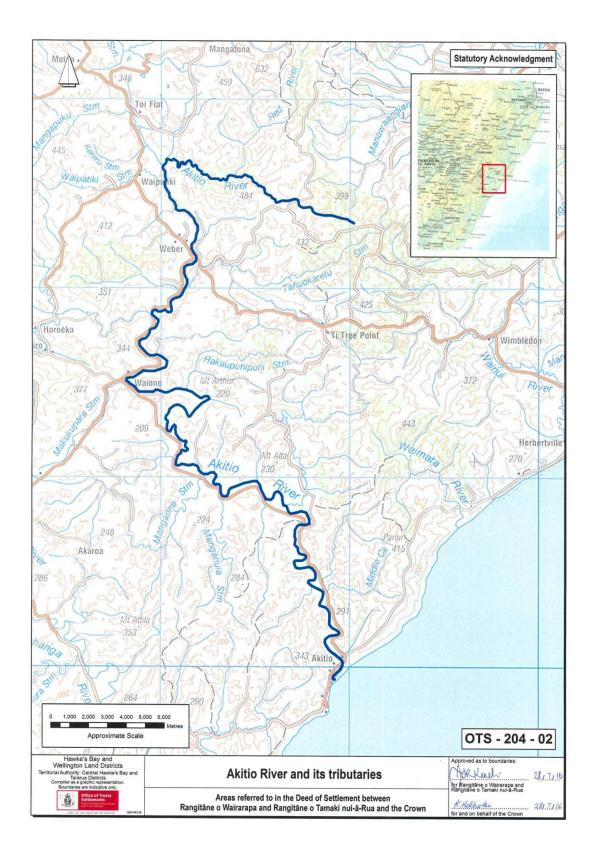
Mākirikiri Gravel Reserve property

Mataikona property

Pukaha / Mount Bruce Scenic Reserve & Pukaha / Mount Bruce National Wildlife Centre Reserve

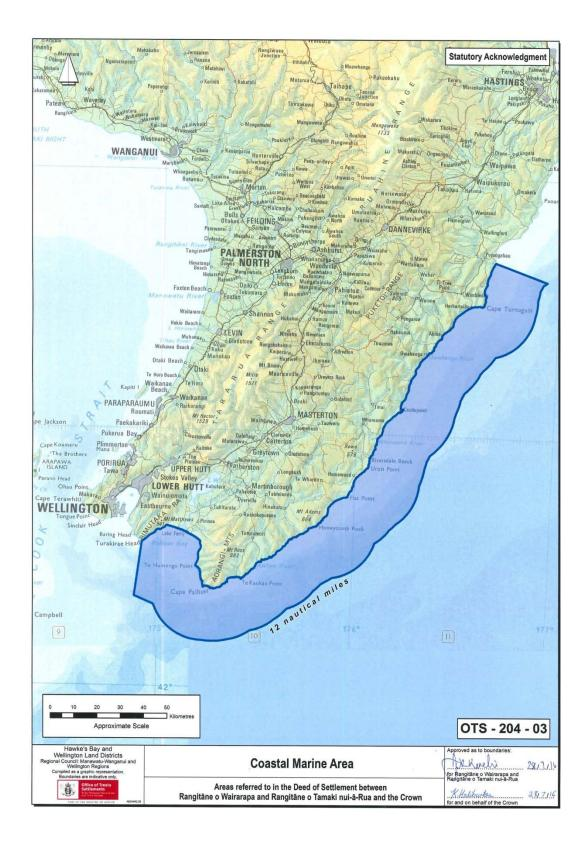
Bed of Lake Wairarapa property

## Akitio River and its tributaries

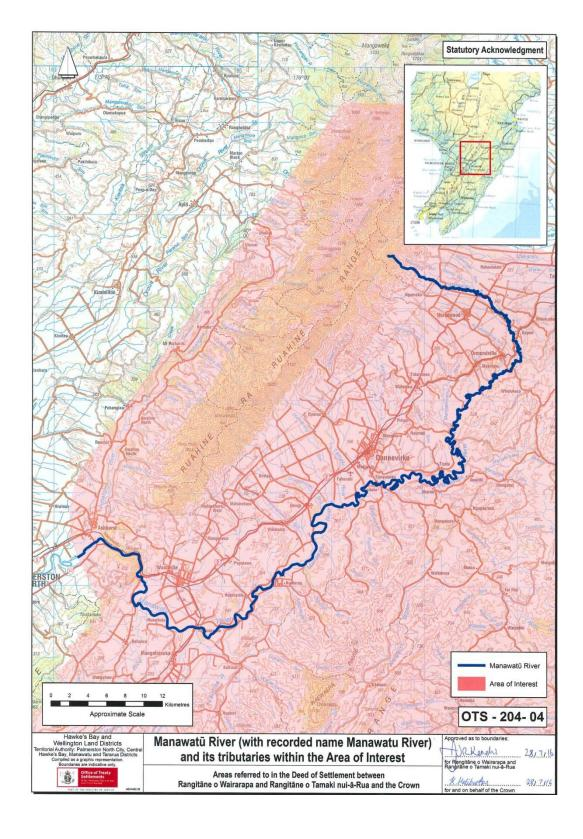


#### 2: Deed plans

#### **Coastal Marine Area**



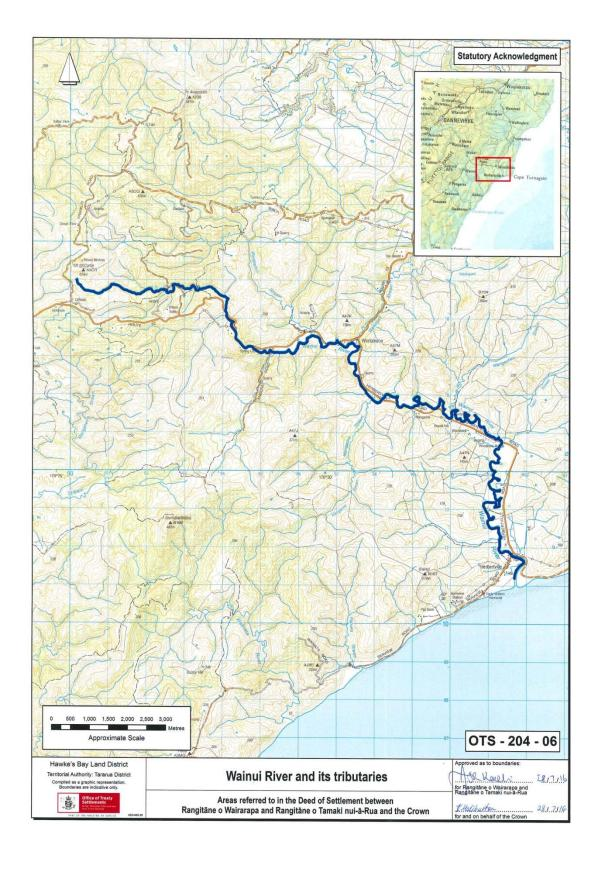
## Manawatū River and its tributaries within the Area of Interest



## Ruamahanga River and its tributaries

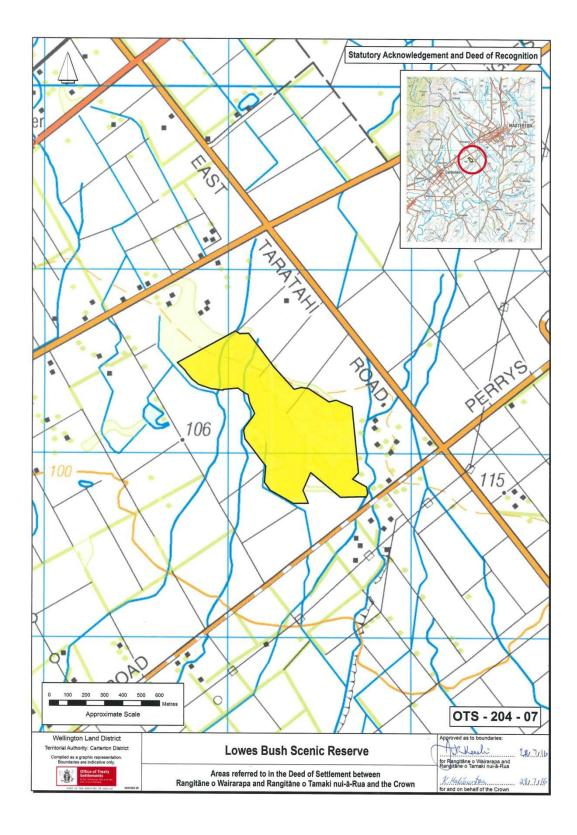


## Wainui River and its tributaries

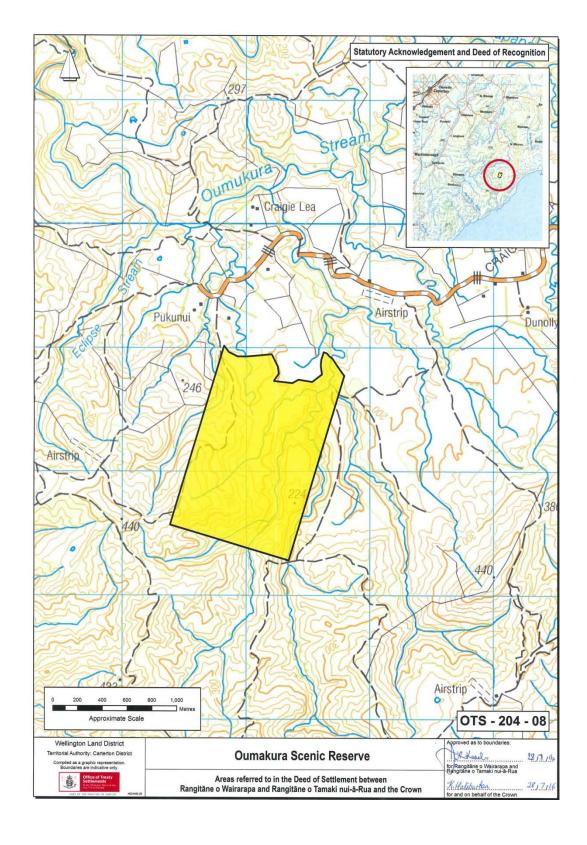


## 2: Deed plans

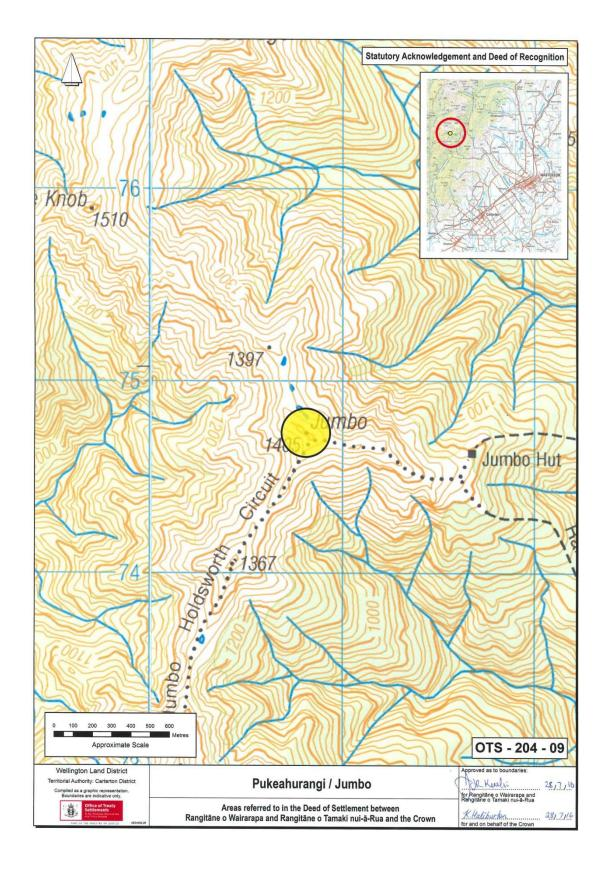
## **Lowes Bush Scenic Reserve**



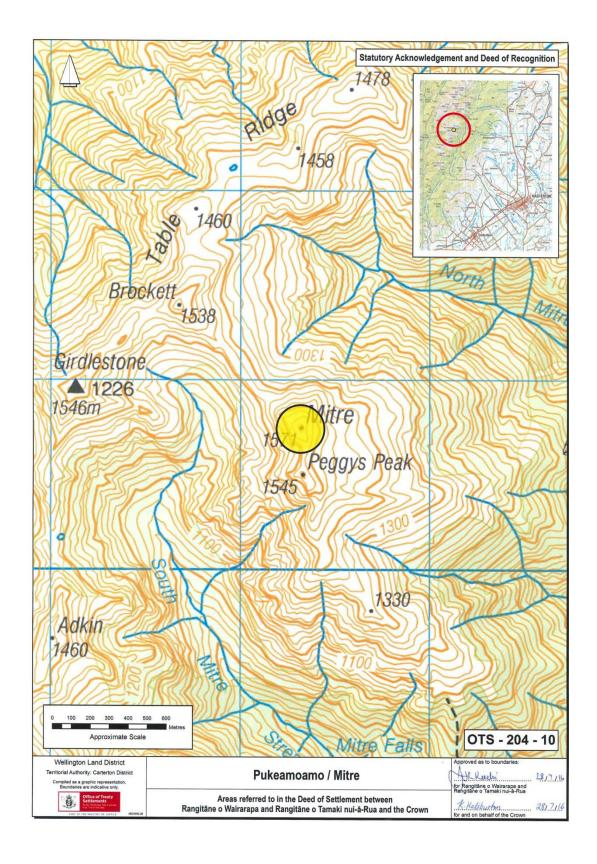
## **Oumakura Scenic Reserve**



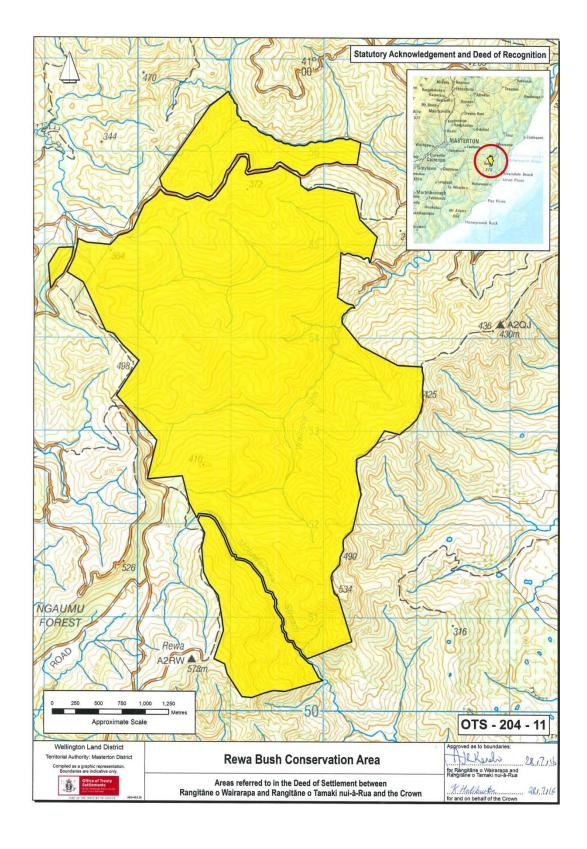
## Pukeahurangi / Jumbo



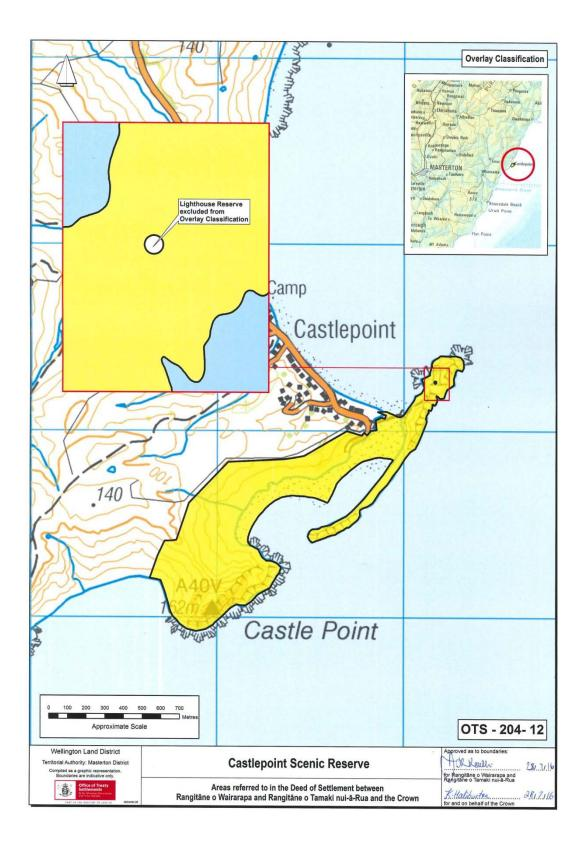
#### Pukeamoamo / Mitre



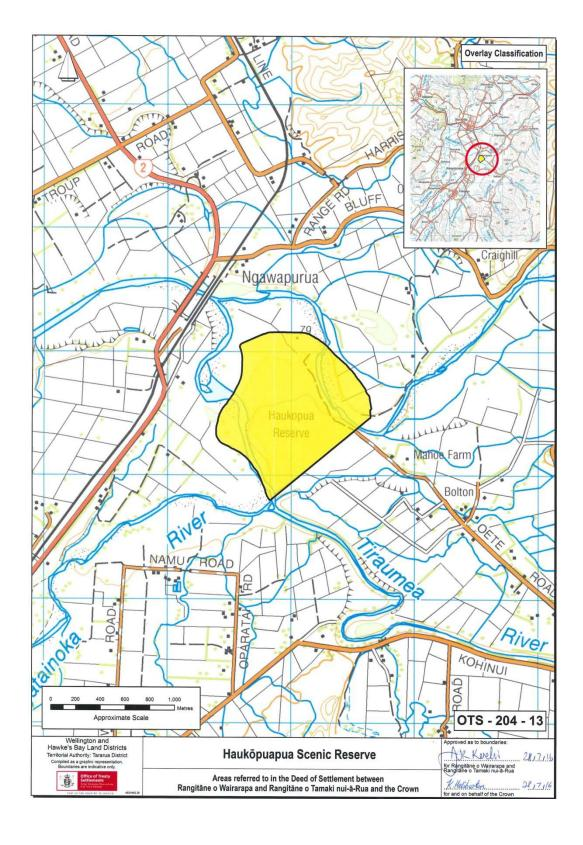
## **Rewa Bush Conservation Area**



## **Castlepoint Scenic Reserve**

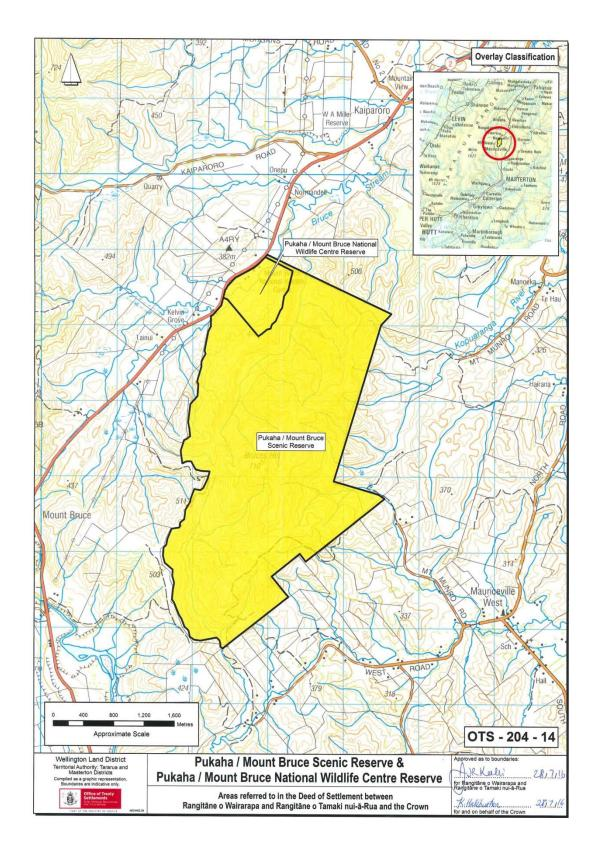


## Haukōpuapua Scenic Reserve



#### 2: Deed plans

# Pukaha / Mount Bruce Scenic Reserve & Pukaha / Mount Bruce National Wildlife Centre Reserve



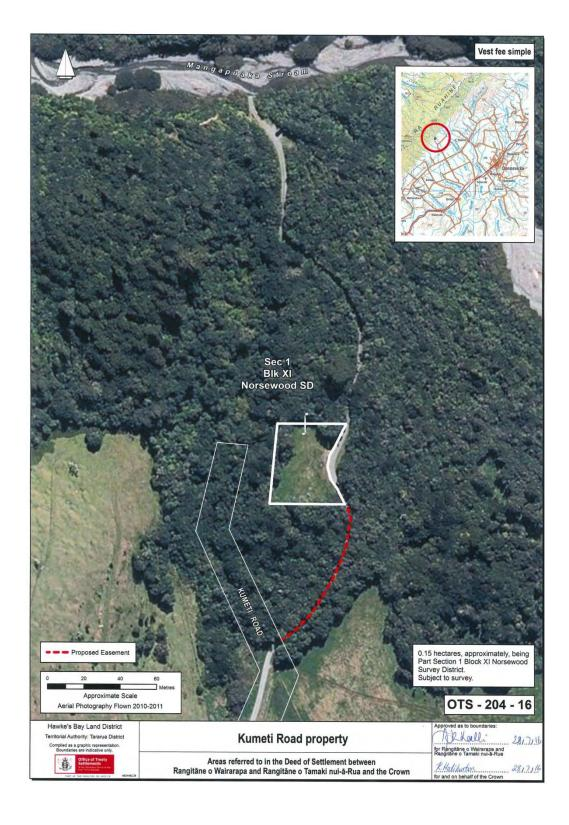
## 2: Deed plans

## Hāmua property

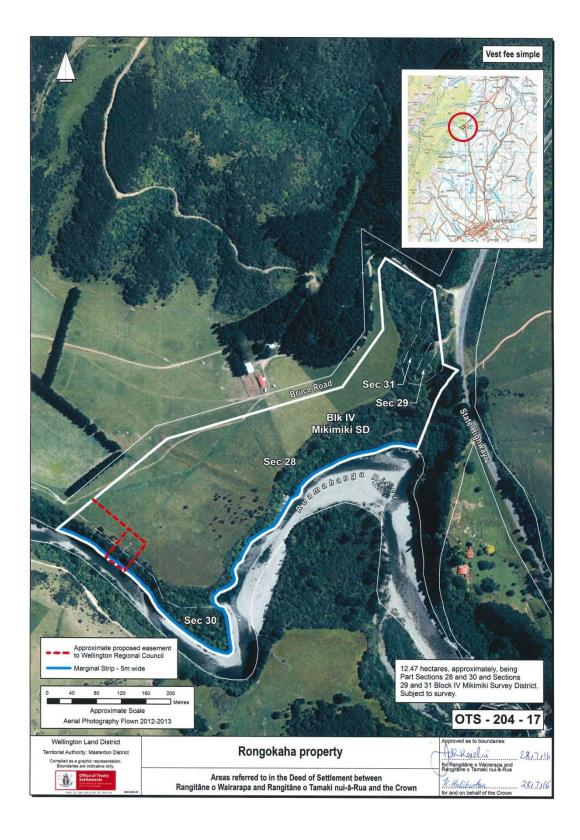


## 2: Deed plans

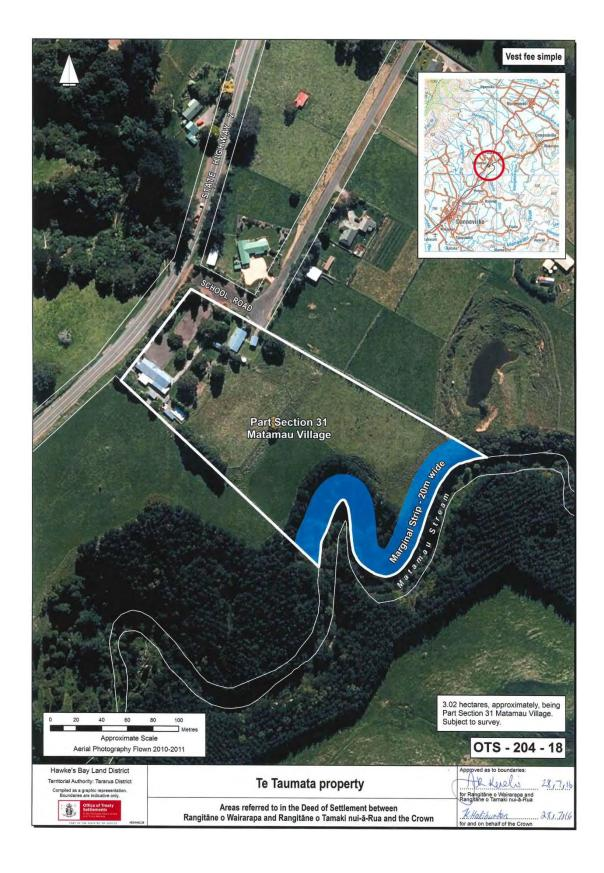
## **Kumeti Road property**



## Rongokaha property

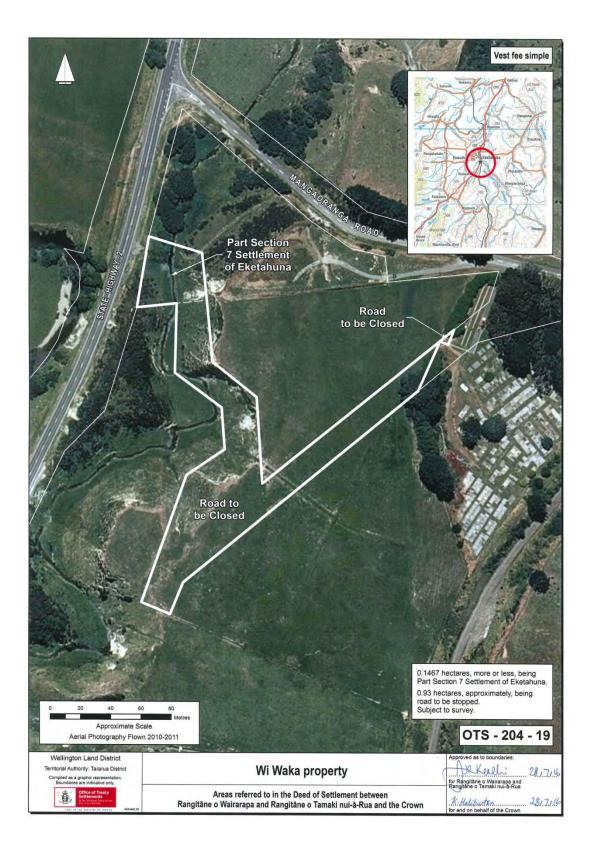


## Te Taumata property



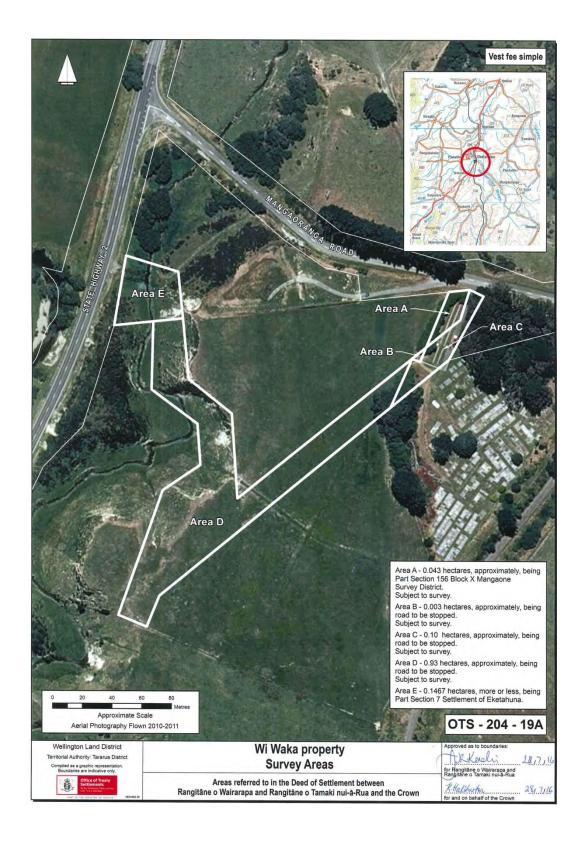
## 2: Deed plans

## Wi Waka property



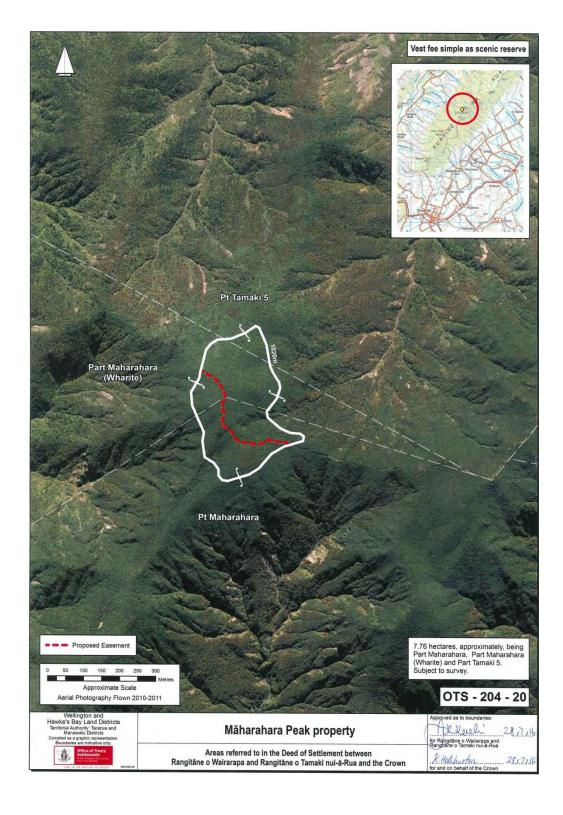
#### 2: Deed plans

## Wi Waka property Survey Areas

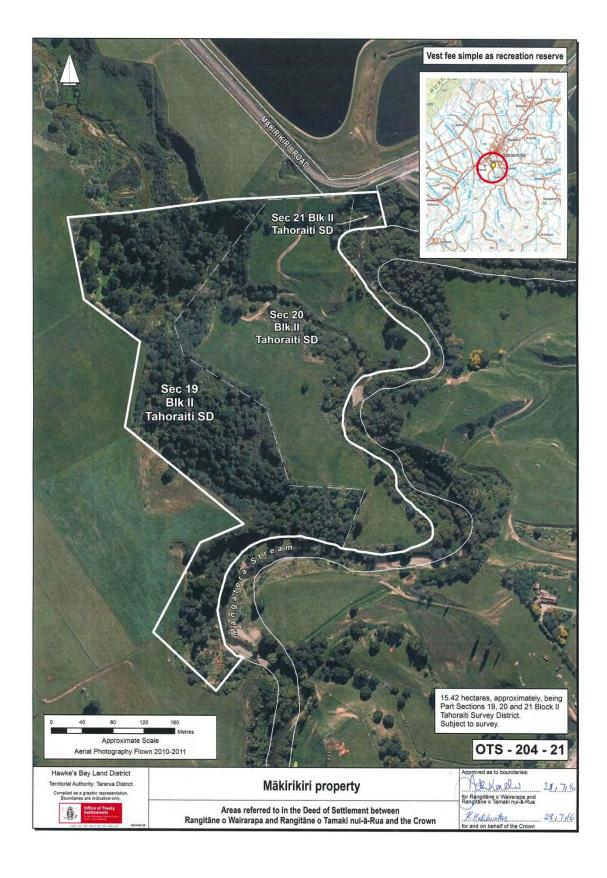


## 2: Deed plans

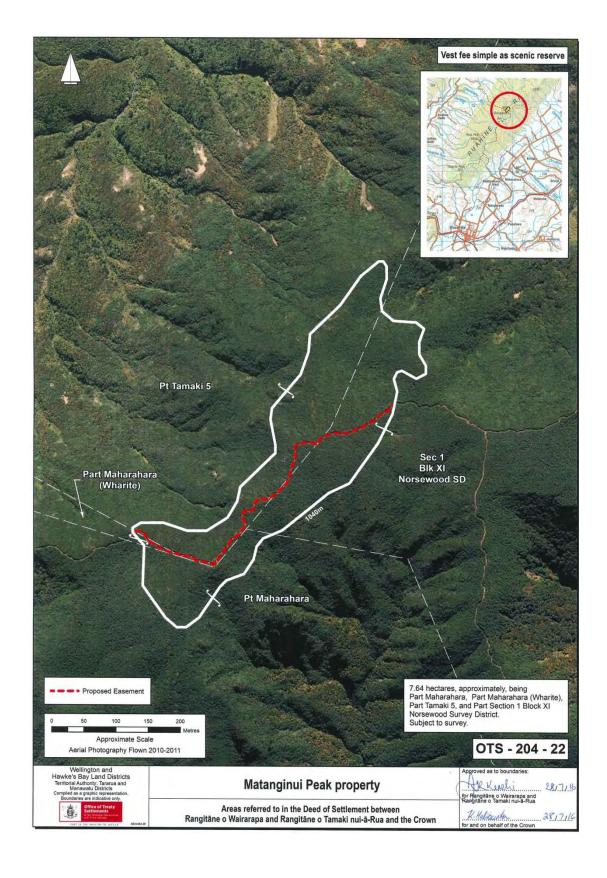
## Māharahara Peak property



## Mākirikiri property



## Matanginui Peak property



## Te Punanga property

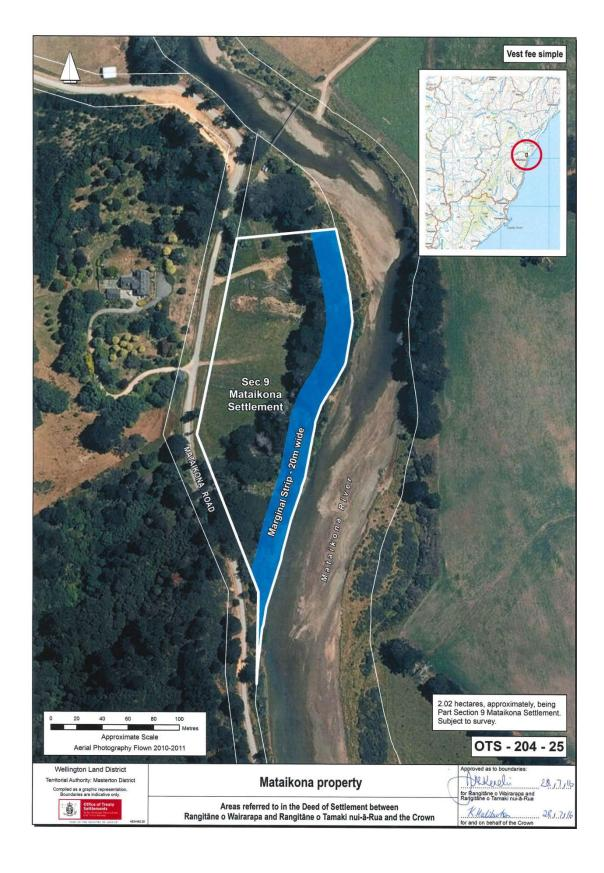


## 2: Deed plans

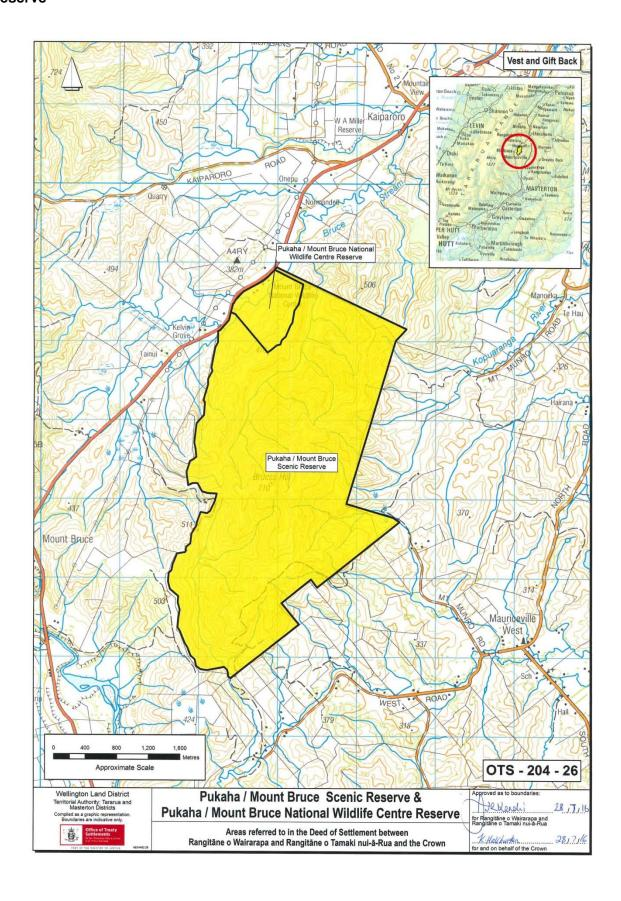
## Mākirikiri Gravel Reserve property



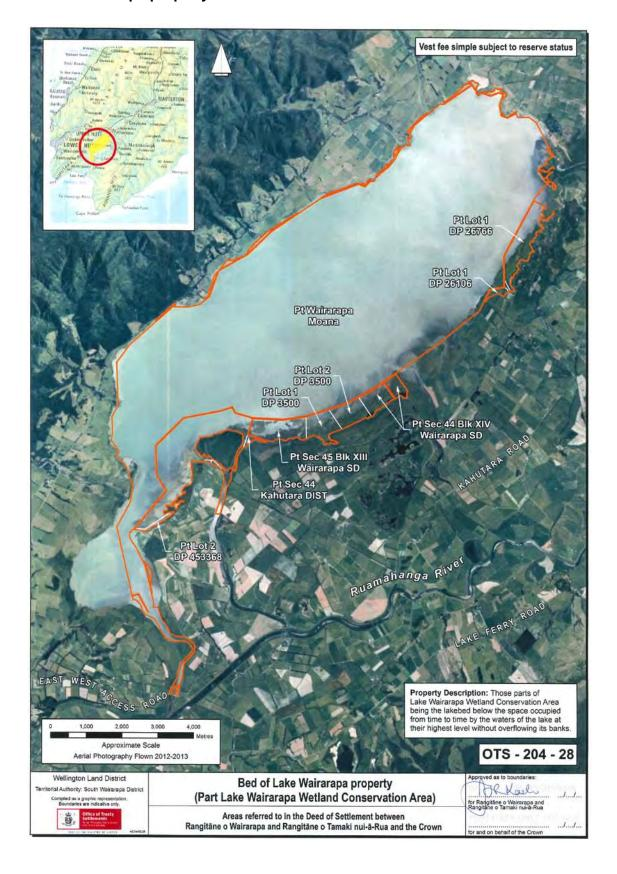
## Mataikona property



# Pukaha / Mount Bruce Scenic Reserve & Pukaha / Mount Bruce National Wildlife Centre Reserve



## **Bed of Lake Wairarapa property**

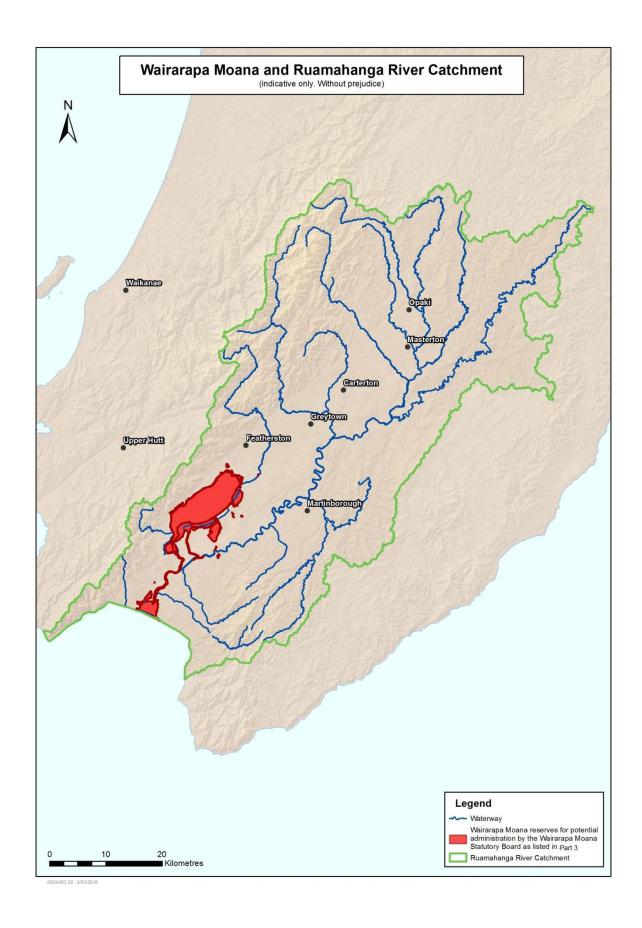


# 3 WAIRARAPA MOANA RESERVES AND MARGINAL STRIPS TO BE CONTROLLED AND MANAGED BY THE WAIRARAPA MOANA STATUTORY BOARD

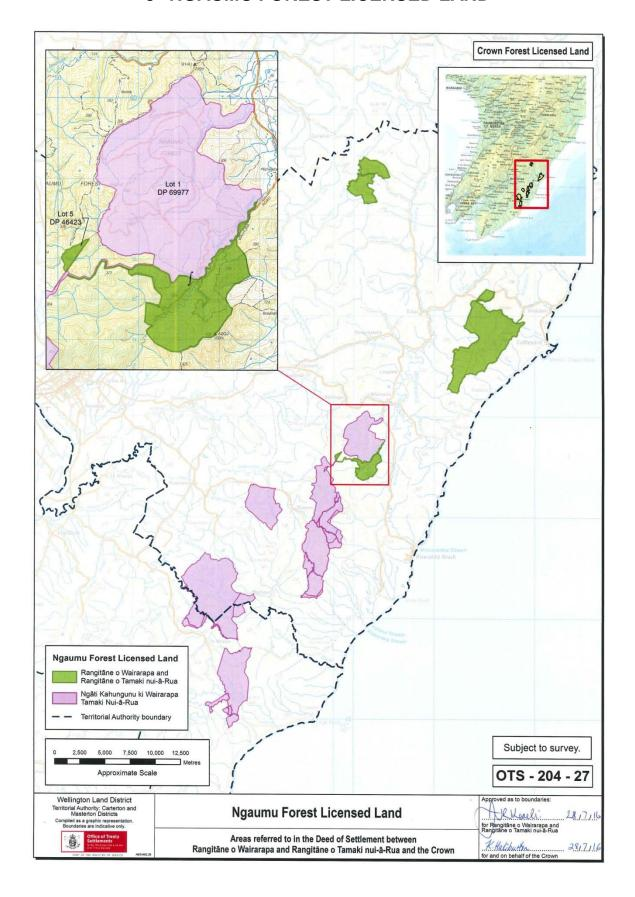
# 3: WAIRARAPA MOANA RESERVES AND MARGINAL STRIPS TO BE CONTROLLED AND MANAGED BY THE WAIRARAPA MOANA STATUTORY BOARD

Conservation Unit Name	Status
Lake Wairarapa Wetland Conservation Area	Stewardship
Owhanga Landing Reserve	Local Purpose Reserve – Landing Site
Matthews and Boggy Pond Wildlife Reserve	Government Purpose – Wildlife
	Management
Ruamahanga Cutoff Wildlife Reserve	Government Purpose – Wildlife
	Management
Wairarapa Lake Shore Scenic Reserve	Scenic Reserve
Allsops Bay Wildlife Reserve	Government Purpose – Wildlife
	Management
Kahutara Scenic Reserve	Scenic Reserve
Parera Conservation Area	Stewardship
Oporua Scenic Reserve	Scenic Reserve
EC Holmes Memorial Scenic Reserve	Scenic Reserve
Tuhitarata Bush Scenic Reserve	Scenic Reserve
Turner Wildlife Reserve	Government Purpose – Wildlife
	Management
Turners Lagoon Wildlife Reserve	Government Purpose – Wildlife
	Management
Unnamed Nature Reserve - Featherston	Vesting on deposit for nature reserve
	(Crown) - DP 424891 - unclassified
Diversion Conservation Area	Stewardship Area
Battery Hill Conservation Area	Stewardship Area
Ruamahanga Diversion No.1 Marginal Strip	Marginal Strip
Ruamahanga River No.3 Marginal Strip	Marginal Strip
Ruamahanga River No.5 Marginal Strip	Marginal Strip
Roto Marginal Strip	Marginal Strip
Ruamahanga Cutoff Marginal Strip	Marginal Strip
Lower Ruamahanga River Marginal Strip	Marginal Strip
Lake Wairarapa Outlet Marginal Strip	Marginal Strip
Oporua Backwater Marginal Strip	Marginal Strip

## 4 WAIRARAPA MOANA AND RUAMAHANGA RIVER CATCHMENT



## **5 NGAUMU FOREST LICENSED LAND**



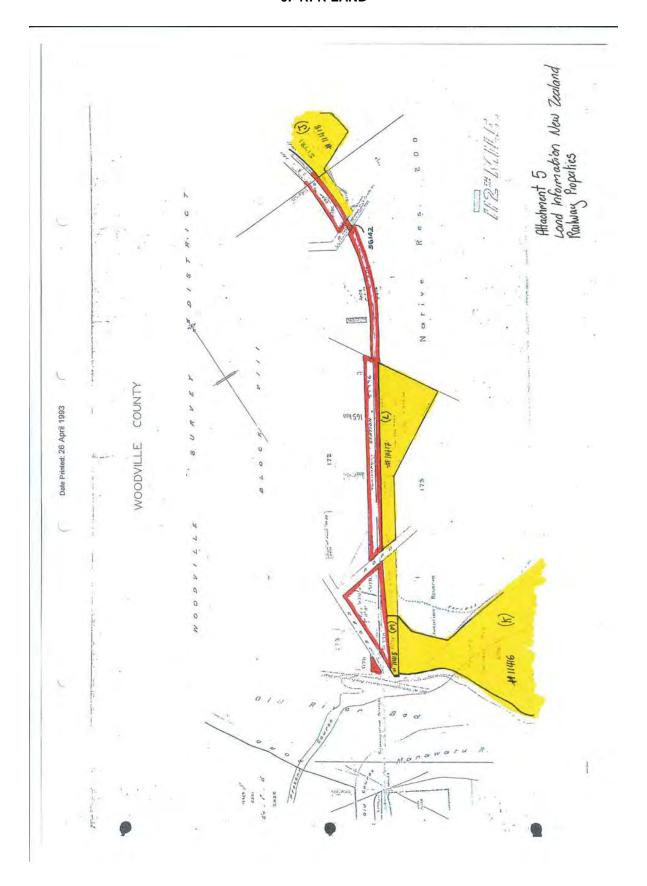
## 6 RFR LAND

Property	Description	Land holding agency
11385-Oporae Trig	Hawke's Bay Land District – Tararua District	Land Information New Zealand
	6.48 hectares, approximately, being Section 15 Block I Weber Survey District. Part <i>Gazette</i> 1938, p 2206.	
2708472/11416 2708473/11417 2708471/11415 Corner of State Highway 2 and Bluff Road, Ngaawapurua	Hawke's Bay Land District – Tararua District  12.7476 hectares, more or less, being Part Rural Sections 173 and 174 Woodville. All Gazette 1906, p 2224. (Shown on attachment 5 as 11416 (K)).  4.11 hectares, approximately, being Railway Land adjacent to Rural Section 217 Woodville and Section 14 Block VIII Woodville Survey District. (Shown on attachment 5 as 11417 (L) and 11415 (M)).	Land Information New Zealand
2716129/19229 Part Dry Riverbed of the Manawatū River at Bluff Road, Woodville	Hawke's Bay Land District – Tararua District  18.00 hectares, approximately, being part dry Riverbed adjacent to Section 19 Block VIII Woodville Survey District.	Land Information New Zealand
Dannevirke High School (Part - Crown-owned parcels only) Grant Street, Dannevirke	Hawke's Bay Land District – Tararua District  0.5658 hectares, more or less, being Part Suburban Section 76 Dannevirke. All Proclamation 1811.  0.1952 hectares, more or less, being Part Suburban Section 76 Dannevirke. All Proclamation 2081.  0.7853 hectares, more or less, being Lot 4 DP 11466 All Gazette notice 220361.  2.3048 hectares, more or less, being Lot 2 DP 3842 and Part Lot 11 DP 3394. All Proclamation 2028.  2.6784 hectares, more or less, being Lots 1 and 2 DP 1829. All Proclamation 129705.	Ministry of Education
Wairarapa College 83 Pownall Street, Masterton	Wellington Land District – Masterton District  18.3732 hectares, more or less, being Lots 14, 15, 16, 17, 22, and Part Lots 1 and 23 DP 4360, Lots 1 and 2 DP 4752, Lot 33 and Part Lot 31 Deeds Plan 213 and Part Lot 9 DP 2145. All computer freehold register WN465/247.	Ministry of Education

Te Kura Kaupapa Māori o Tamaki Nui-	Hawke's Bay Land District – Tararua District	Ministry of Education
ā-Rua, Makirikiri Road, Dannevirke	1.1025 hectares, more or less, being Lot 1 DP 23991. All computer freehold register HBV1/1118.	
	1.1579 hectares, more or less, being Section 1 SO 334288. All computer interest register 251990.	
Tararua College,	Wellington Land District – Tararua District	Ministry of Education
Churchill Street, Pahiatua	7.0012 hectares, more or less, being Lot 2 DP 445084. All computer freehold register 559090.	
	0.4039 hectares, more or less, being Lot 2 DP 88711. All computer freehold register WN56B/475.	
	0.4046 hectares, more or less, being Lots 25 and 26 DP 292. Balance <i>Gazette</i> notice 674672.	
	0.2825 hectares, more or less, being Part Lots 27, 28 and 29 DP 292. All <i>Gazette</i> notice 779765.	
Pahiatua School,	Wellington Land District – Tararua District	Ministry of Education
21 Albert Street, Pahiatua	1.3050 hectares, more or less, being Lots 2 and 3 DP 11894, Part Lot 1 DP 281, Part Lot 220 DP 377, Lots 132 and 133 DP 305 and Part Lots 125, 126, 127, 128 and 129 DP 305. Balance Proclamation 3938.	
	0.1537 hectares, more or less, being Parts Lot 128 and Part Lot 129 DP 305. All Proclamation 4932.	
	0.1001 hectares, more or less, being Part Lots 125 and 126 DP 305. All Proclamation 4985.	
	0.0701 hectares, more or less, being Part Lots 127 and 128 DP 305. All Proclamation 4982.	
	0.0997 hectares, more or less, being Part Lots 126 and 127 DP 305. Balance computer freehold register WN284/296.	
	0.1225 hectares, more or less, being Part Lots 4 and 5 DP 11894. Balance <i>Gazette</i> notice 157621.1.	
	0.4925 hectares, more or less, being Part Lot 125A DP 305 and Part Lot 1 DP 11538. Balance <i>Gazette</i> notice 327969.1.	
Woodville School,	Hawke's Bay Land District – Tararua District	Ministry of Education
Ross Street, Woodville	0.8093 hectares, more or less, being Part Suburban Section 14 Woodville. Part <i>Gazette</i> 1877, p 1136.	
	1.0099 hectares, more or less, being Part Suburban Section 14 Woodville and Lots 1 and 2 DP 4326. Part	

	Gazette 1916, p 3059.	
	·	
	0.1080 hectares, more or less, being Lot 3 DP 4326. All computer freehold register HB82/79.	
	0.2023 hectares, more or less, being Lot 4 DP 4326. All <i>Gazette</i> 1924, p 745.	
	1.3751 hectares, more or less, being Lots 5, 6, 7 and 8 DP 4326. All <i>Gazette</i> 1924, p 454.	
Papatawa School,	Hawke's Bay Land District – Tararua District	Ministry of Education
262 Valley Road, Woodville	1.2141 hectares, more or less, being Lot 1 DP 4555. All computer freehold register HBC2/94.	
	0.6412 hectares, more or less, being Lot 1 DP 369254. All computer freehold register 281473.	
Mangatainoka	Wellington Land District – Tararua District	Ministry of Education
School, 2 Makuri Street, Mangatainoka	4.5628 hectares, more or less, being Sections 36 and 54 Block IV Mangahao Survey District. All computer freehold register WN29A/54.	
Hillcrest School,	Wellington Land District – Tararua District	Ministry of Education
42 Princess Street, Pahiatua	2.3345 hectares, more or less, being Section 77 Block VIII Mangahao Survey District. All computer freehold register WND1/1192.	
Ballance School,	Wellington Land District – Tararua District	Ministry of Education
15 Post Office Road, Ballance	0.8094 hectares, more or less, being Sections 101 and 103 Town of Ballance. Part <i>Gazette</i> 1891, p 771.	
Pahiatua Station and	Wellington Land District – Tararua District	Police
Houses (NZ Police) Main Street, Pahiatua	0.0651 hectares, more or less, being Lot 1 DP 489025. All computer freehold register 702619.	
	0.0803 hectares, more or less, being Lot 2 DP 489025. All computer freehold register 702620.	
	0.0965 hectares, more or less, being Lot 3 DP 489025. All computer freehold register 702621.	
Woodville Station	Hawke's Bay Land District – Tararua District	Police
and House, Vogel Street, Woodville	0.2818 hectares, more or less, being Suburban Section 52 Woodville. Part <i>Gazette</i> notice 316256.1.	

Pahiatua House, Titoki Street, Pahiatua	Wellington Land District – Tararua District  0.0628 hectares, more or less, being Lot 6 DP 49142. All computer freehold register WN21D/166.	Police
Pahiatua House, Huxley Street, Pahiatua	Wellington Land District – Tararua District  0.0660 hectares, more or less, being Lot 3 DP 45035.  All computer freehold register WN16B/1143.	Police
Woodville House, Vogel Street, Woodville	Hawke's Bay Land District – Tararua District  0.1011 hectares, more or less, being Lot 2 DP 352. All computer freehold register HBE4/708.	Police
Eketahuna Station & House, Bengston Street, Eketahuna	Wellington Land District – Tararua District  0.1012 hectares, more or less, being Lot 7 DP 92. All computer freehold register WN41/187.	Police



## 7 DRAFT SETTLEMENT BILL