NGĀTI TŪWHARETOA

and

TE KOTAHITANGA O NGĀTI TŪWHARETOA

and

THE CROWN

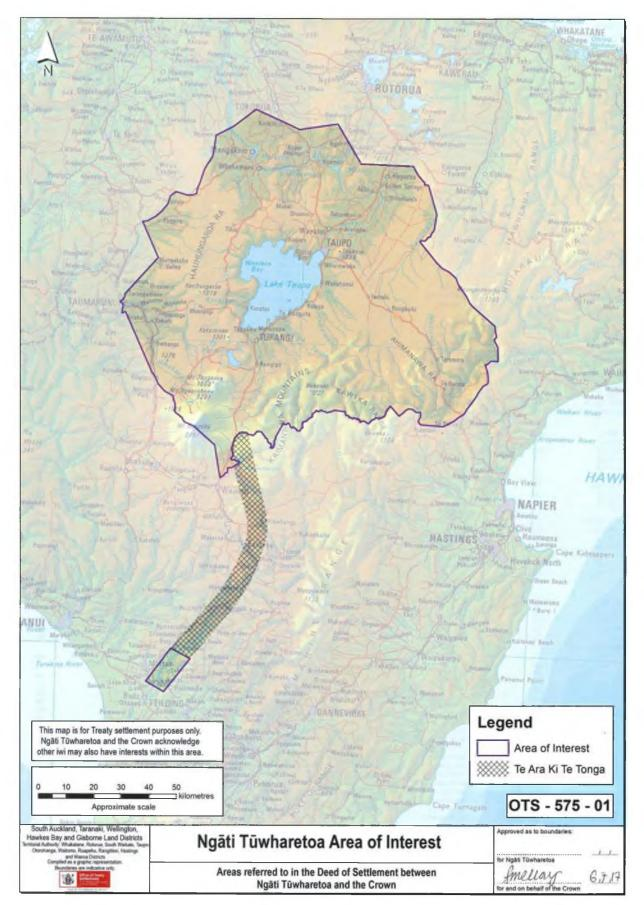
DEED OF SETTLEMENT: ATTACHMENTS

TABLE OF CONTENTS

1.	AREA OF INTEREST		2
2.	DEED PLANS		4
3.	RFR AREA		62
4.		D TO REMAIN AS COLLECTIVE RFR ATE OF THIS DEED	64
5.	DRAFT SETTLEMENT BILL		71

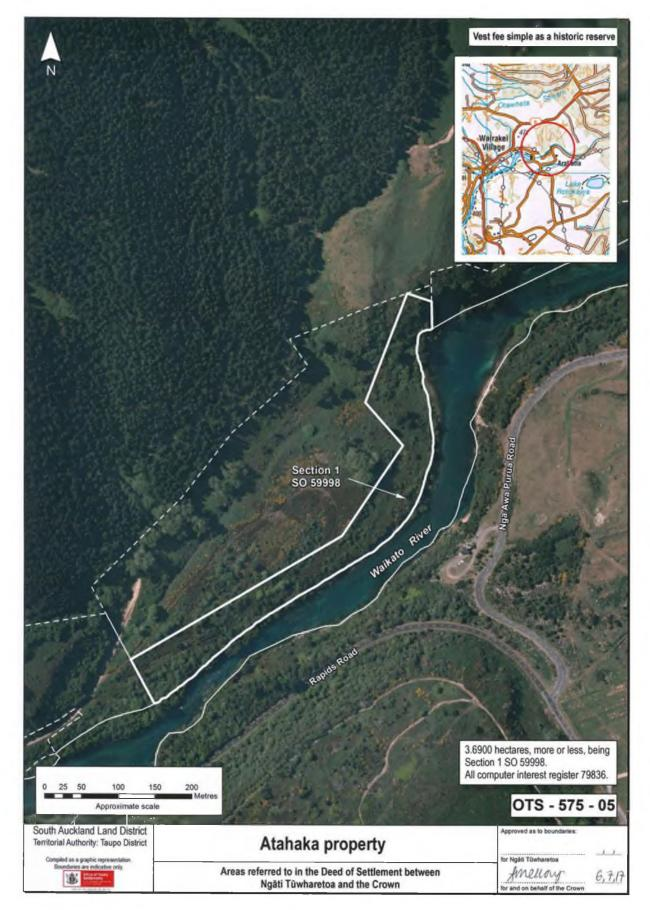
1. AREA OF INTEREST

1: AREA OF INTEREST







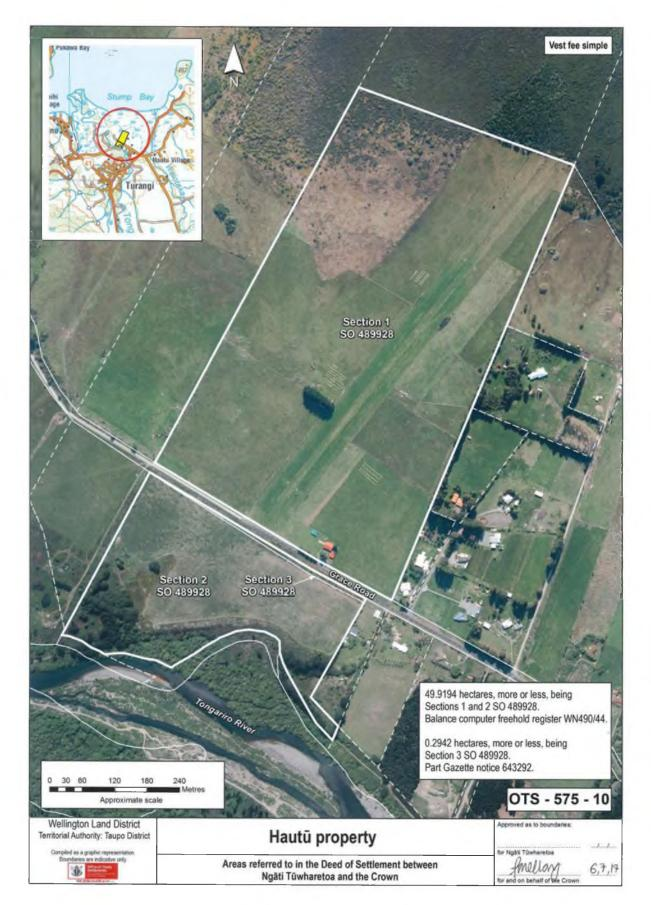


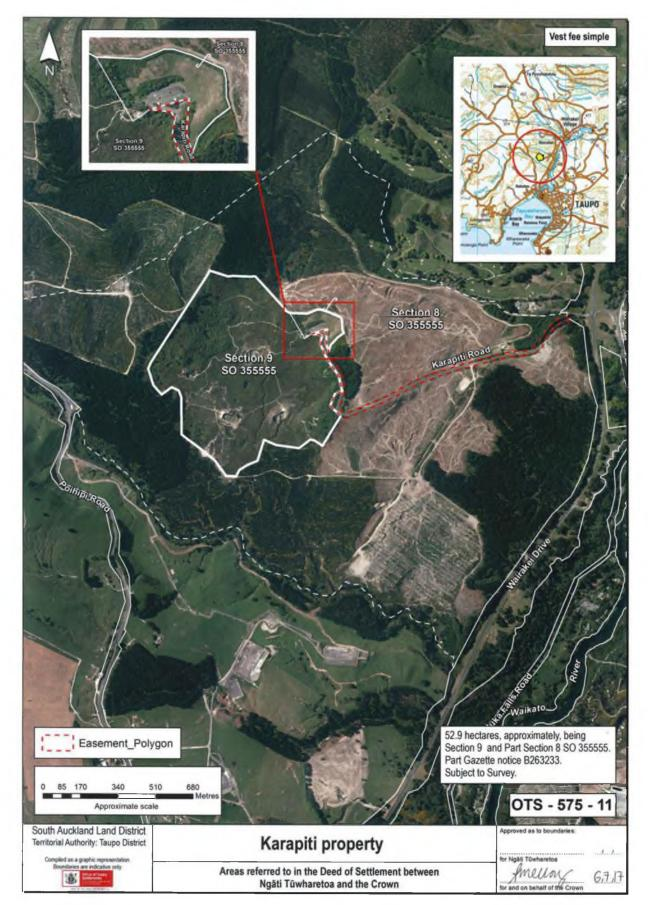


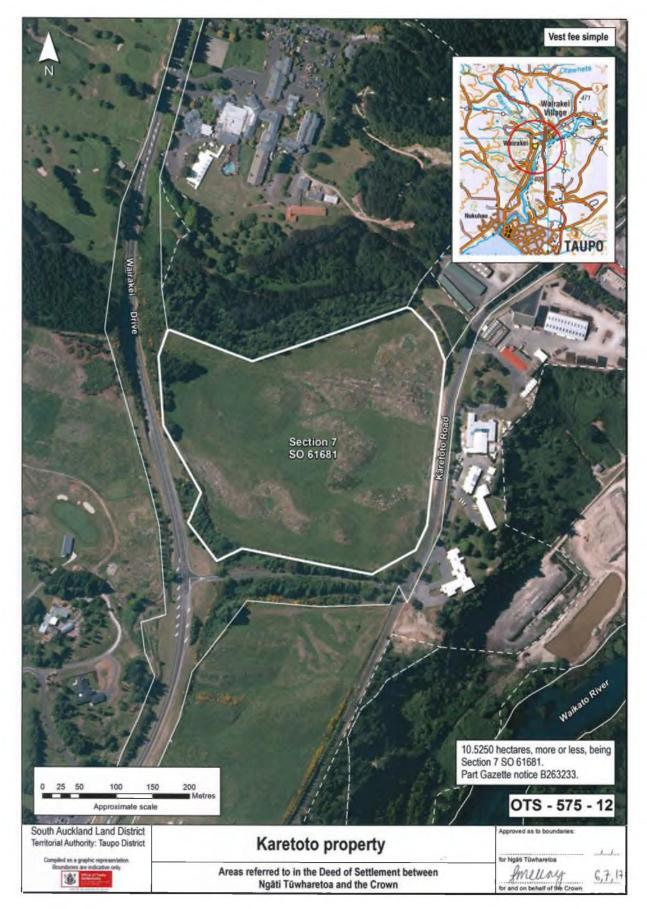




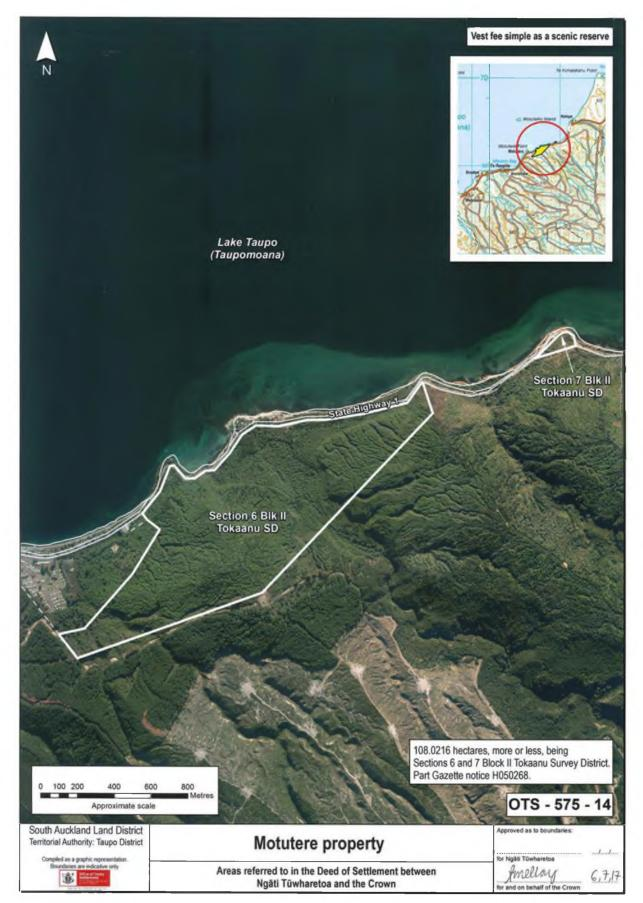






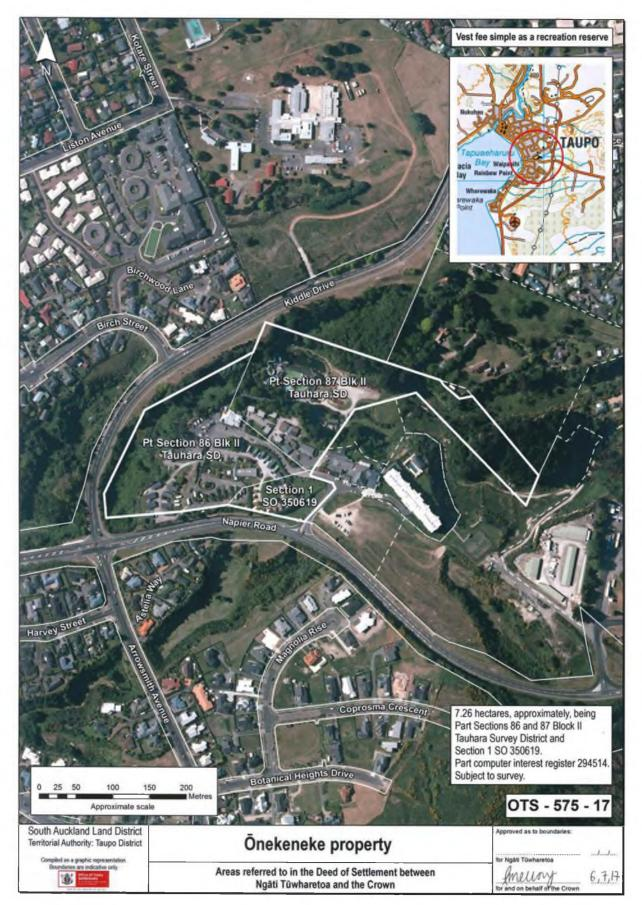








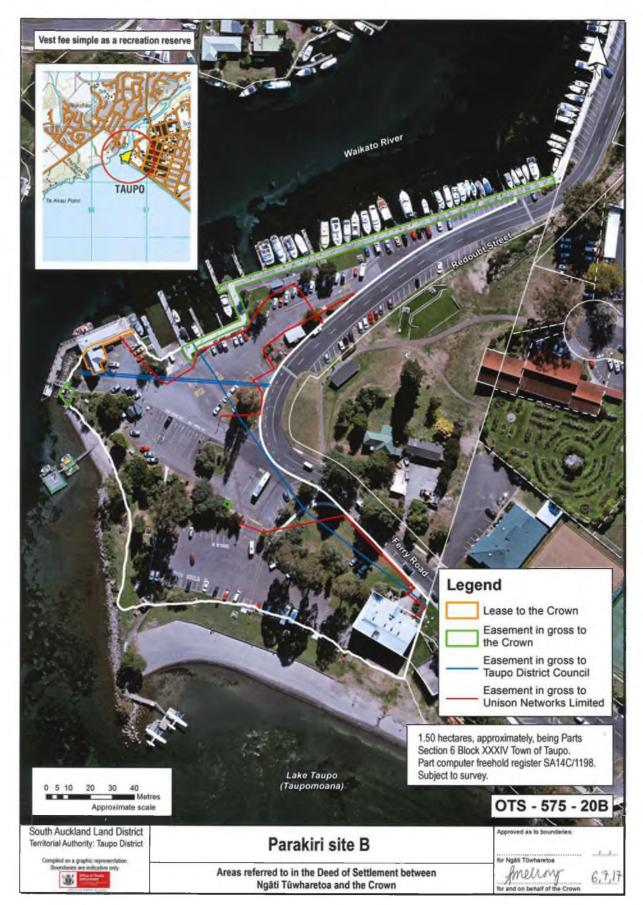











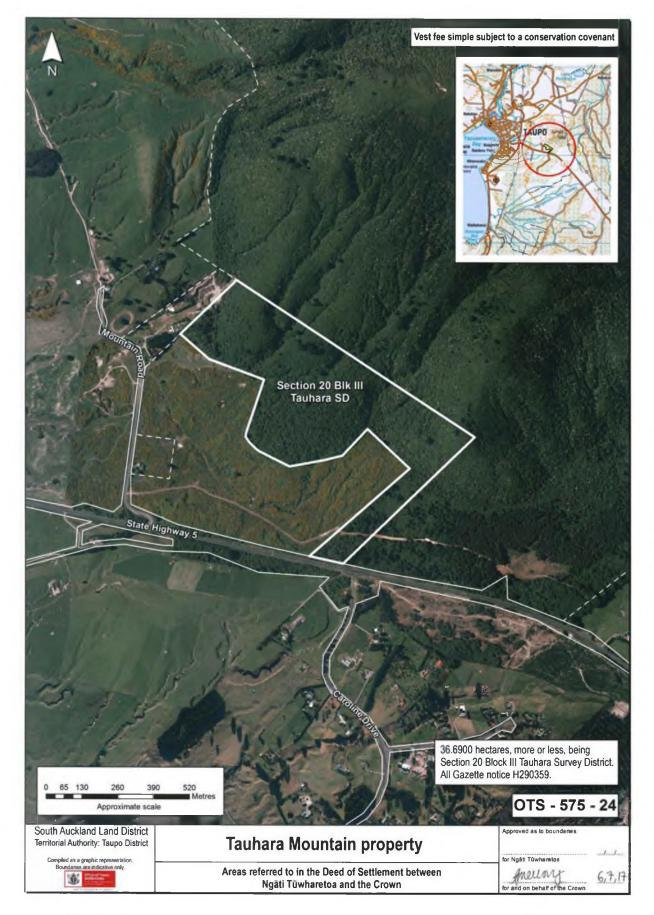


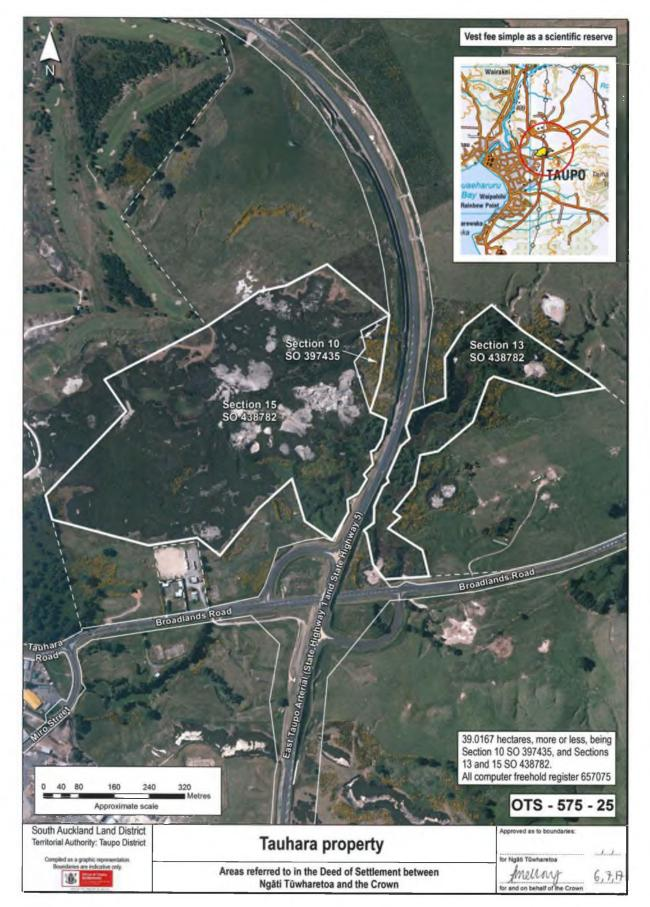





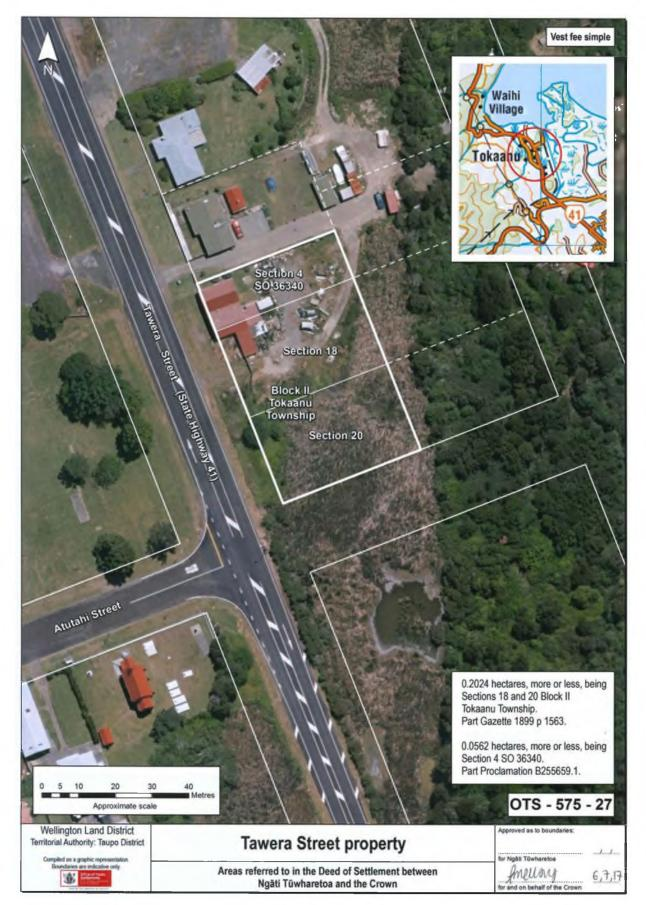




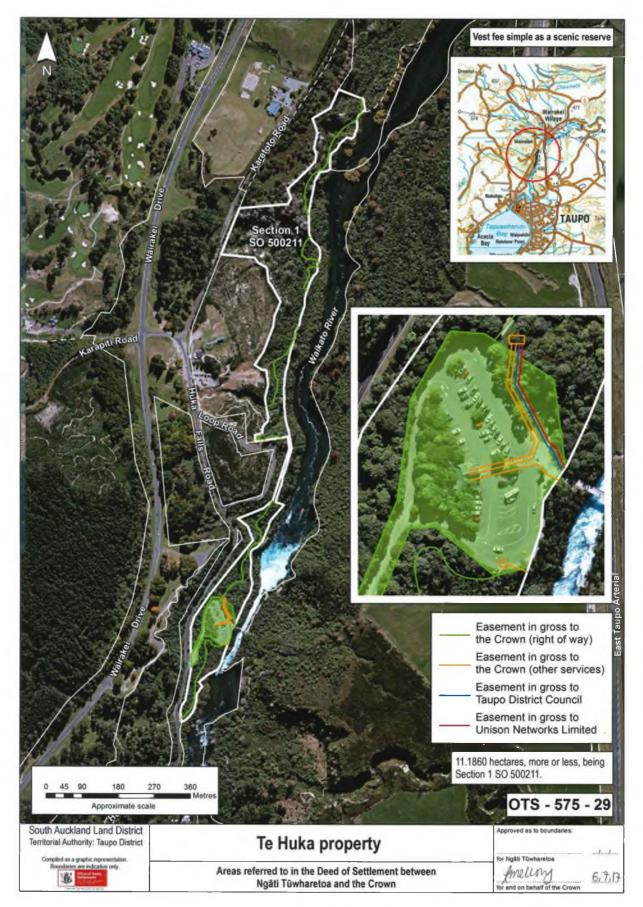


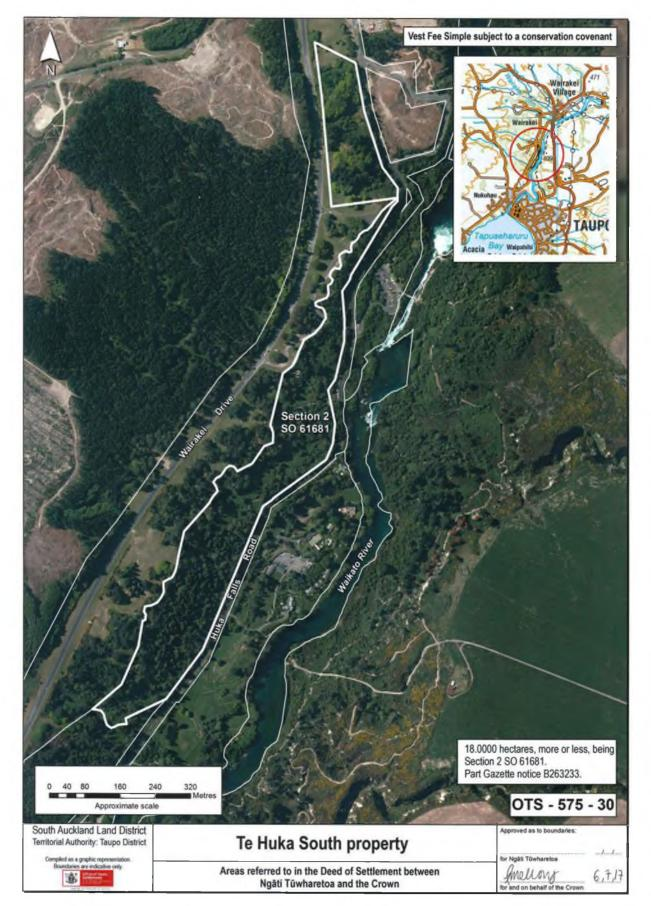


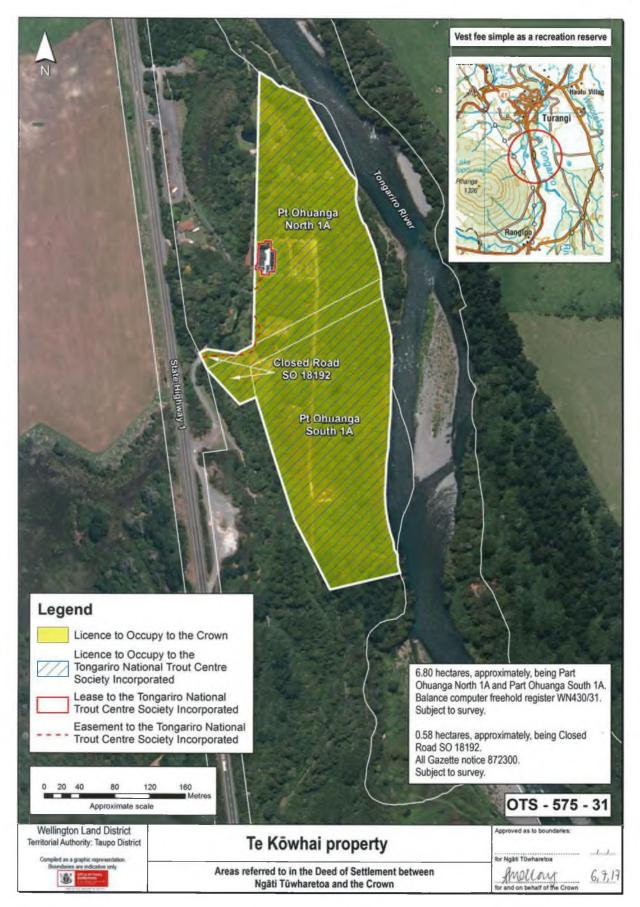






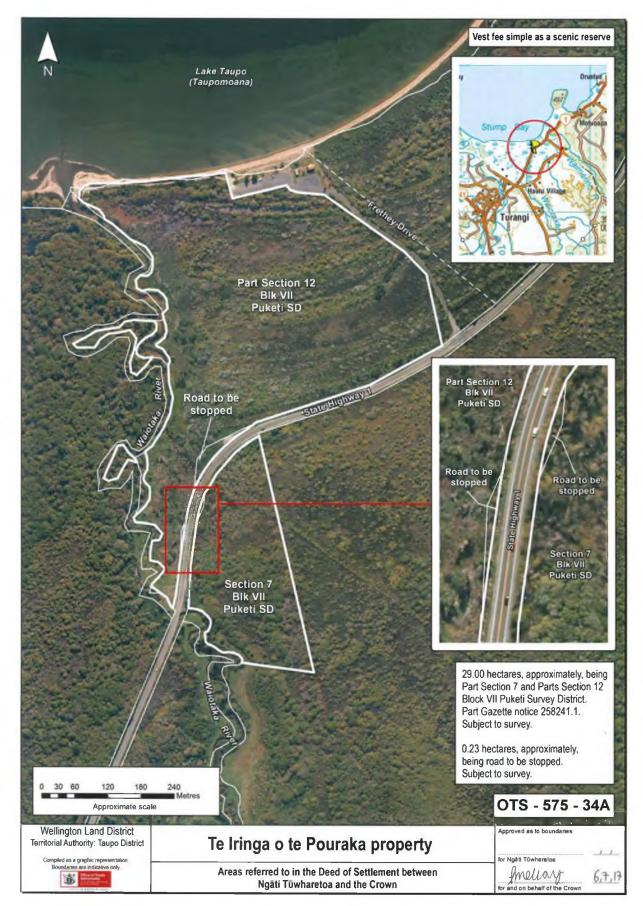




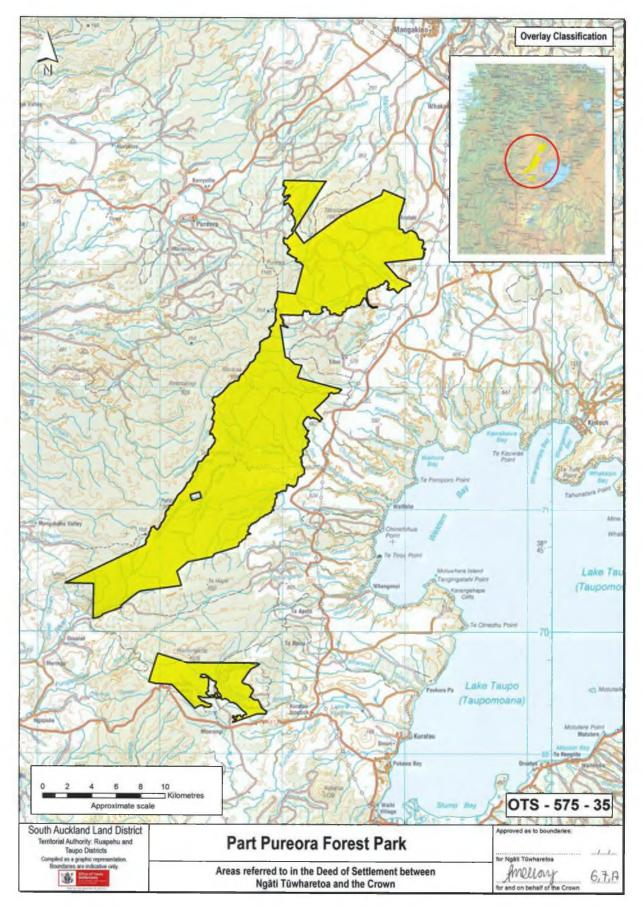


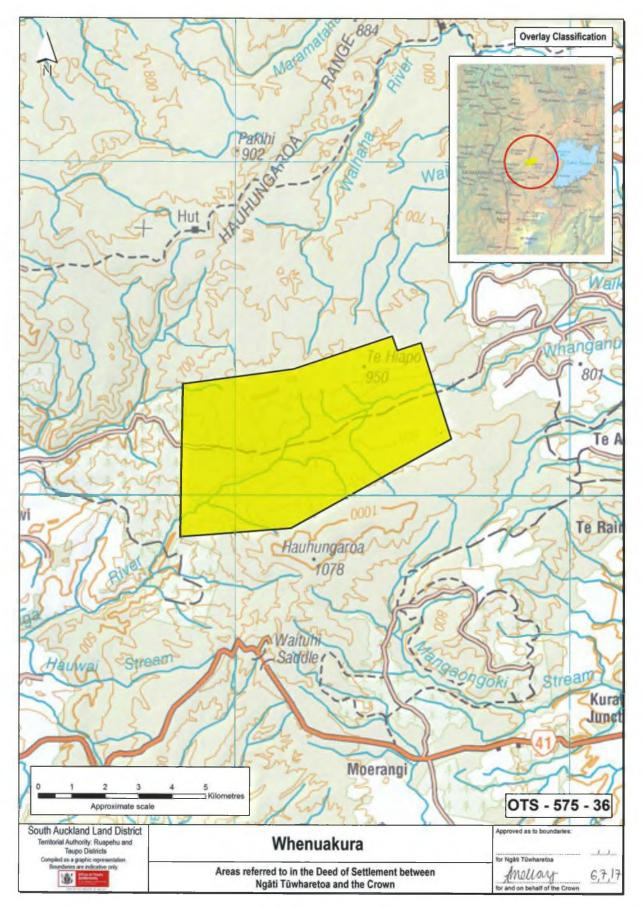




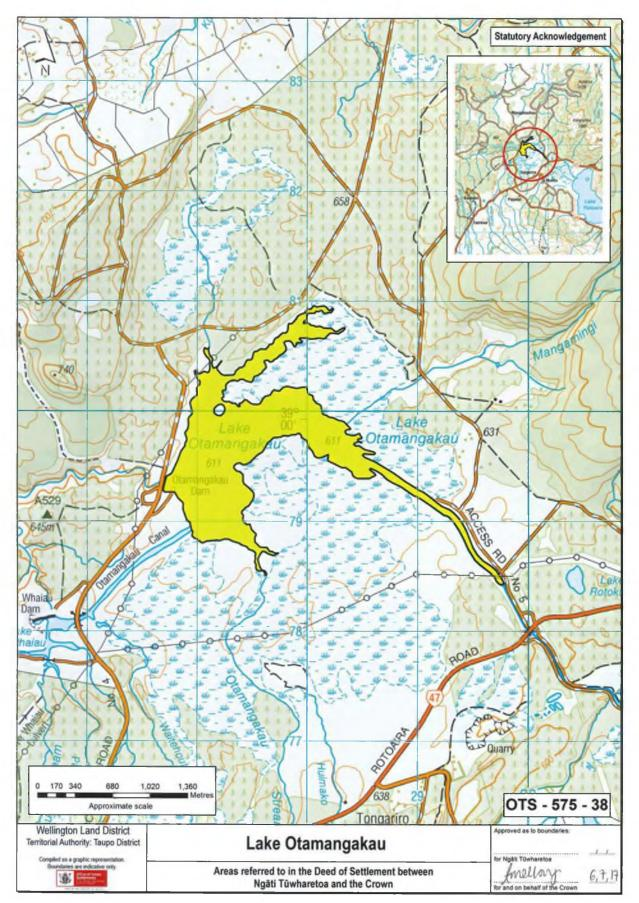


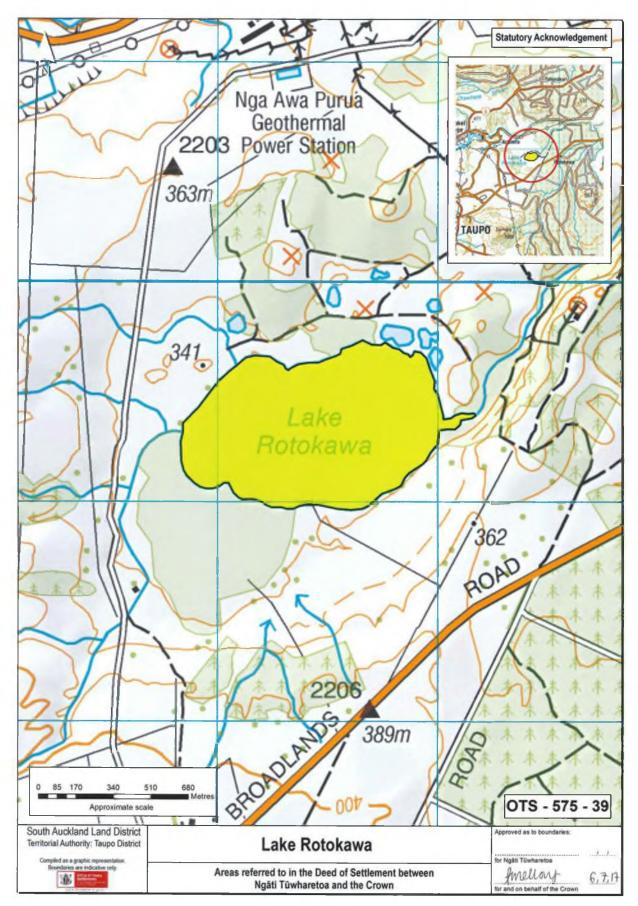


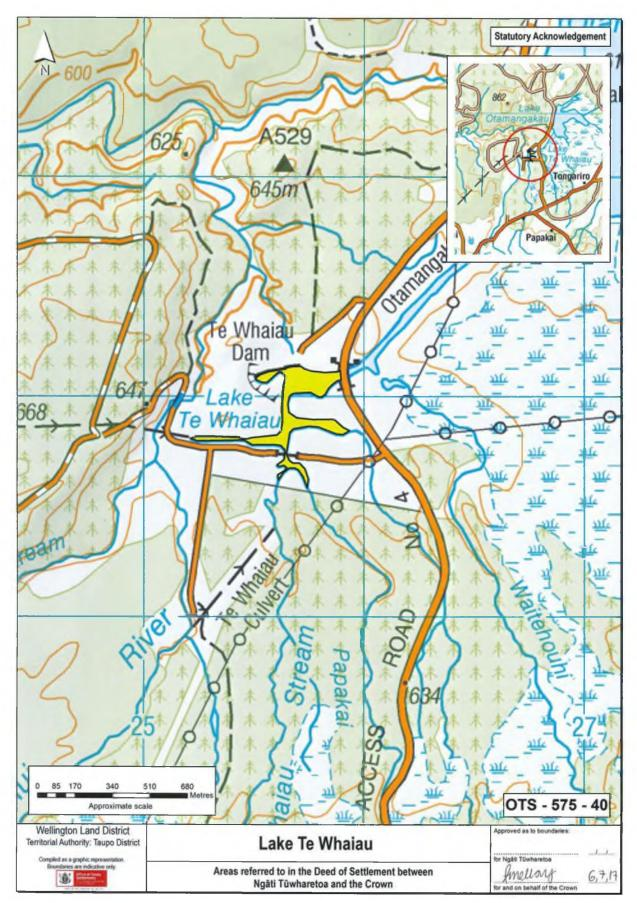


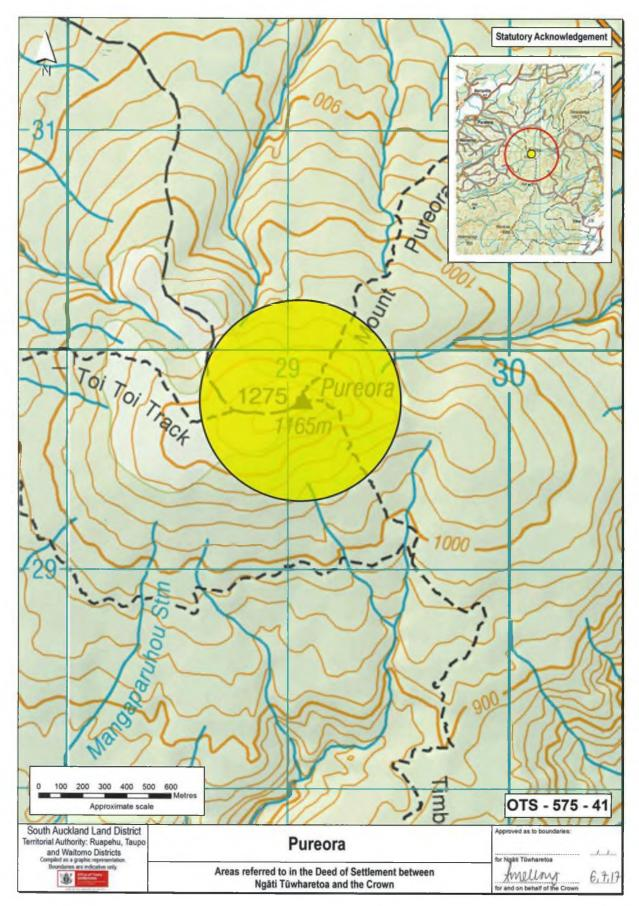


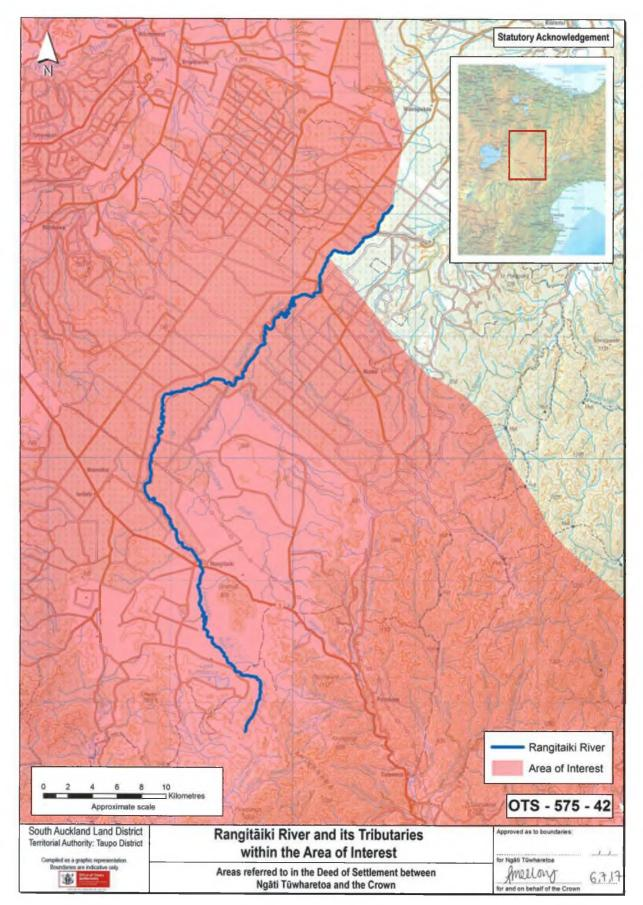


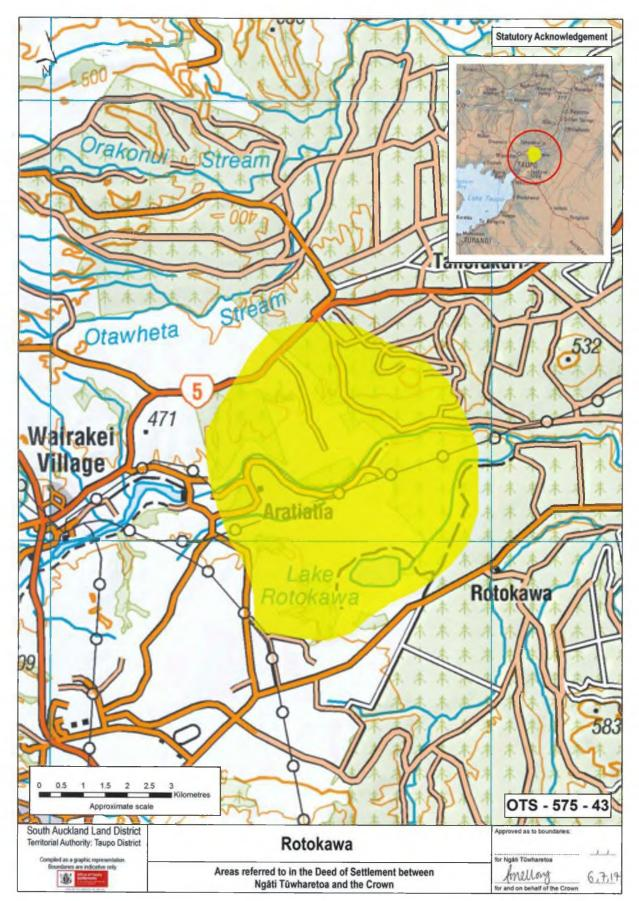


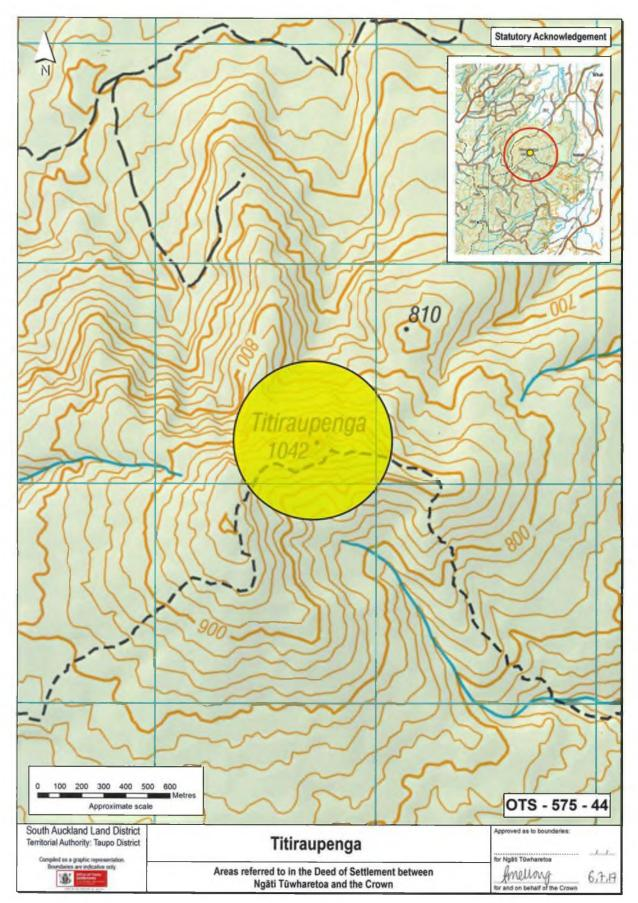


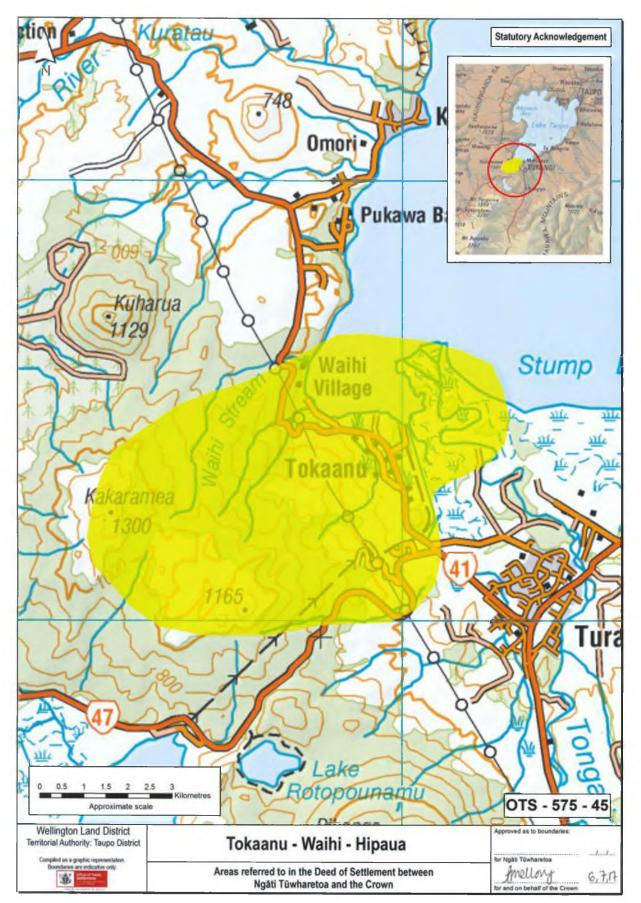


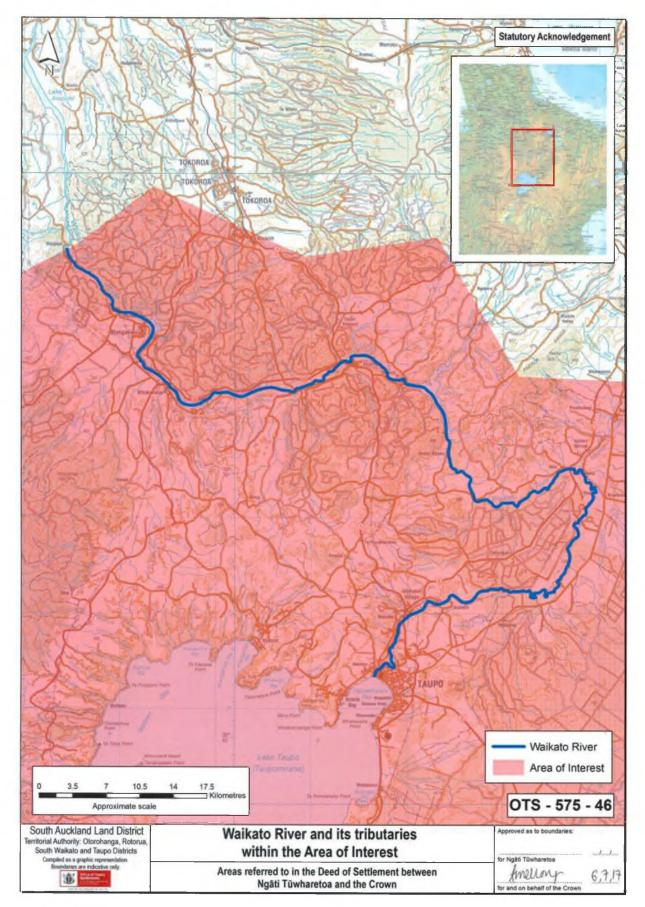


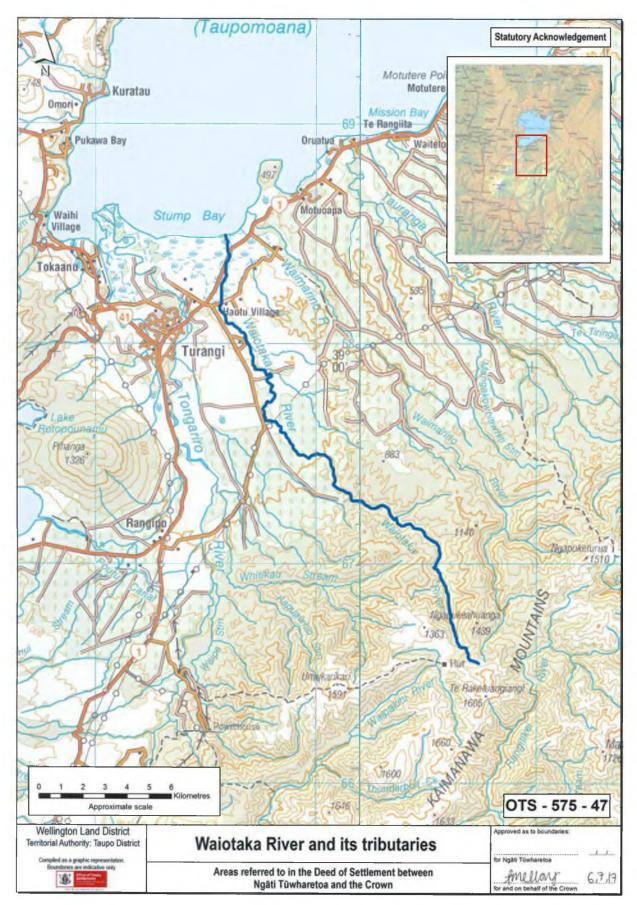


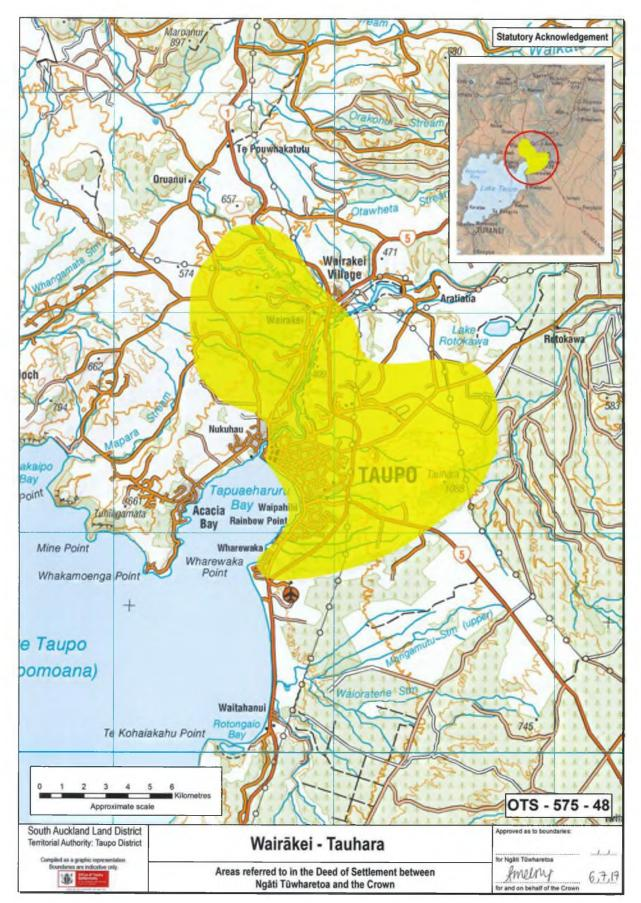


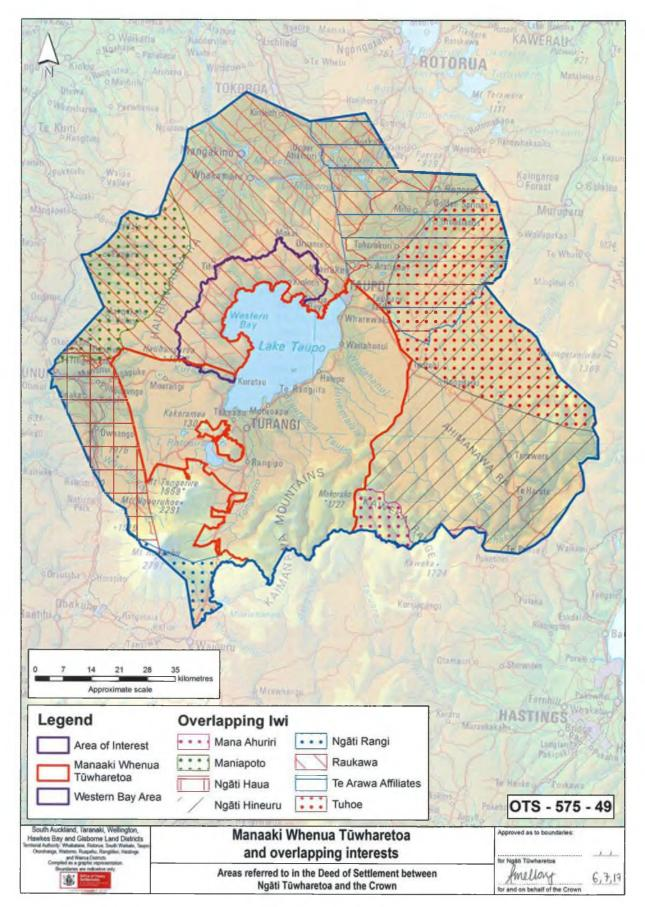


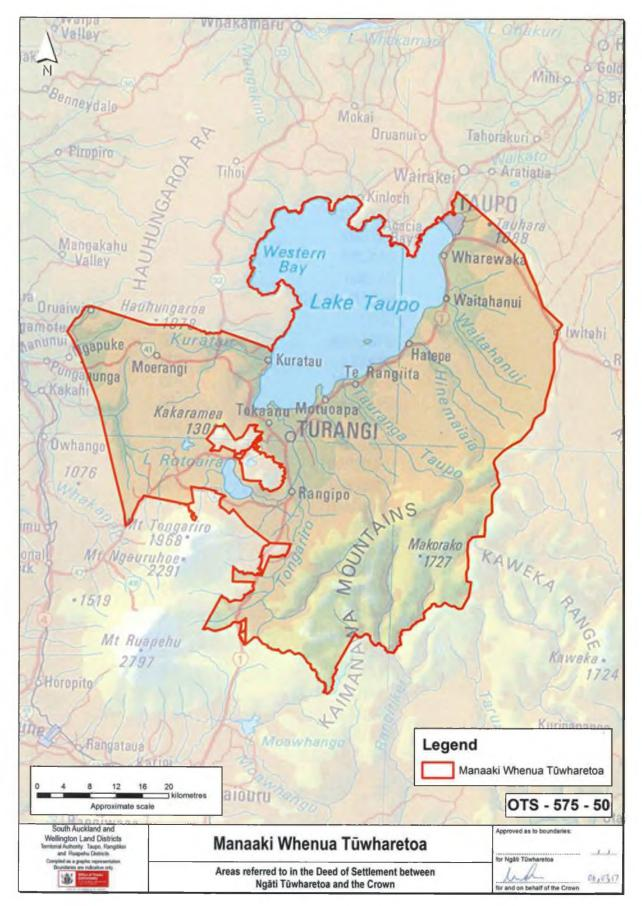


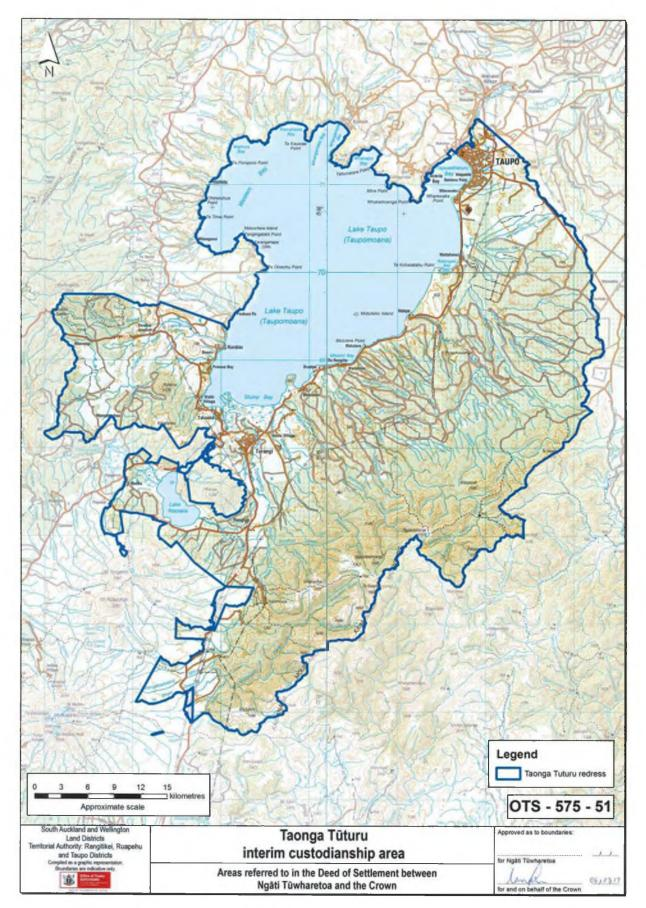


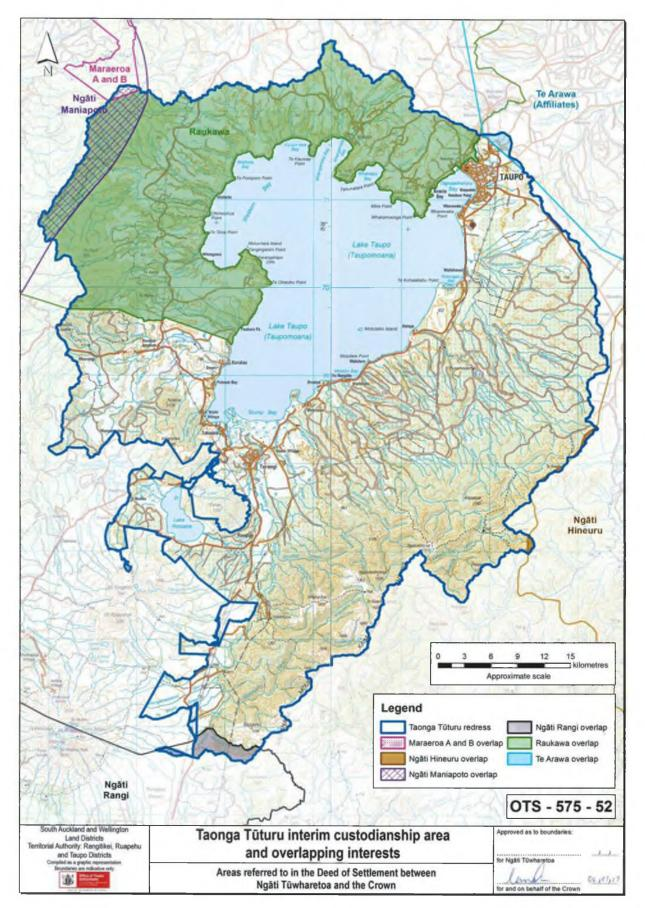


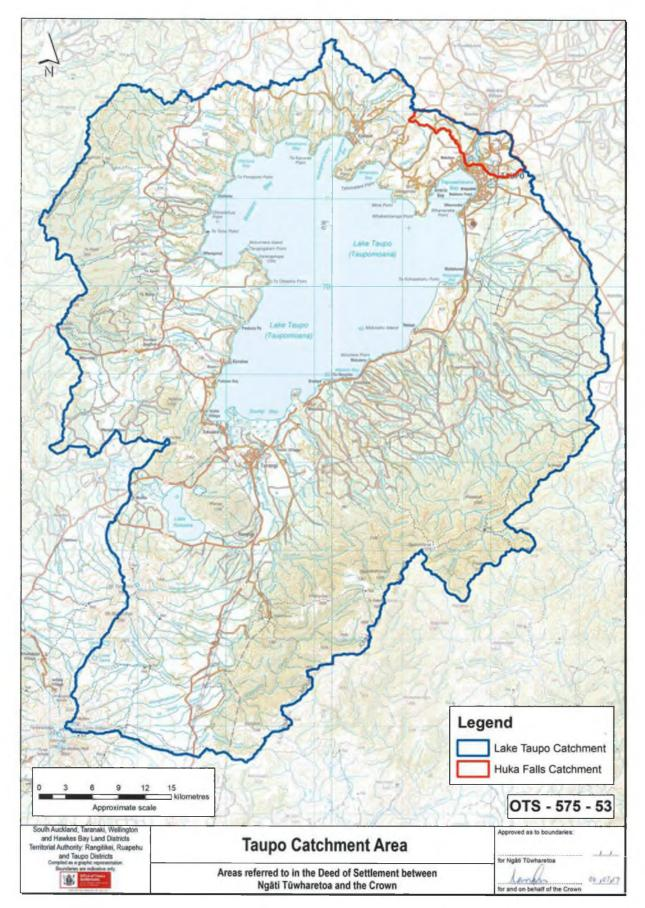


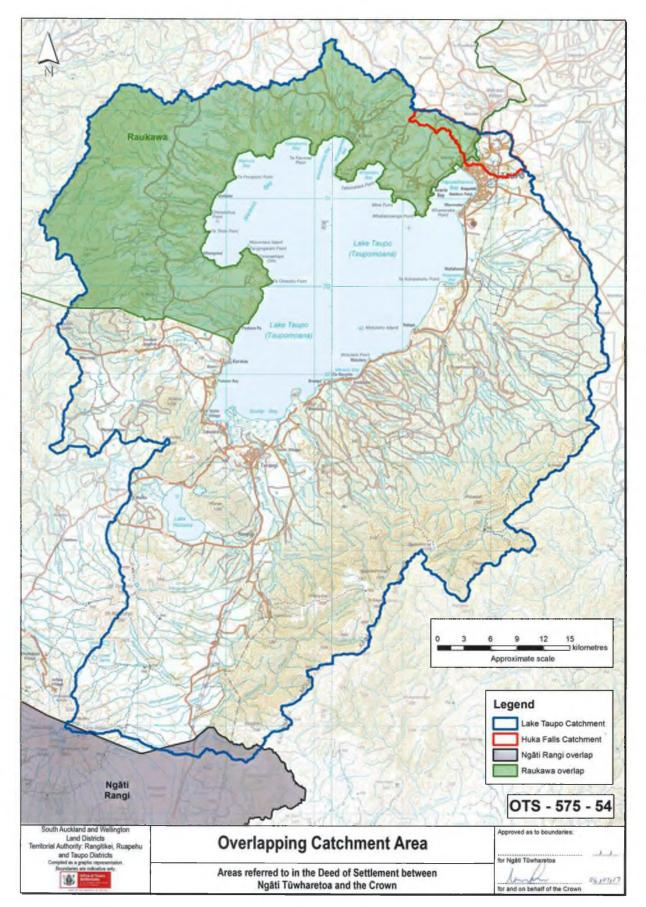


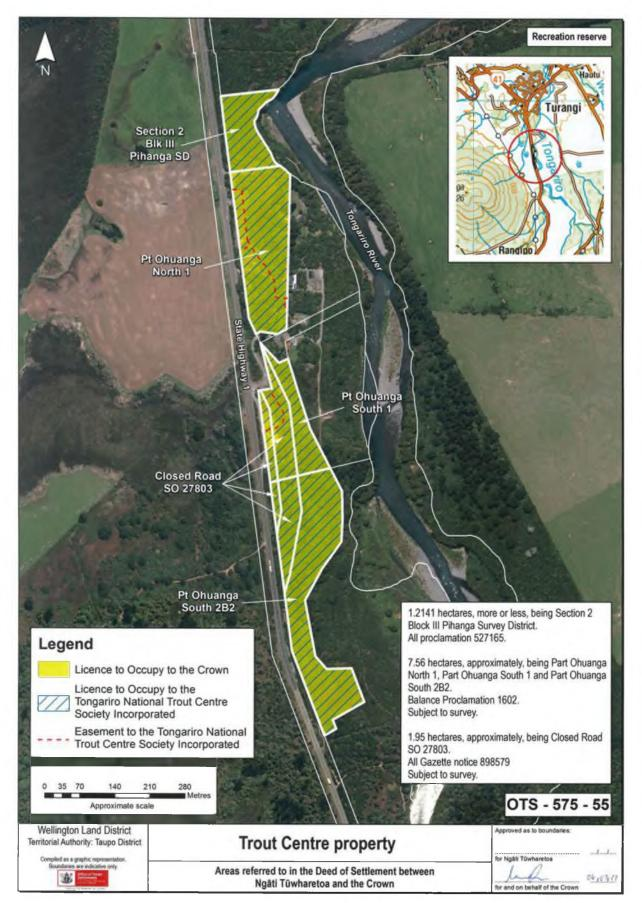


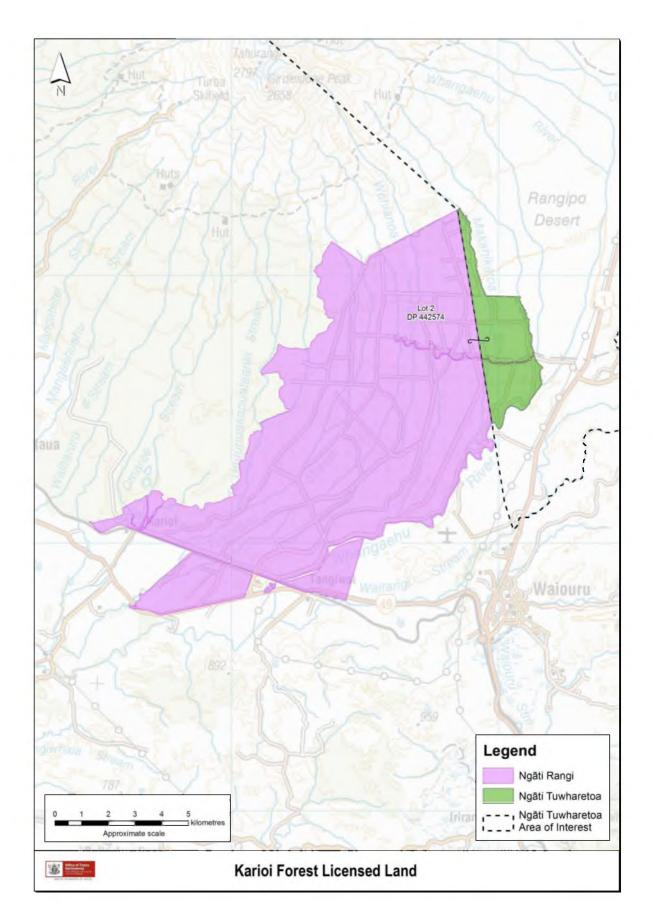








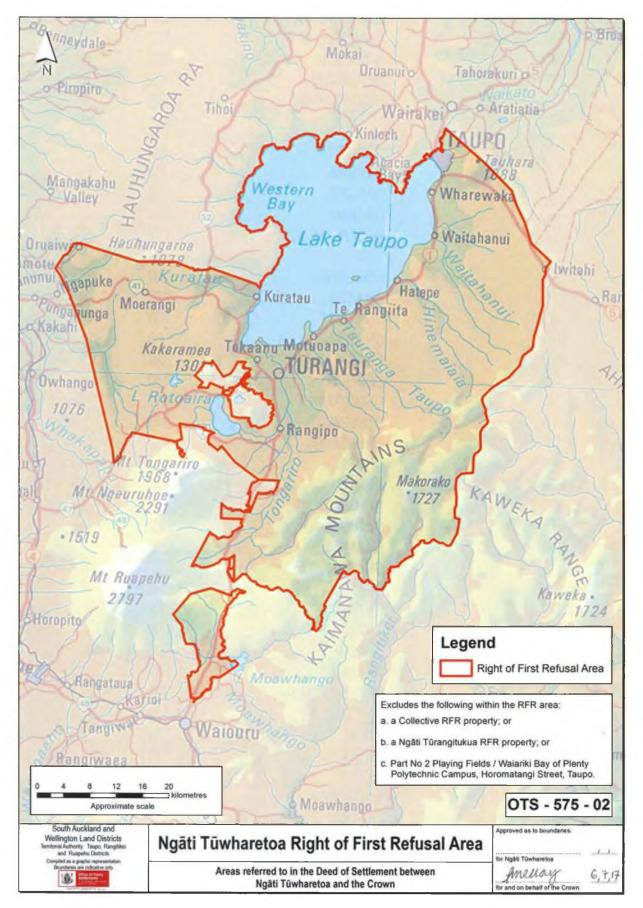




3: RFR AREA

3. RFR AREA

3: RFR AREA



4: PROPERTIES UNDERSTOOD TO REMAIN AS COLLECTIVE RFR PROPERTIES AS AT THE DATE OF THIS DEED

Table 1: Properties offered as DSP properties under the CNI Forests lwi Collective Deed

By operation of clause 8.3.2 of the CNI Forests Iwi Collective Deed, the below properties are understood to fall within the definition of Collective RFR property as at the date of this deed, as they were not acquired under the DSP process set out in the CNI Forests Iwi Collective Deed. Some of the properties in Table 1 below may also be listed in Table 2.

CORE CROWN AGENCY	PHYSICAL ADDRESS	LEGAL DESCRIPTION	LAND AREA (Ha)
LINZ	Part Wairakei Forest, Huka Falls Road and SH1, Taupo	Section 2 SO 61681. Part <i>Gazette</i> notice B263233.	18.0000
LINZ	Part Wairakei Forest North, Taupo	Part Section 1 and Section 3 SO 355555 and Part Sections 8 and 10 SO 61681.	256.7495
LINZ	Oruanui, Wairakei, Taupo	Part Oruanui North East No 2 Block and Closed Road SO 18469	19.0000
Department of Corrections	4 Bledisloe Street, Kawerau	Allotment 375 Matata Parish. All computer freehold register SA51C/110.	0.0268
Kawerau North School, Ministry of Education	39 - 55 Galway Street, Kawerau	Lot 65 DPS 4716. Part Proclamation S156629.	2.3161
Kawerau South School, Ministry of Education	175 - 187 Onslow Street, Kawerau	Part Lot 6 DPS 4774. Part Proclamation S156629.	2.4086
Kuratau School, Ministry of Education	2244 State Highway 41, Kuratau	Waituhi Kuratau 1A1A. All <i>Gazette</i> notice S313206.	3.1161
Lake Rerewhakaaitu School, Ministry of Education	Ash Pit Road, Rerewhakaaitu, Rotorua	Section 31 Block I Kaingaroa Survey District. Part <i>Gazette</i> notice B095378.3.	2.3143
LINZ	11188 – Crown Land – Kawerau	Lot 157 DPS 8969. Part <i>Gazette</i> 1884, p 237.	0.1004
LINZ	15774 – Crown Land – SH5, Wairakei	Part Oruanui No 5 Block XIV Tatua Survey District.	0.1600
LINZ	11925 – Lake Rotoaira Road (formerly Rangipo Road), Turangi	Closed Road SO 27045. Part <i>Gazette</i> notice 116616.1.	0.5873

CORE CROWN AGENCY	PHYSICAL ADDRESS	LEGAL DESCRIPTION	LAND AREA (Ha)
LINZ	15711 – Crown Land – Earthquake Flat (SH 5)	Part Rotomahana Parekarangi 2E4 Block XIV Tarawera Survey District and Part Closed Road. Part <i>Gazette</i> 1969, p 425 and Part Gazette 1971, p 991. Part Pakaraka A8. Part	0.6804
		Proclamation S222892.	
			0.0248
LINZ	11808 – SH 47, Papakai	Closed Road SO 27043. Part <i>Gazette</i> notice 116616.1.	1.1915
		Sections 4, 5 and 6 SO 27044. Part <i>Gazette</i> notice 116616.1.	0.5855
		Section 4 SO 24763. Part <i>Gazette</i> notice 514569.	0.0003
LINZ	Crown Land – Taupo Control Gates	Part Section 1 Block XXXVIII Town of Taupo, Part Section 20 Suburbs of Taupo and Part Closed Road.	3.6867
LINZ	Marama Street, Tokaanu	Sections 3, 4, 5, 6, 9, 10, 11, 12, 13 and 14 Block V Tokaanu Township. All <i>Gazette</i> notice A008957.	22.5309
LINZ	East of Turangi	Part Hautu 1A Block II Omoho Survey District.	27.5600
New Zealand Police	4 Hobson Street, Kawerau	Lot 145 DPS 3392. All computer freehold register SA69A/198.	0.0683
New Zealand Police	55 Newall Street, Kawerau	Lot 20 DPS 4603. All computer freehold register SA69A/196.	0.0802
New Zealand Police	15 River Road, Kawerau	Lot 112 DPS 4603. All computer freehold register SA69A/197.	0.0776
Ministry of Ecucation	2 Atkinson Street, Kawerau	Lot 126 DPS 4503. All computer freehold register 38454.	0.0916

CORE CROWN AGENCY	PHYSICAL ADDRESS	LEGAL DESCRIPTION	LAND AREA (Ha)
LINZ Treaty Settlement Landbank	30 Newall Street, Kawerau	Lot 156 DPS 4716. All computer freehold register 39613.	0.0680
LINZ Treaty Settlement Landbank	5 Bledisloe Street, Kawerau	Lot 117 DPS 4716. All computer freehold register 118034.	0.0711
LINZ Treaty Settlement Landbank	1 Payne Crescent, Kawerau	Allotment 536 Matata Parish. All computer freehold register 294476.	0.0675
LINZ Treaty Settlement Landbank	Cnr Heeni St & SH1/Wharewaka Rd, Taupo	Section 10 SO 376319. All computer freehold register 334044.	0.2053
LINZ Treaty Settlement Landbank	Cnr Heeni St & Wharewaka Road, Taupo	Section 8 SO 376319. All computer freehold register 334043.	0.3664
LINZ Treaty Settlement Landbank	10 Forbes Place, Kawerau	Allotment 760 Matata Parish. All computer freehold register 308491.	0.0726
LINZ Treaty Settlement Landbank	11 Tuwharetoa Street, Taupo	Lot 1 DPS 9479 and Part Lot 2 DPS 9479. All computer freehold register SA48B/795.	0.2051
LINZ Treaty Settlement Landbank	28 Hardie Avenue, Kawerau	Lot 87 DPS 34297. All computer freehold register SA31A/545.	2.4288
LINZ Treaty Settlement Landbank	13 Hadley Street, Kawerau	Lot 93 DPS 27243. All computer freehold register SA52A/248.	0.0876
LINZ Treaty Settlement Landbank	164 Valley Road, Kawerau	Lot 60 DPS 26115. All computer freehold register SA52A/251.	0.0873
LINZ Treaty Settlement Landbank	Flat 1, 22A Marshall Street, Kawerau	Flat 1 on Allotment 1132 Matata Parish. All composite computer register SA55B/287.	Undivided half share in 0.1035
LINZ Treaty Settlement Landbank	55A Fenton Mill Road, Kawerau	Flat 1 on Allotment 1041 Matata Parish. All composite computer register SA55B/226.	Undivided half share in 0.0997

CORE CROWN AGENCY	PHYSICAL ADDRESS	LEGAL DESCRIPTION	LAND AREA (Ha)
LINZ LINZ Treaty Settlement Landbank	42 Ballance Street, Kawerau	Lot 104 DPS 4502. All computer freehold register SA56D/637.	0.0804
LINZ Treaty Settlement Landbank	19 Maire Street, Wairakei, Taupo	Lot 85 DPS 53291. All computer freehold register SA50D/39.	0.0825
LINZ Treaty Settlement Landbank	45 Maire Street, Wairakei, Taupo	Lot 98 DPS 53285. All computer freehold register SA50D/195.	0.0901
LINZ Treaty Settlement Landbank	14 Hinau Crescent, Wairakei, Taupo	Lot 161 DPS 53281. All computer freehold register SA50D/109.	0.0755
LINZ Treaty Settlement Landbank	11 Kauri Drive, Wairakei, Taupo	Lot 27 DPS 53279. All computer freehold register SA50D/70.	0.0979
LINZ Treaty Settlement Landbank	13 Kauri Drive, Wairakei, Taupo	Lot 26 DPS 53279. All computer freehold register SA50D/69.	0.0995
LINZ Treaty Settlement Landbank	17 Kauri Drive, Wairakei, Taupo	Lot 23 DPS 53279. All computer freehold register SA50D/67.	0.1123
LINZ Treaty Settlement Landbank	20 Kauri Drive, Wairakei, Taupo	Lot 109 DPS 53283. All computer freehold register SA50D/160.	0.1058
LINZ Treaty Settlement Landbank	127 Onslow Street, Kawerau	Lot 135 DPS 4501 and Lot 157 DPS 4754. All computer freehold register SA59C/692.	1.0693
Te Kura o Waitahanui, Ministry of Education	107 State Highway One, Waitahanui	Part Tauhara Middle 4A. Part <i>Gazette</i> 1902, p 857.	3.5476

4: PROPERTIES UNDERSTOOD TO REMAIN AS COLLECTIVE RFR PROPERTIES AS AT THE DATE OF THIS DEED

Table 2: Properties offered as Collective RFR Properties under the CNI Forests lwi Collective Deed

CORE CROWN AGENCY	PHYSICAL ADDRESS	LEGAL DESCRIPTION	LAND AREA (Ha)
Kawerau North School, Ministry of Education	39 - 55 Galway Street, Kawerau	Lot 65 DPS 4716. Part Proclamation S156629.	2.3161
Kawerau South School, Ministry of Education	175 - 187 Onslow Street, Kawerau	Part Lot 6 DPS 4774. Part Proclamation S156629.	2.4086
Kuratau School, Ministry of Education	2244 State Highway 41, Kuratau	Waituhi Kuratau 1A1A. All <i>Gazette</i> notice S313206.	3.1161
Lake Rerewhakaaitu School, Ministry of Education	Ash Pit Road, Rerewhakaaitu, Rotorua	Section 31 Block I Kaingaroa Survey District. Part <i>Gazette</i> notice B095378.3.	2.3143
LINZ	Herekeikei St, Turangi	Lot 77 DP 16990. All Transfer 472209.	0.0812
LINZ	Herekeikei St, Turangi	Section 10 Block XI Puketi Survey District. All <i>Gazette</i> 1974, p 2946.	0.0920
LINZ	11188 – Crown Land – Kawerau	Lot 157 DPS 8969. Part <i>Gazette</i> 1884, p 237.	0.1004
LINZ	Crown Land – SH 5, Rotorua	Sections 12, 15 & 17 Block V Tarawera Survey District. Part <i>Gazette</i> 1983, p 1376.	0.1015
LINZ	15774 – Crown Land – SH 5, Wairakei	Part Oruanui No 5 Block XIV Tatua Survey District.	0.1600
LINZ	Ex NZED Land – Taupahi Road, Turangi	Lot 5 DP 40541. All Proclamation 798308.	0.1961
LINZ	11925 – Lake Rotoaira Road (formerly Rangipo Road, Turangi	Closed Road SO 27045. Part <i>Gazette</i> notice 116616.1.	0.5873
LINZ	15711 – Crown Land – Earthquake Flat (SH 5)	Part Rotomahana Parekarangi 2E4 Block XIV Tarawera Survey District and Part Closed Road. Part <i>Gazette</i> 1969, p 425 and Part Gazette 1971, p 991.	0.6804
		Part Pakaraka A8. Part Proclamation S222892.	
			0.0248

CORE CROWN AGENCY	PHYSICAL ADDRESS	LEGAL DESCRIPTION	LAND AREA (Ha)
LINZ	11808 – SH 47, Papakai	Closed Road SO 27043. Part <i>Gazette</i> notice 116616.1.	1.1915
		Sections 4, 5 and 6 SO 27044. Part <i>Gazette</i> notice 116616.1.	0.5855
		Section 4 SO 24763. Part <i>Gazette</i> notice 514569.	0.0003
LINZ	Crown Land – Taupo Control Gates	Part Section 1 Block XXXVIII Town of Taupo, Part Section 20 Suburbs of Taupo and Part Closed Road.	3.6867
LINZ	SGP – Raukawa Crescent, Wairakei Village	Lot 116 DPS 53293. All computer freehold register SA50D/83.	4.6070
LINZ	Marama Street, Tokaanu	Sections 3, 4, 5, 6, 9, 10, 11, 12, 13 and 14 Block V Tokaanu Township. All <i>Gazette</i> notice A008957.	22.5309
LINZ	East of Turangi	Part Hautu 1A Block II Omoho Survey District.	27.5600
Police	48 Fenton Mill Road, Kawerau	Allotment 709 Matata Parish. All <i>Gazette</i> 1974, p 226.	0.0769
Police	4 Fraser Street, Kawerau	Lot 72 DPS 4773. All <i>Gazette</i> notice H728629.	0.0789
Police	State Highway 30 Te Teko	Part Lot 1 DP 34608. All Proclamation S48643.	0.1619
Police	22 Islington Street, Kawerau	Lots 116 and 149 DPS 4716. All computer interest register 118035 and all <i>Gazette</i> notice H429552.	0.1823
Police	20 – 21 Story Place, Taupo	Section 2 SO 57934. All <i>Gazette</i> notice B098614.3.	0.4492
Putauaki School, Ministry of Education	87 – 89 Fenton Mill Road, Kawerau	Allotment 1146 Matata Parish. Part <i>Gazette</i> 1977, p 624.	2.1220
Te Kura o Waitahanui, Ministry of Education	107 State Highway One, Waitahanui	Part Tauhara Middle 4A. Part <i>Gazette</i> 1902, p 857.	3.5476

5. DRAFT SETTLEMENT BILL