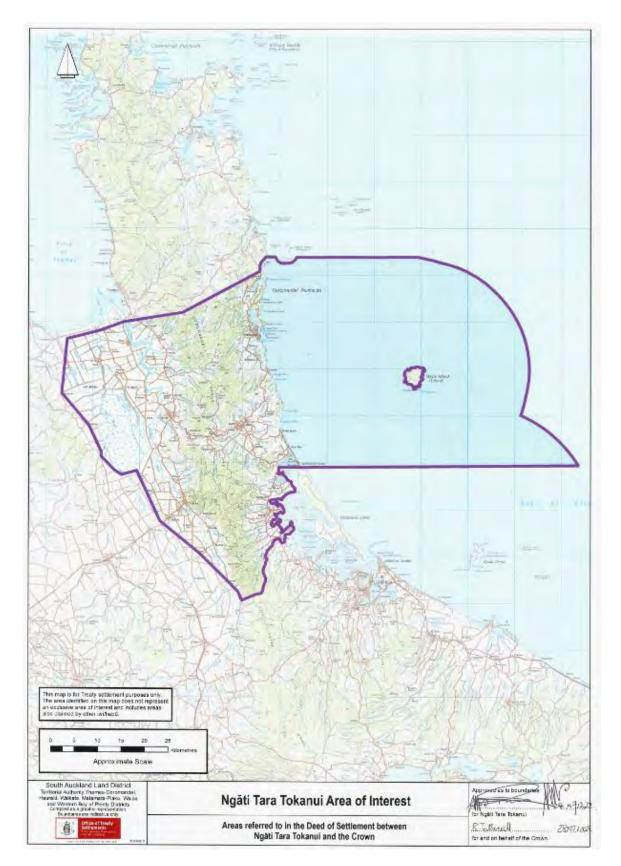


# TABLE OF CONTENTS

1	AREA OF INTEREST	.1
2	DEED PLANS	.2
3	DRAFT SETTLEMENT BILL	27



# 1 AREA OF INTEREST

#### Statutory areas

- Ohinemuri River and its tributaries (OTS-100-210)
- Uretara Stream and its tributaries (OTS-100-211)
- Waiorongomai (being part of Kaimai Mamaku Conservation Park) (OTS-100-212)
- Coastal Statutory Acknowledgement Area (OTS-100-213)
- Opoutere Beach Recreation Reserve (OTS-100-214)
- Karangahake Walkway Conservation Area (OTS-100-215)
- Owharoa Falls Scenic Reserve (OTS-100-216)
- Victoria Battery Historic Reserve (OTS-100-217)
- Conservation Area Waikino (OTS-100-218)
- Taingahue Stream and its tributaries (being Waitengaue Stream and its tributaries (OTS-100-219)
- Aongatete River and its tributaries (OTS-100-221)
- Waiau River and its tributaries (OTS-100-222)
- Waimata Stream and its tributaries (OTS-100-223)
- Wharekawa Burial Ground (OTS-100-224)


#### Whenua rāhui area

• Karangahake Scenic Reserve (OTS-100-220)

**Cultural redress properties** 

- Kepa Place (OTS-100-201)
- Ngā Ure Tara (OTS-100-202)
- Tanners Point property (OTS-100-203)
- Mimitu Pā (OTS-100-204)
- Te Pou o Tiki Te Aroha (OTS-100-205)
- Tawhitiaraia (OTS-100-206)
- Ngāmarama (OTS-100-207)
- Karangahake (OTS-100-208)
- Ngāti Koi Domain (OTS-100-209)

KEPA PLACE (OTS-100-201)



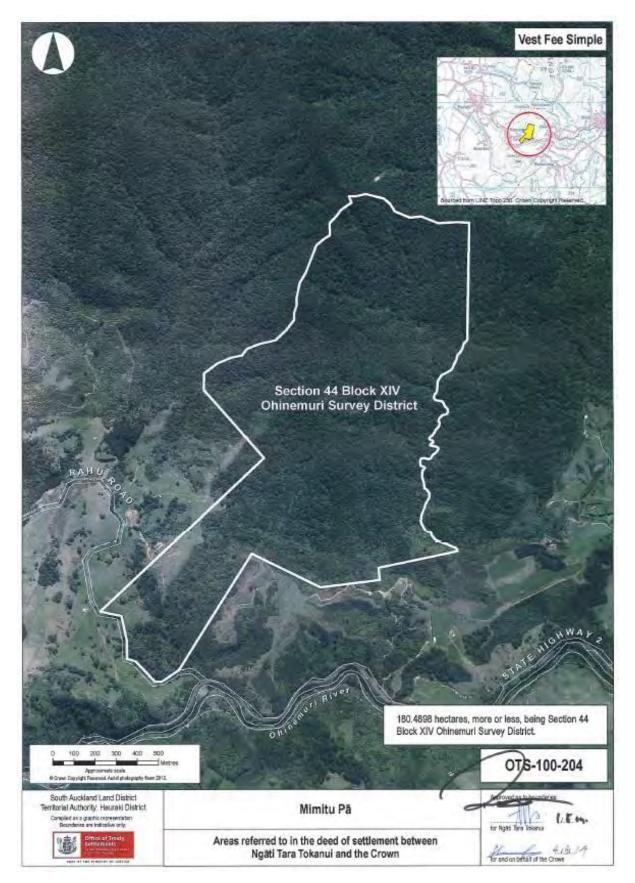
# NGĀ URE TARA (OTS-100-202)




# TANNERS POINT PROPERTY (OTS-100-203)



# MIMITU PĀ (OTS-100-204)



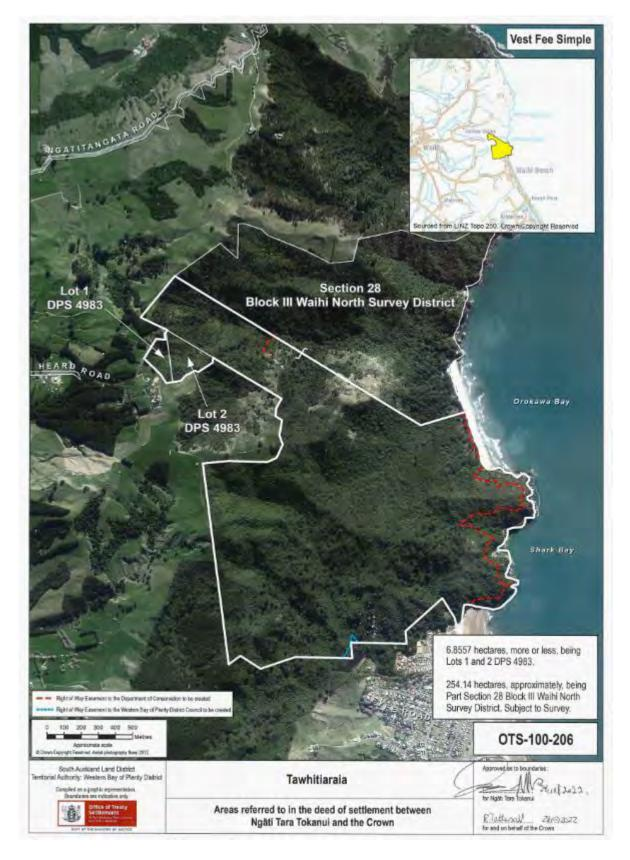
# TE POU O TIKI TE AROHA (OTS-100-205)




#### ATTACHMENTS

#### 2: DEED PLANS

## TAWHITIARAIA (OTS-100-206)



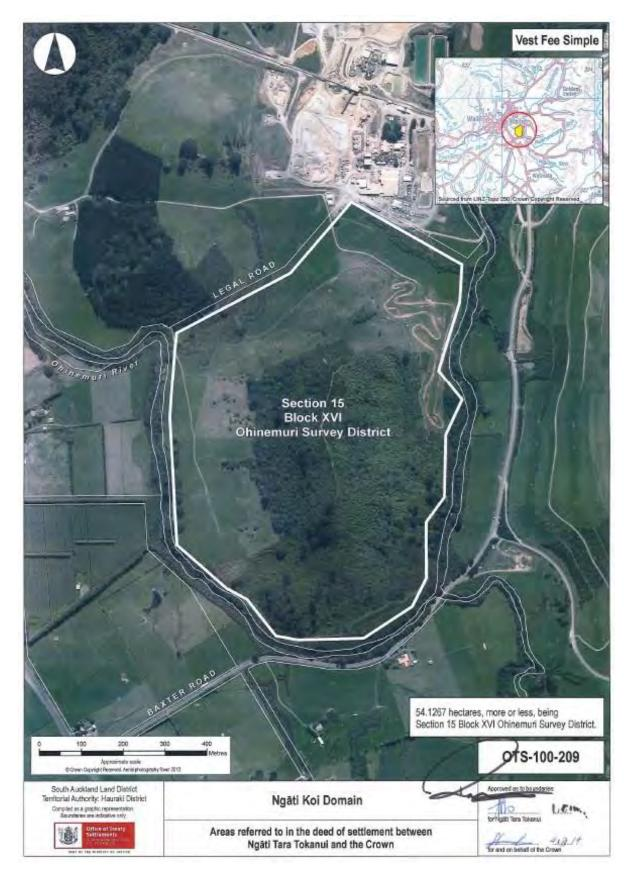
# NGĀMARAMA (OTS-100-207)



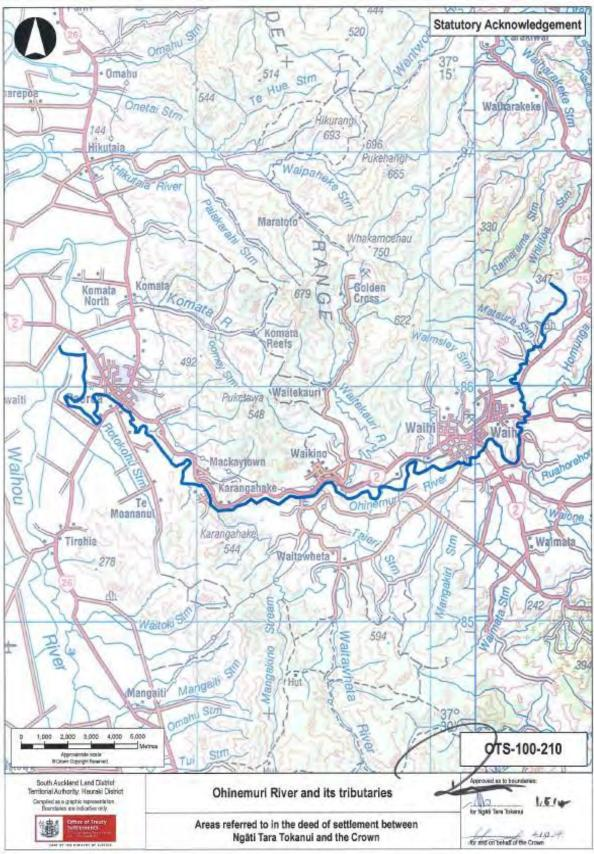
# KARANGAHAKE (OTS-100-208)



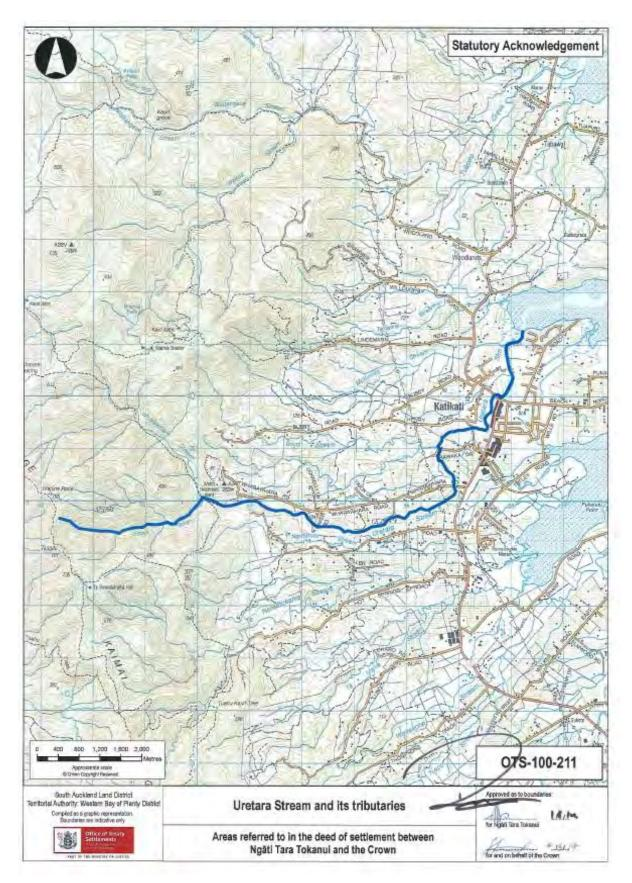
# NGĀTI KOI DOMAIN (OTS-100-209)



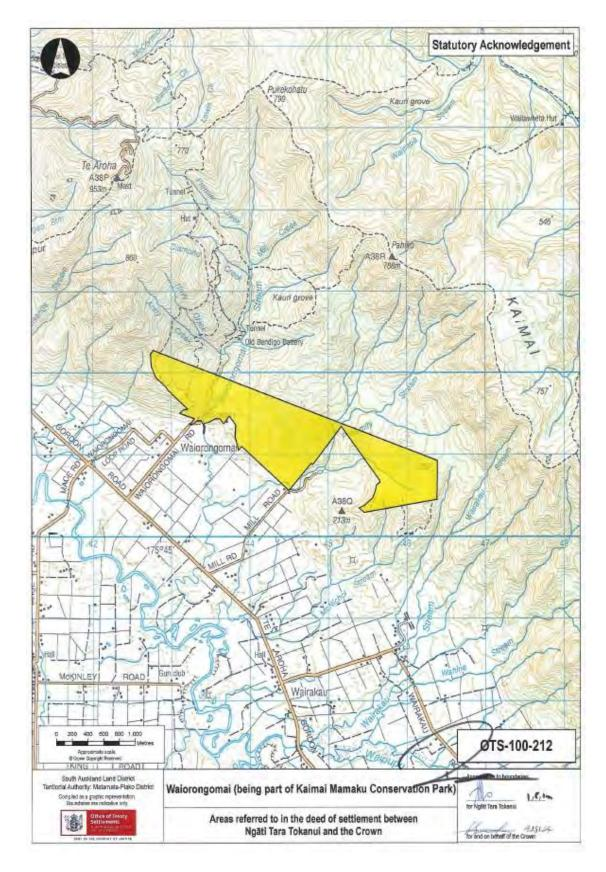




# URETARA STREAM AND ITS TRIBUTARIES (OTS-100-211)

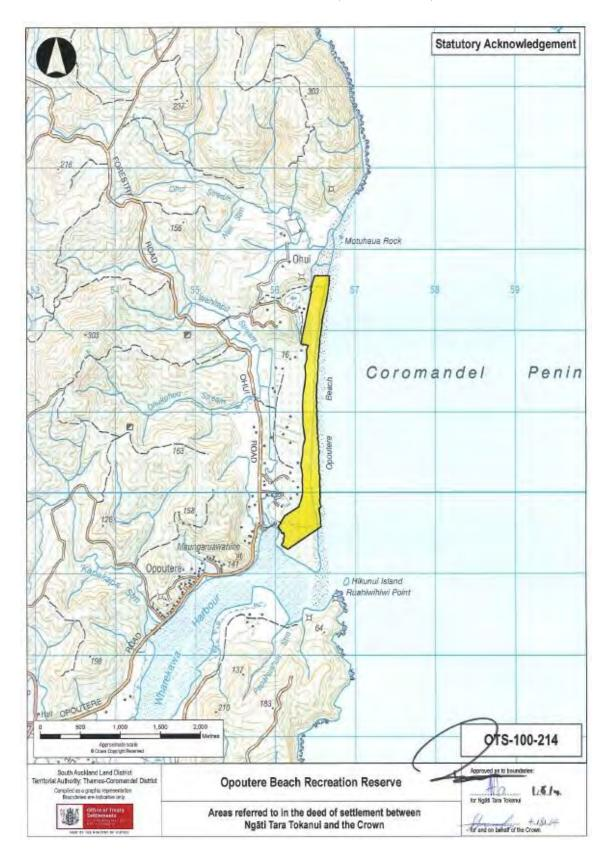


# WAIORONGOMAI (BEING PART OF KAIMAI MAMAKU CONSERVATION PARK) (OTS-100-212)

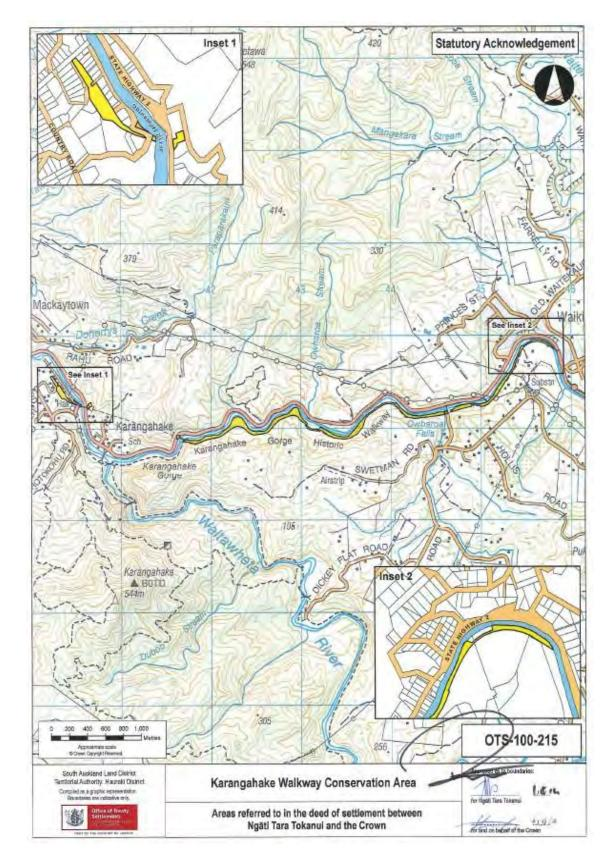


# COASTAL STATUTORY ACKNOWLEDGEMENT AREA (OTS-100-213)



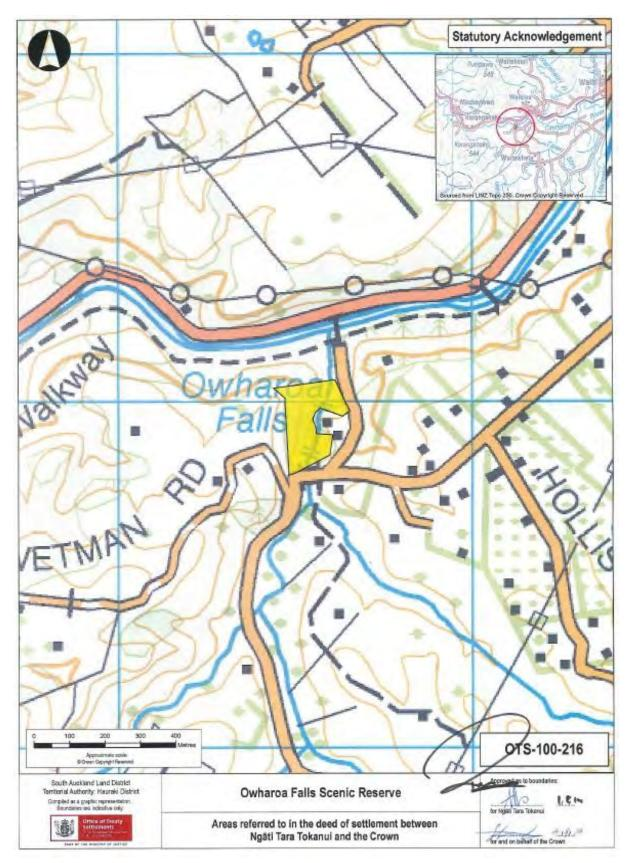


# OPOUTERE BEACH RECREATION RESERVE (OTS-100-214)

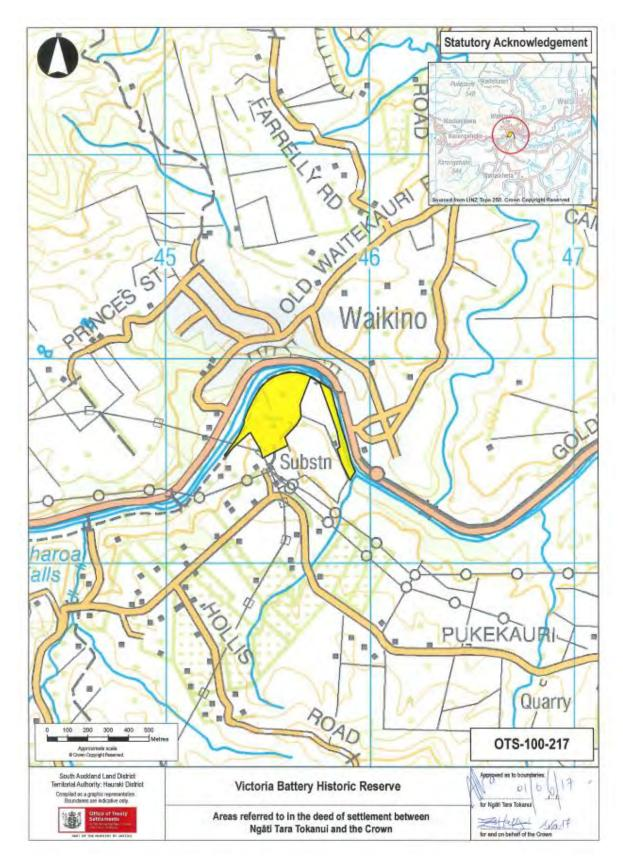


# KARANGAHAKE WALKWAY CONSERVATION AREA (OTS-100-215)

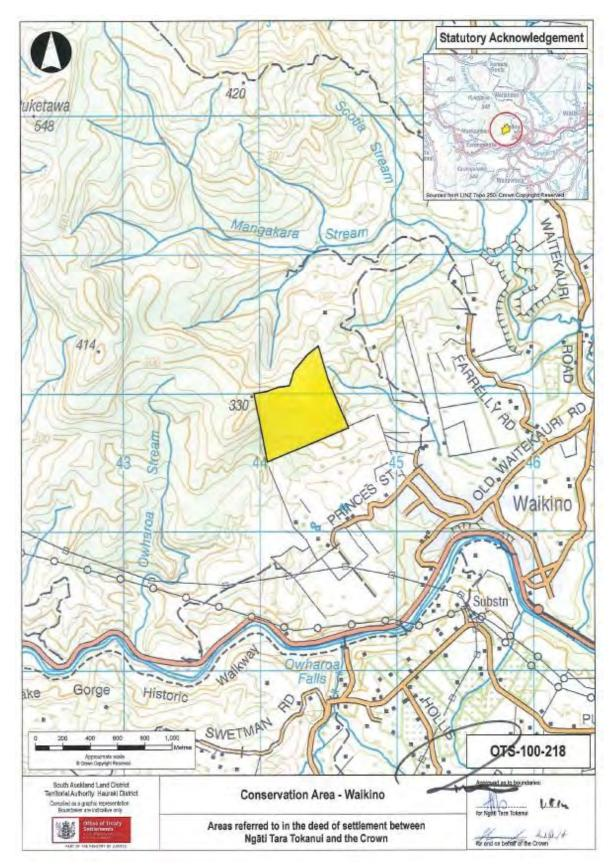
# OWHAROA FALLS SCENIC RESERVE (OTS-100-216)



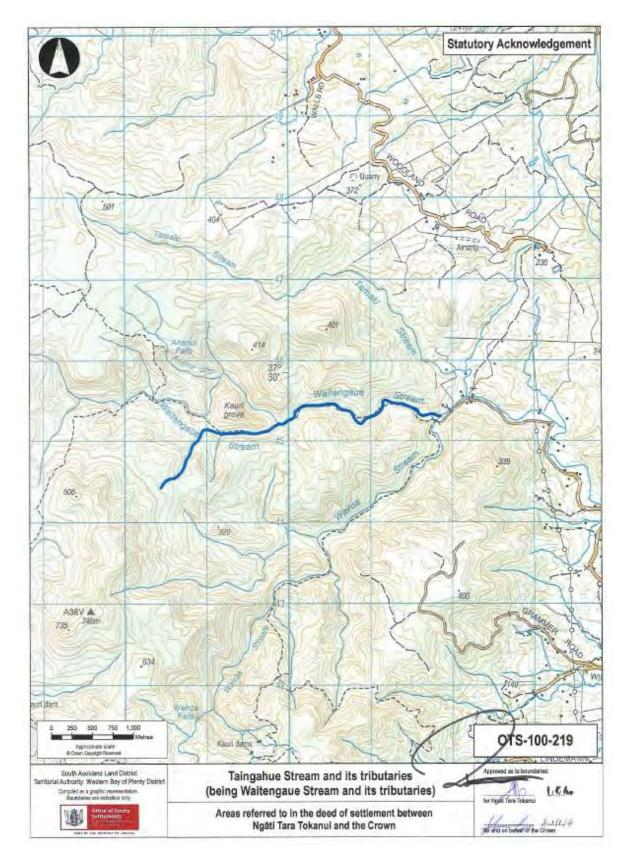




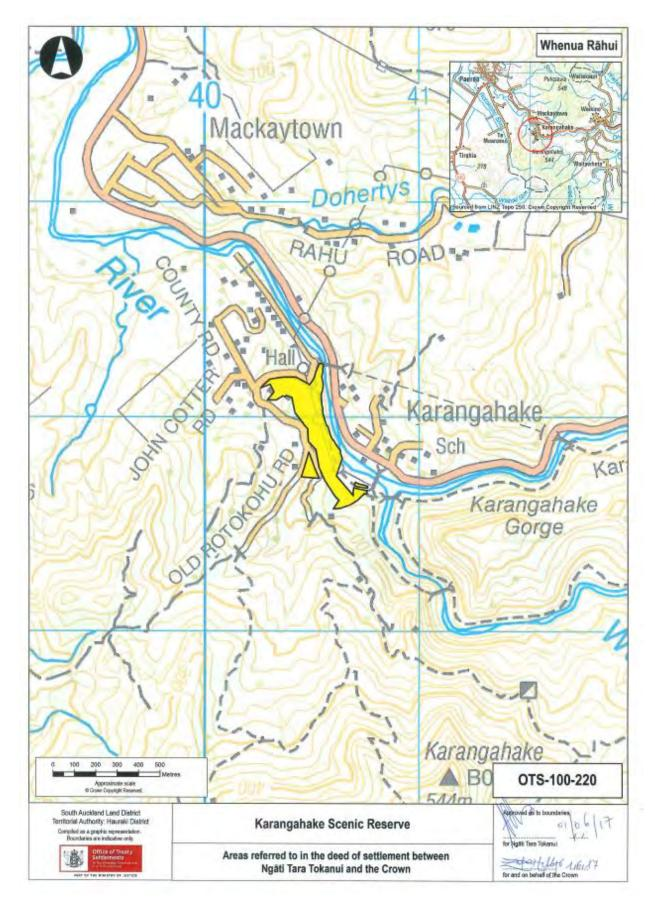
# CONSERVATION AREA - WAIKINO (OTS-100-218)



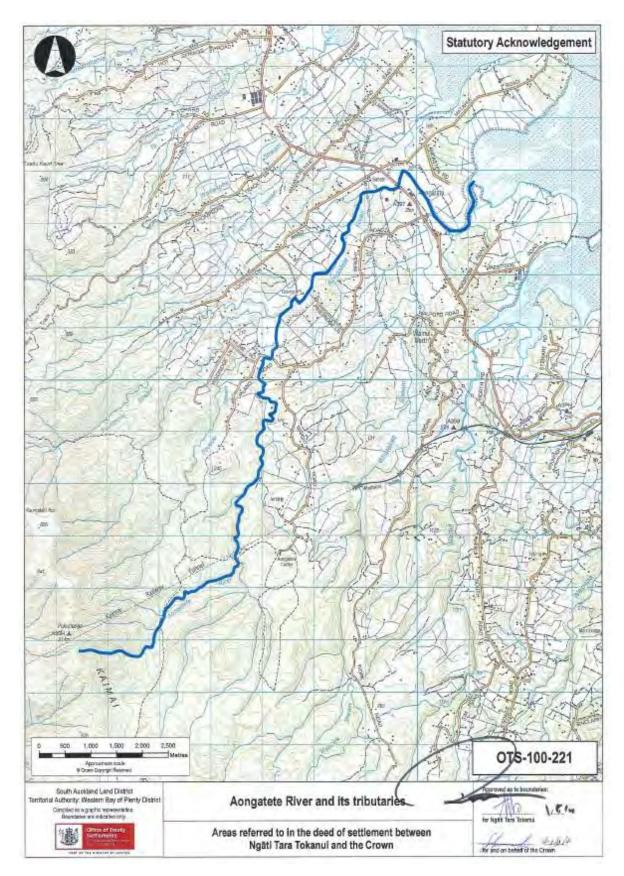
# TAINGAHUE STREAM AND ITS TRIBUTARIES (BEING WAITENGAUE STREAM AND ITS TRIBUTARIES) (OTS-100-219)



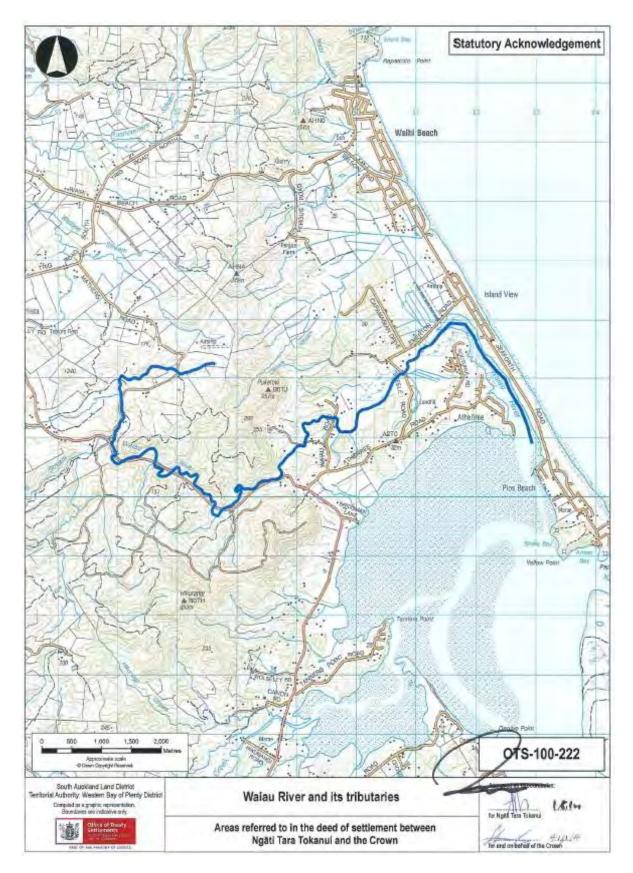
# KARANGAHAKE SCENIC RESERVE (OTS-100-220)



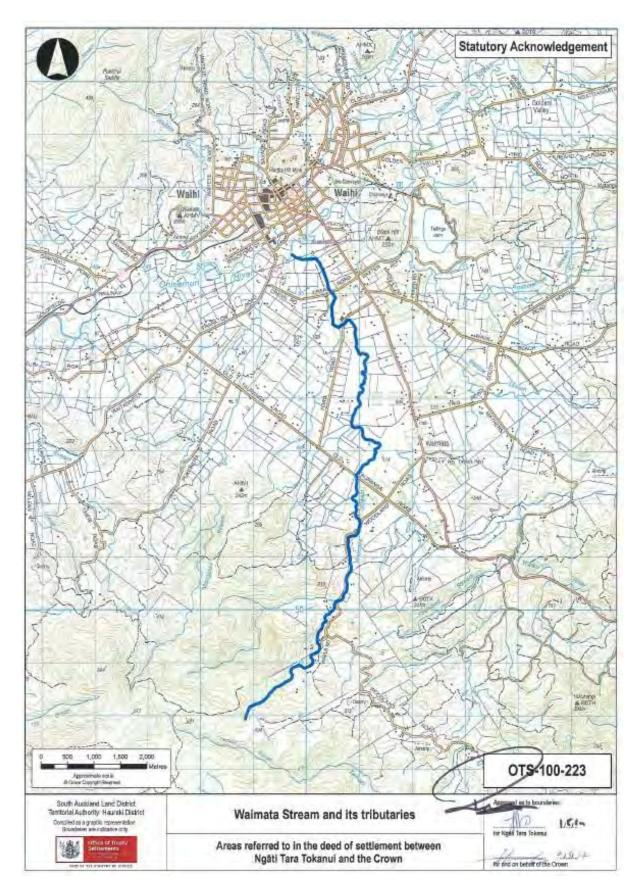
# AONGATETE RIVER AND ITS TRIBUTARIES (OTS-100-221)



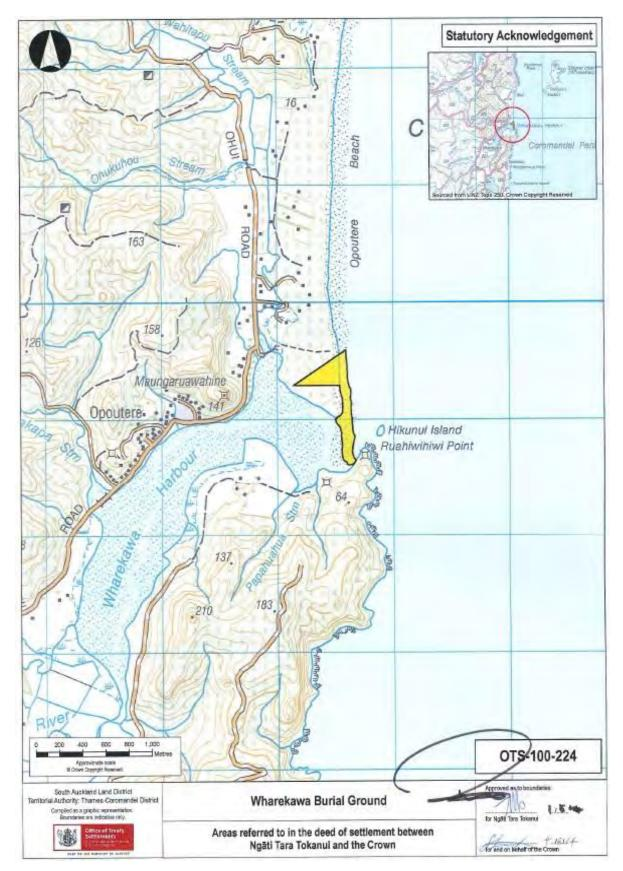
# WAIAU RIVER AND ITS TRIBUTARIES (OTS-100-222)



# WAIMATA STREAM AND ITS TRIBUTARIES (OTS-100-223)



# WHAREKAWA BURIAL GROUND (OTS-100-224)



# **3 DRAFT SETTLEMENT BILL**