# NGĀTI MANUHIRI and THE CROWN **DEED OF SETTLEMENT: ATTACHMENTS**

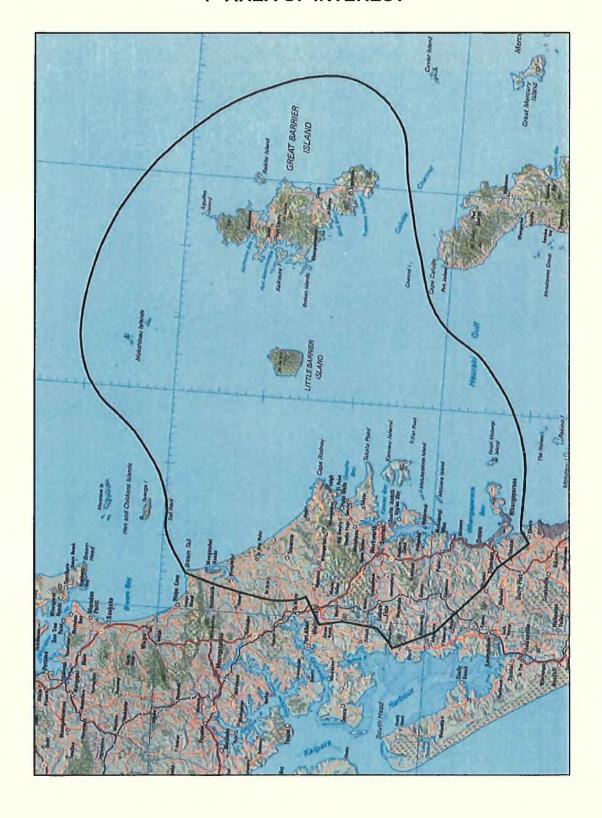
### **ATTACHMENTS**

# TABLE OF CONTENTS

1	AREA OF INTEREST	1
2	DEED PLANS	2
3	RFR LAND	3

# 1: AREA OF INTEREST

# 1 AREA OF INTEREST



### 2: DEED PLANS

### 2 DEED PLANS

### 2.1 GIFT BACK

Te Hauturu-o-Toi / Little Barrier Island Gift Area (Area A, OTS-125-02)

### 2.2 WHENUA RAHUI

Te Hauturu-o-Toi / Little Barrier Island Gift Area (OTS-125-10)

Wakatüwhenua (OTS-125-13)

### 2.3 STATUTORY AREAS

Mount Tamahunga (Omaha Ecological Area) (OTS-125-11)

Motu Hāwere (OTS-125-12)

Ngāroto Lakes (OTS-125-19)

Tohitohi o Reipae (OTS-125-20)

Waiwerawera (OTS-125-21)

Pohuehue Scenic Reserve (OTS-125-22)

Kawau Island Historic Reserve (OTS-125-23)

Coastal Statutory Acknowledgement Area (OTS-125-06)

Höteo River (OTS-125-15)

Pühoi River (OTS-125-14)

Päkiri River (OTS-125-16)

Poutawa Stream (OTS-125-17)

Matakana River (OTS-125-18)

### 2.4 CULTURAL REDRESS PROPERTIES

Mount Tamahunga summit site (OTS-125-07)

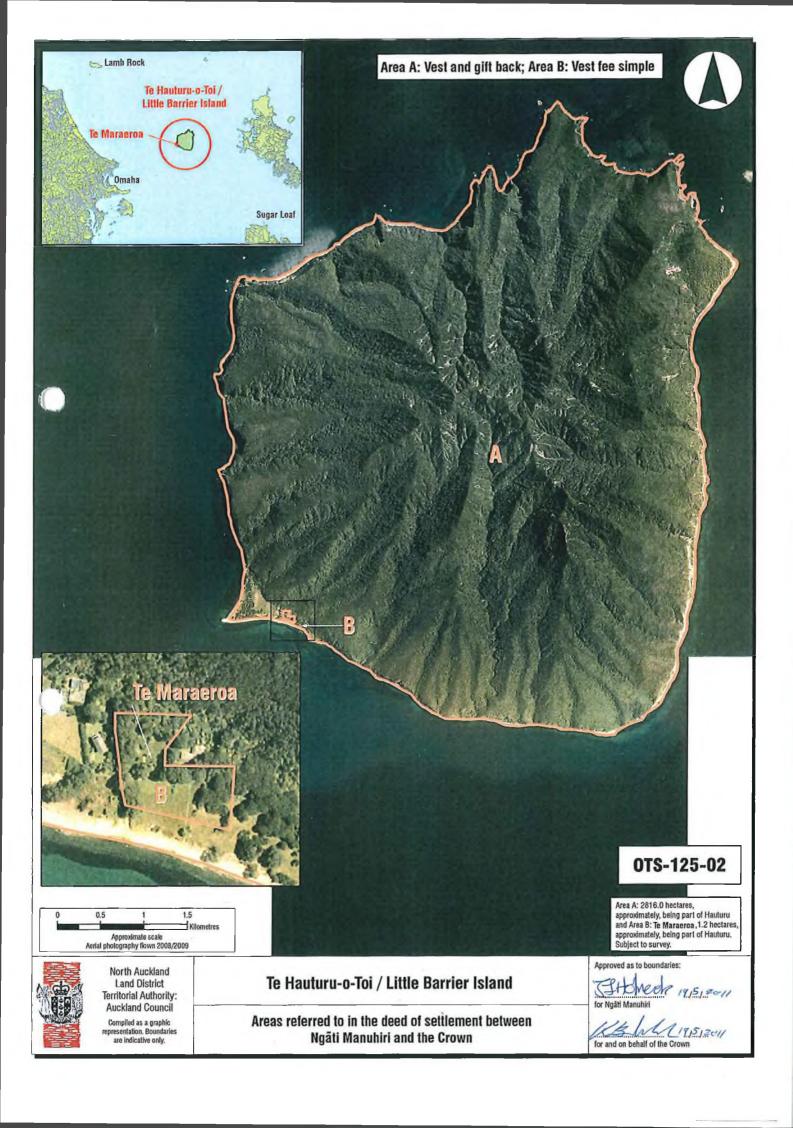
Leigh Recreation Reserve site (OTS-125-05)

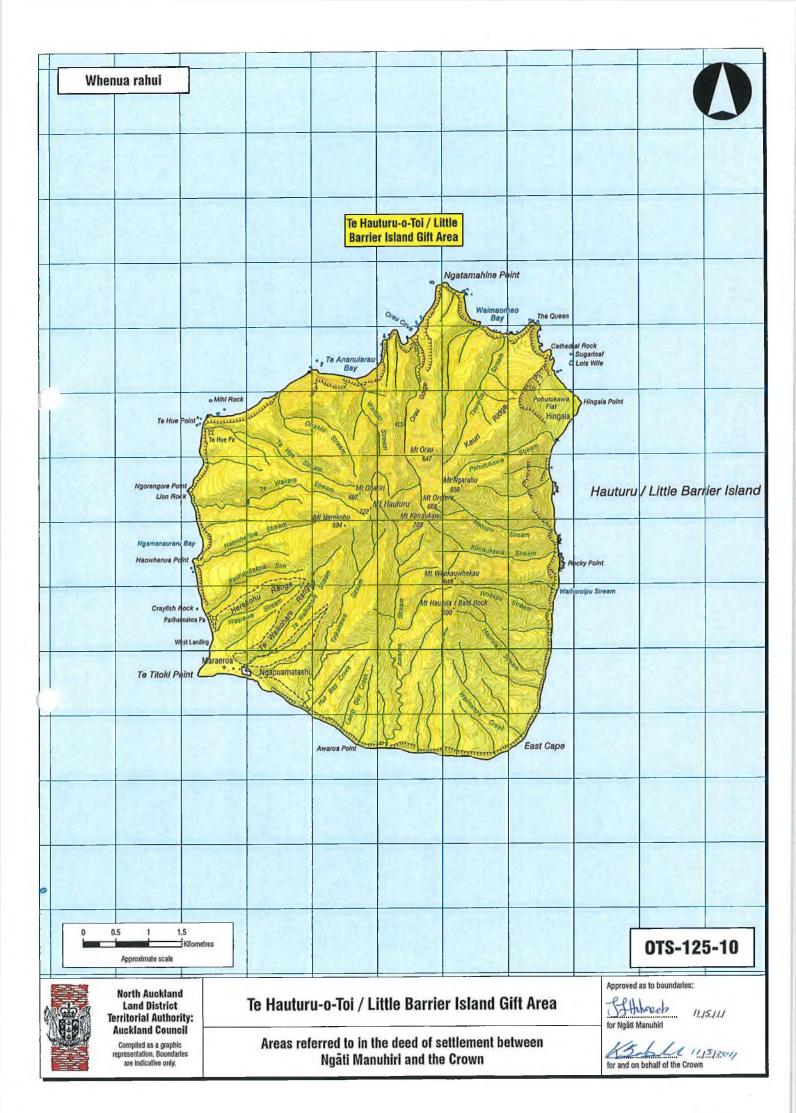
Pākiri Domain Recreation Reserve site (OTS-125-01)

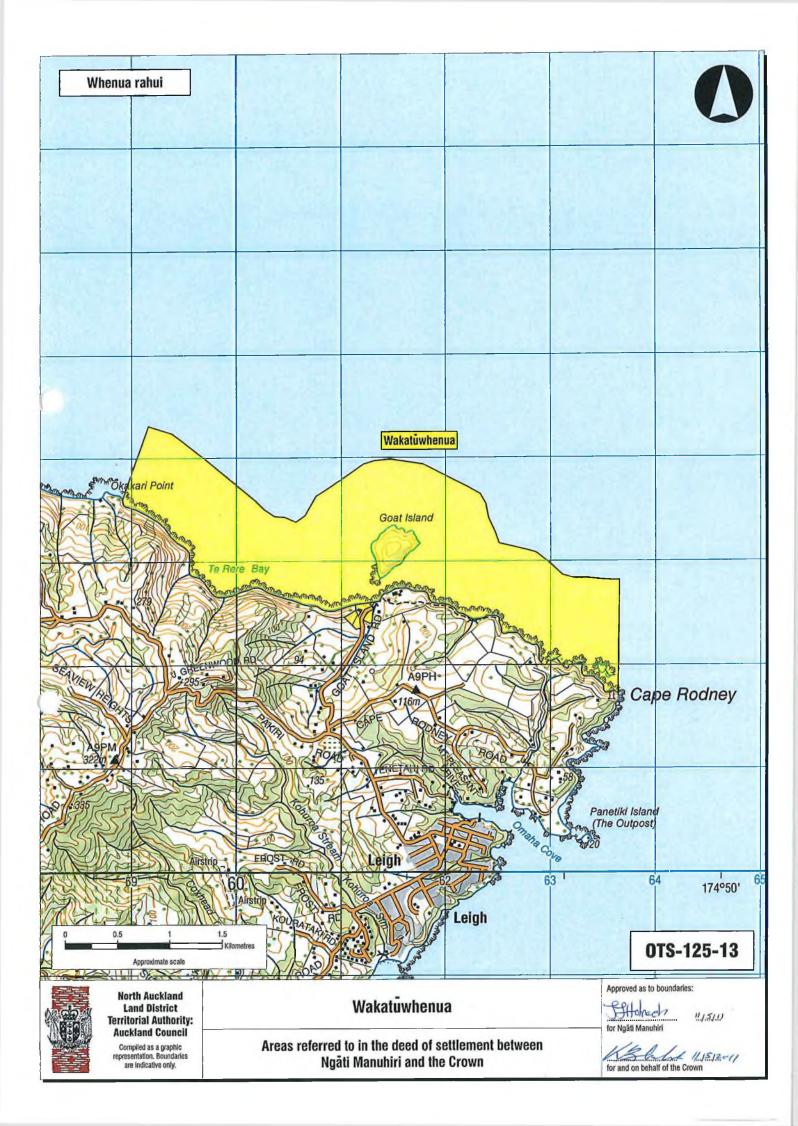
Pākiri Block Conservation Area (OTS-125-04)

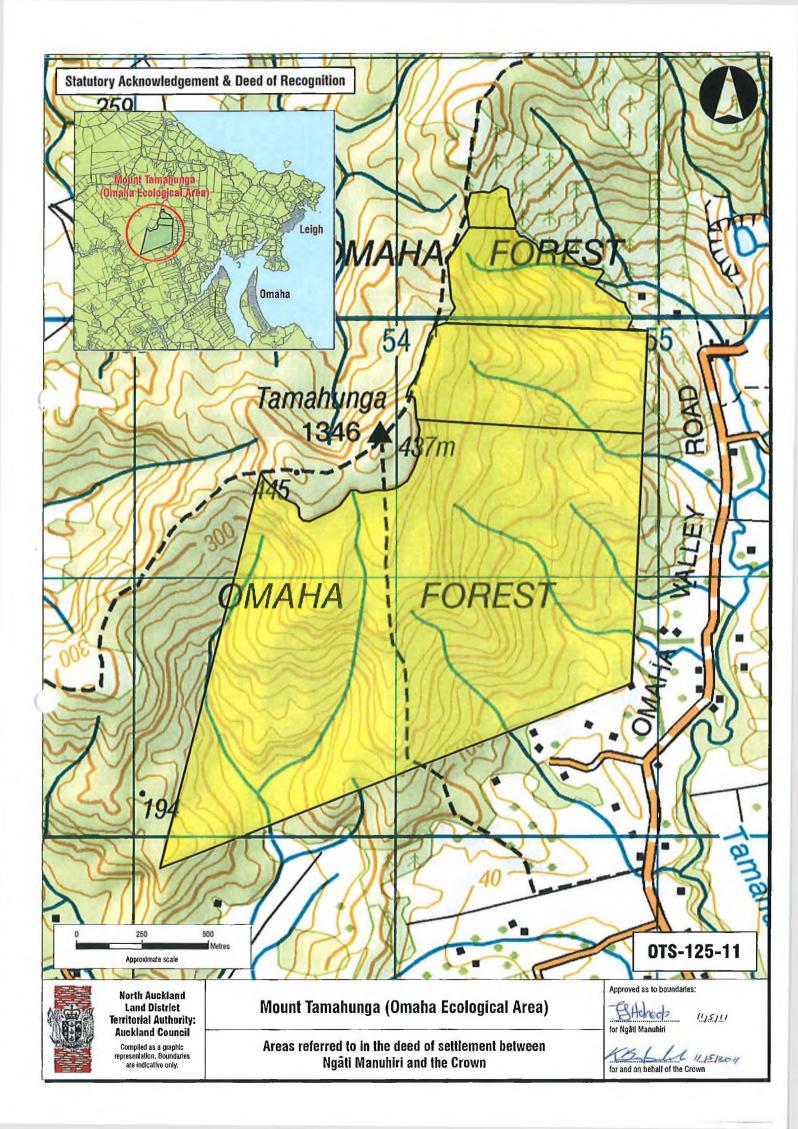
Pākiri Riverbed site (OTS-125-08)

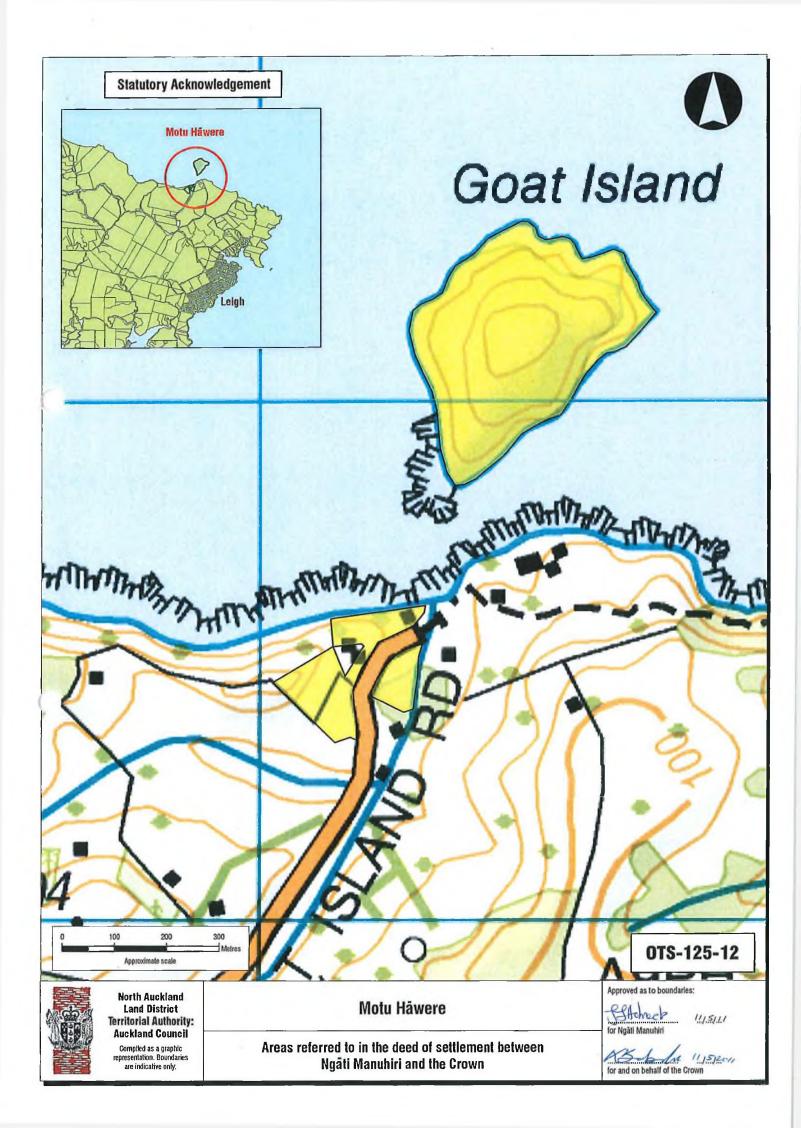
Te Maraeroa (Area B, OTS-125-02)



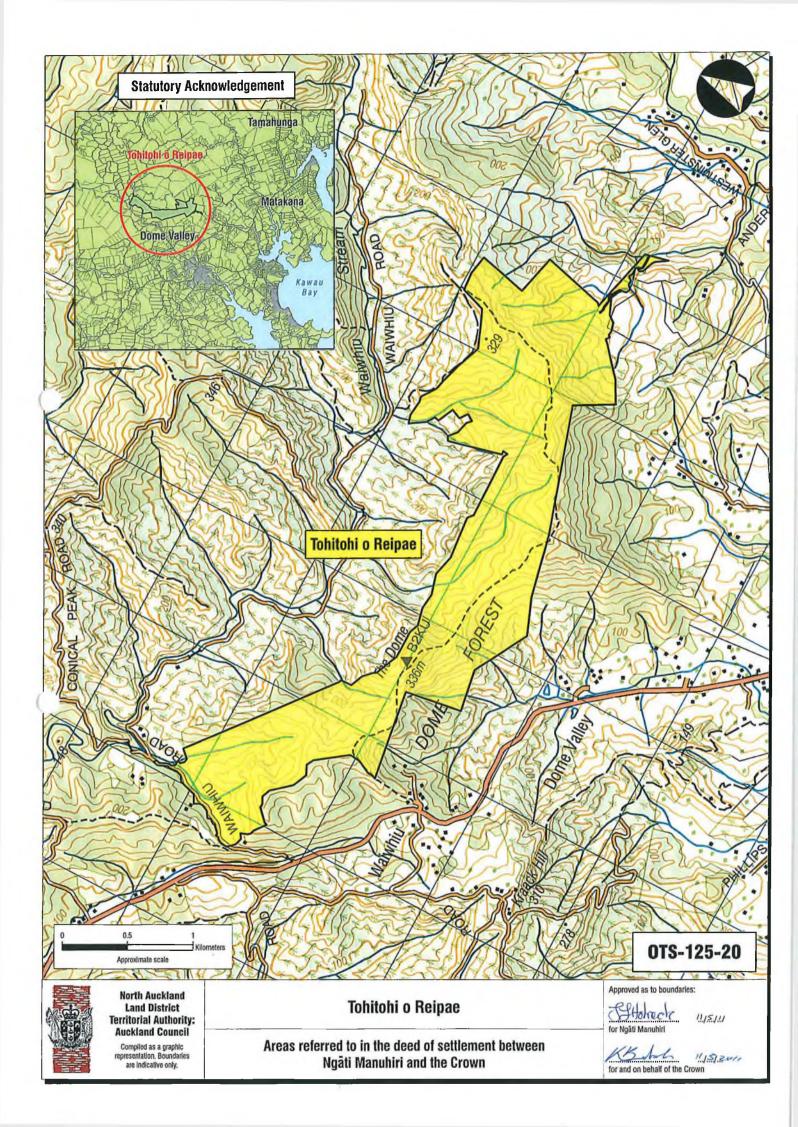


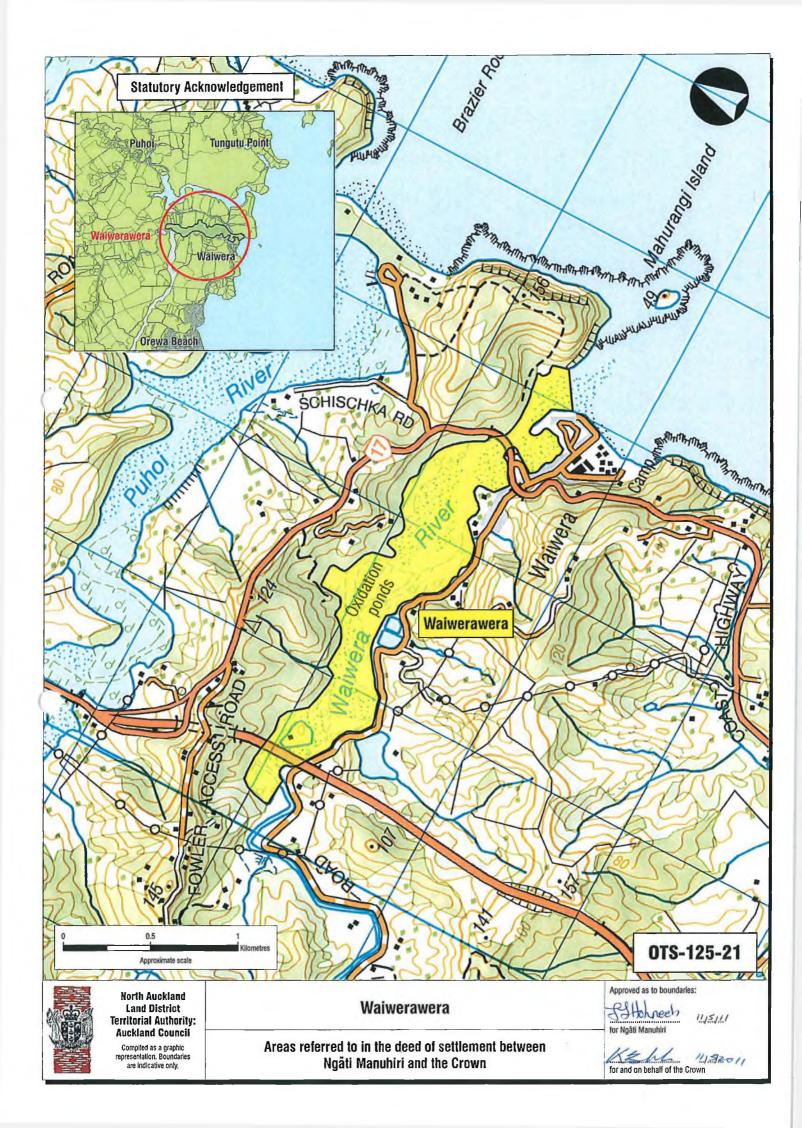


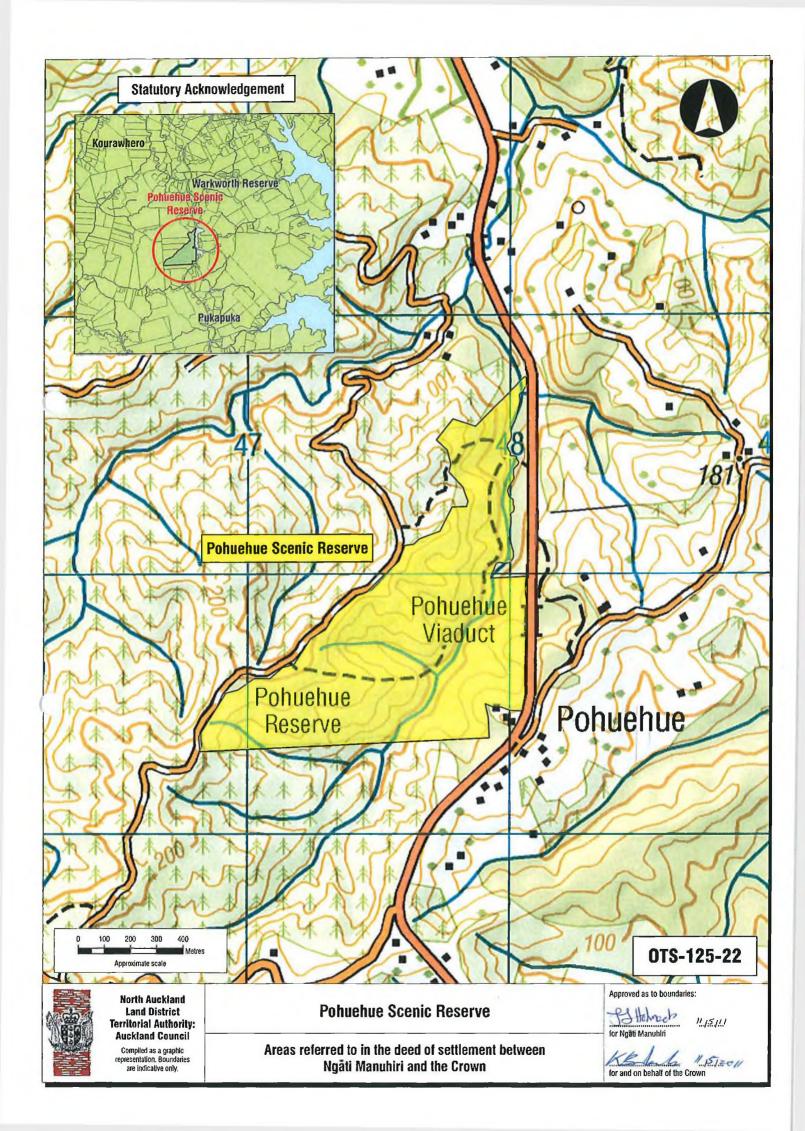


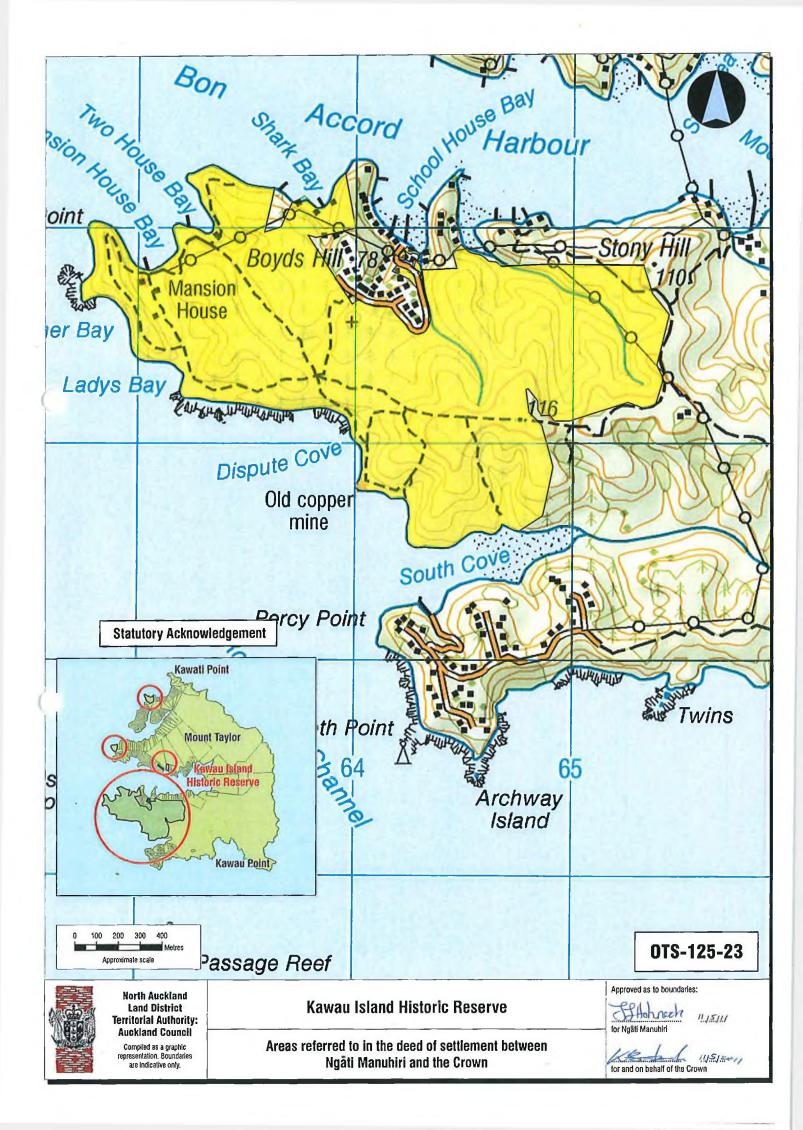




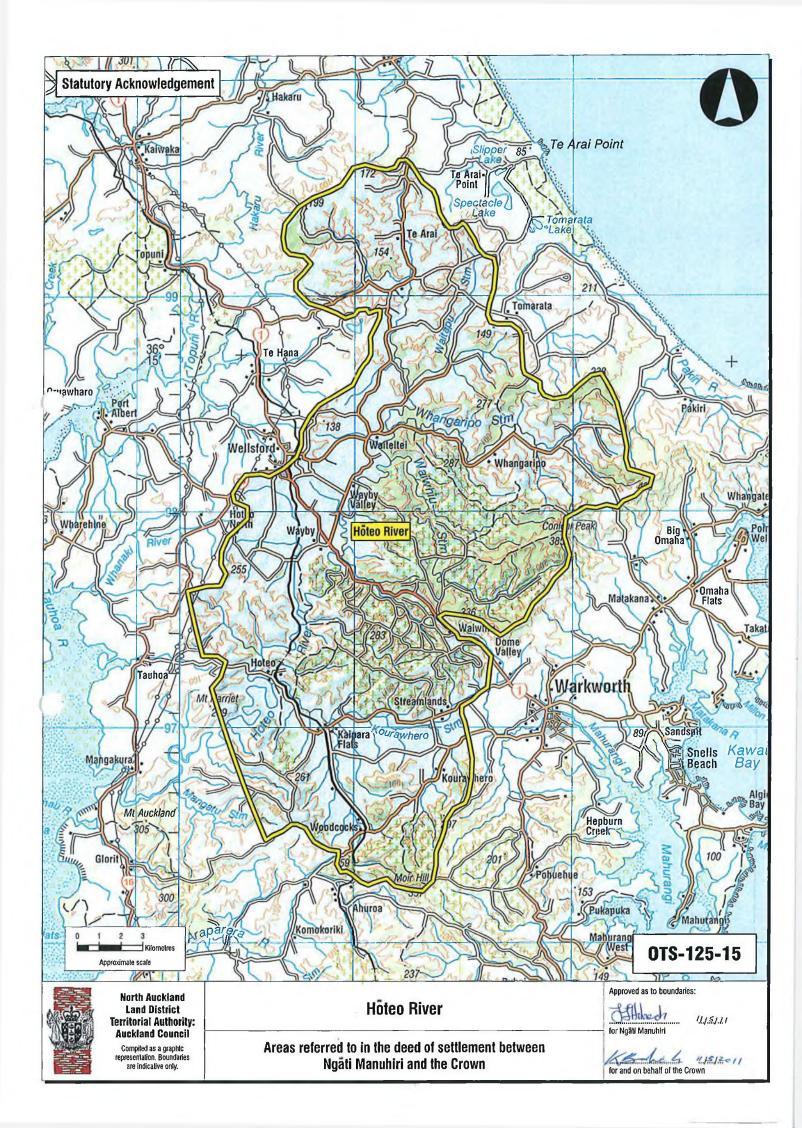


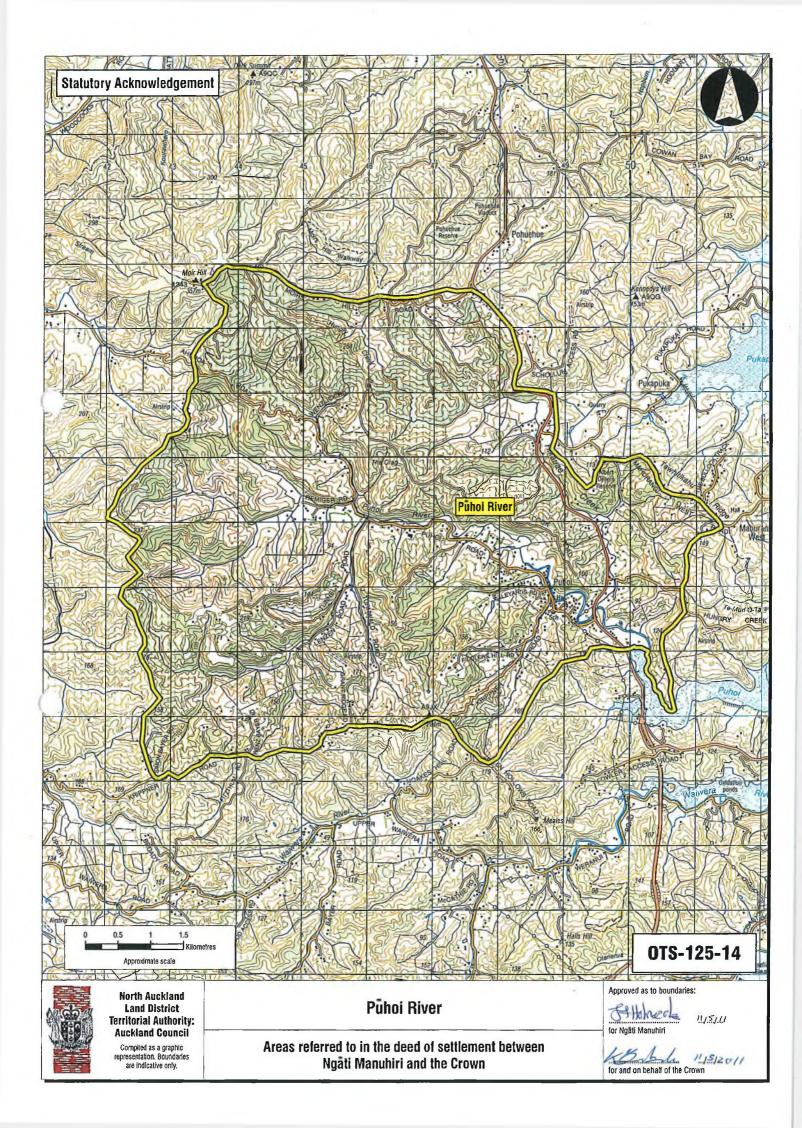


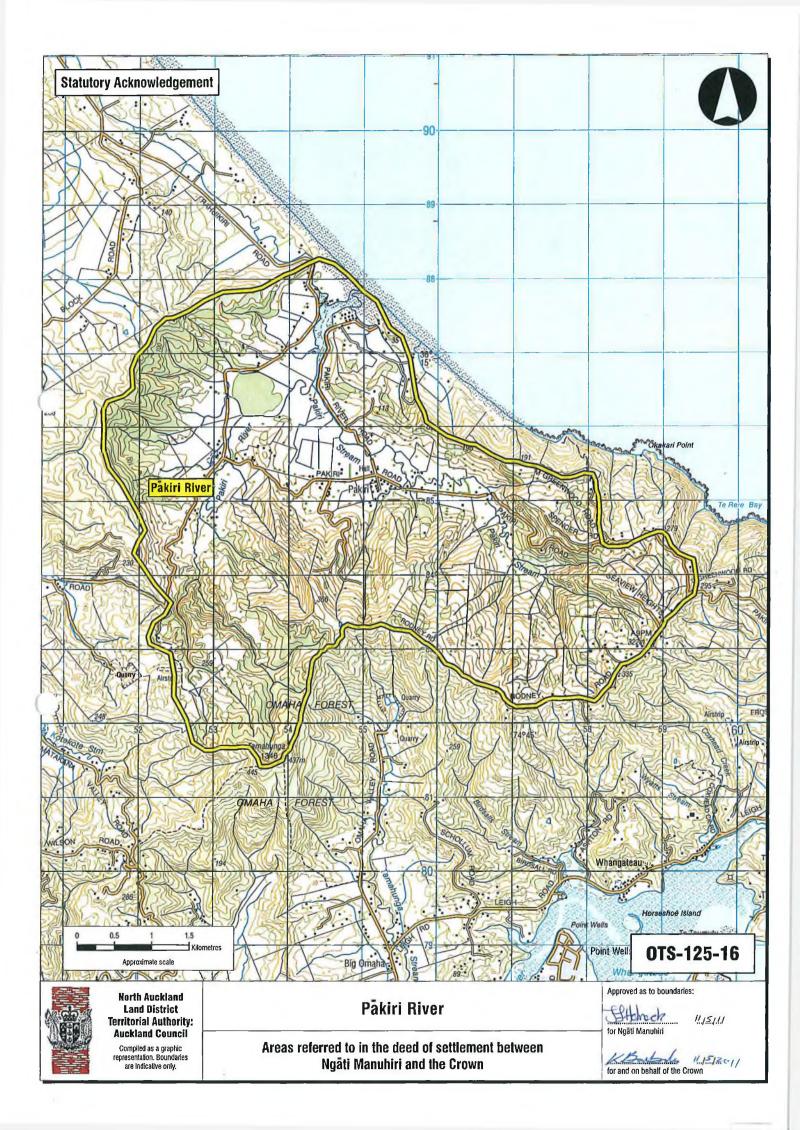


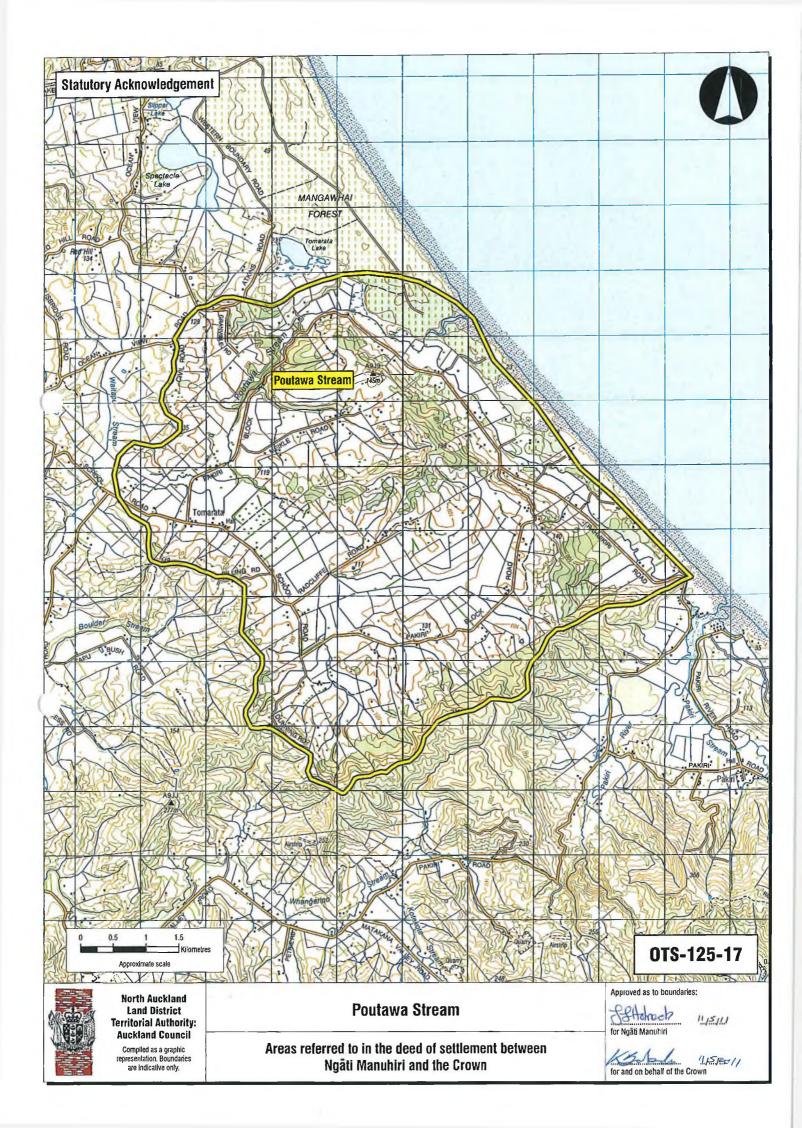


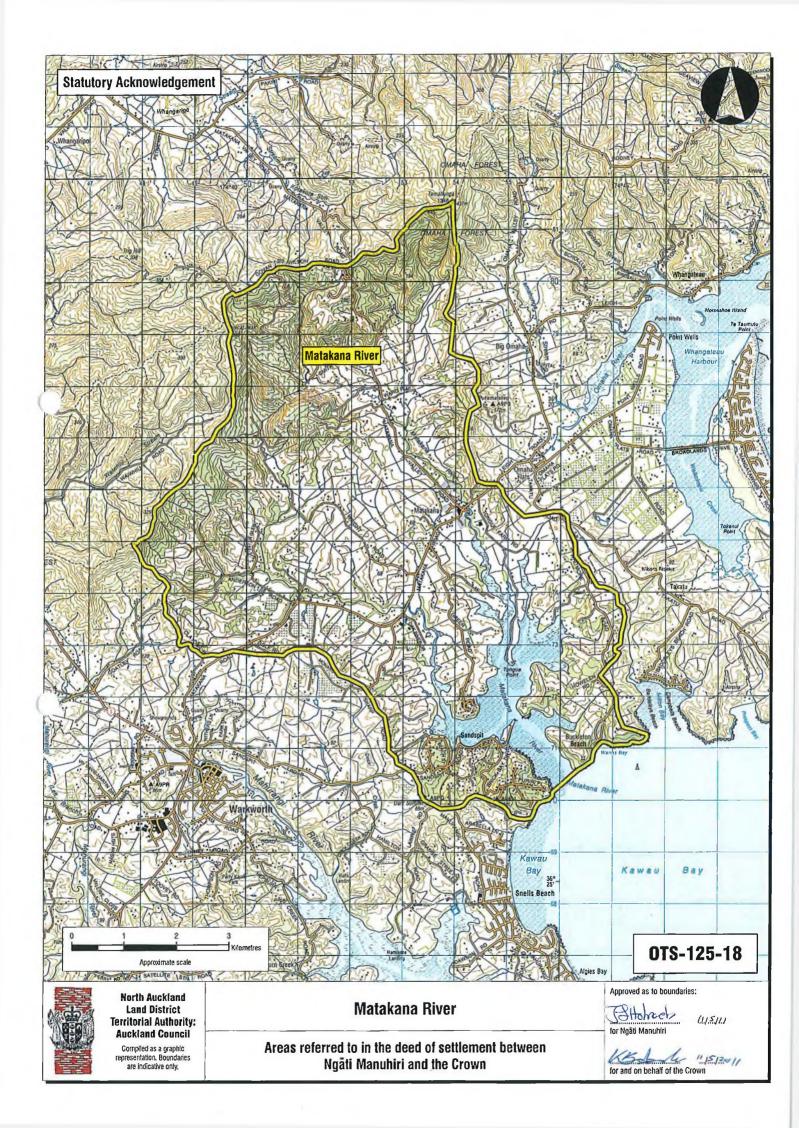


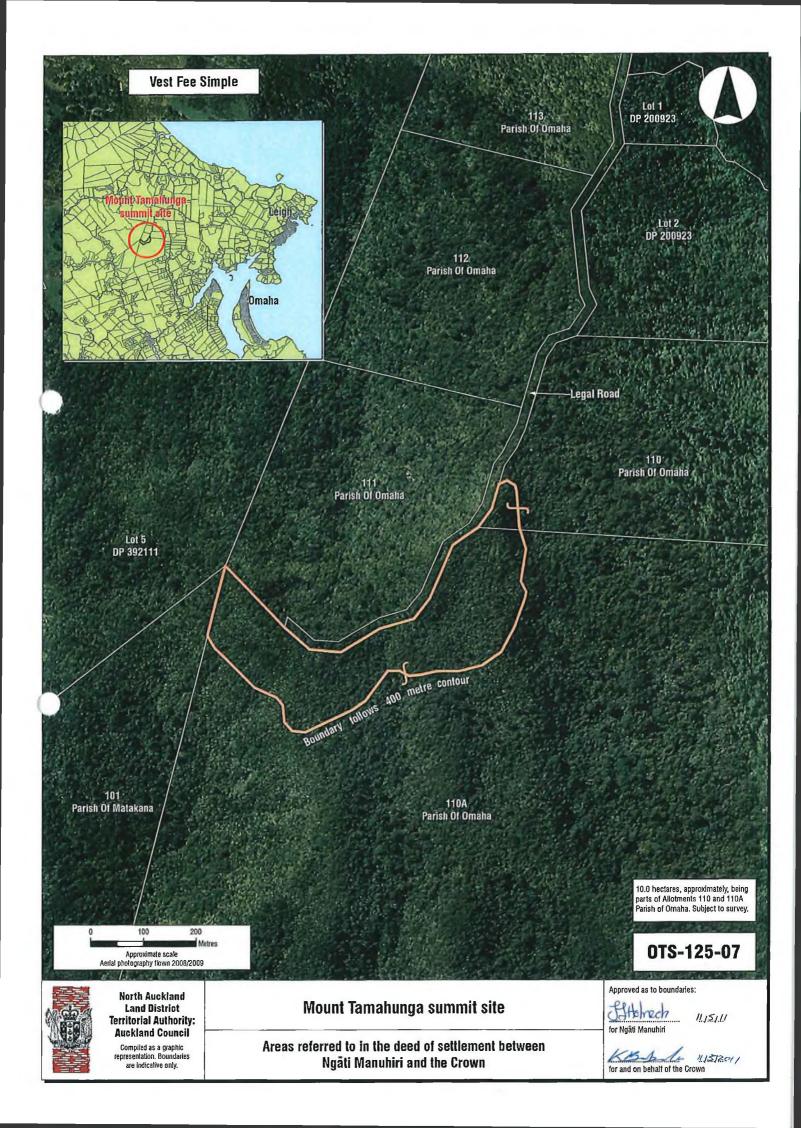


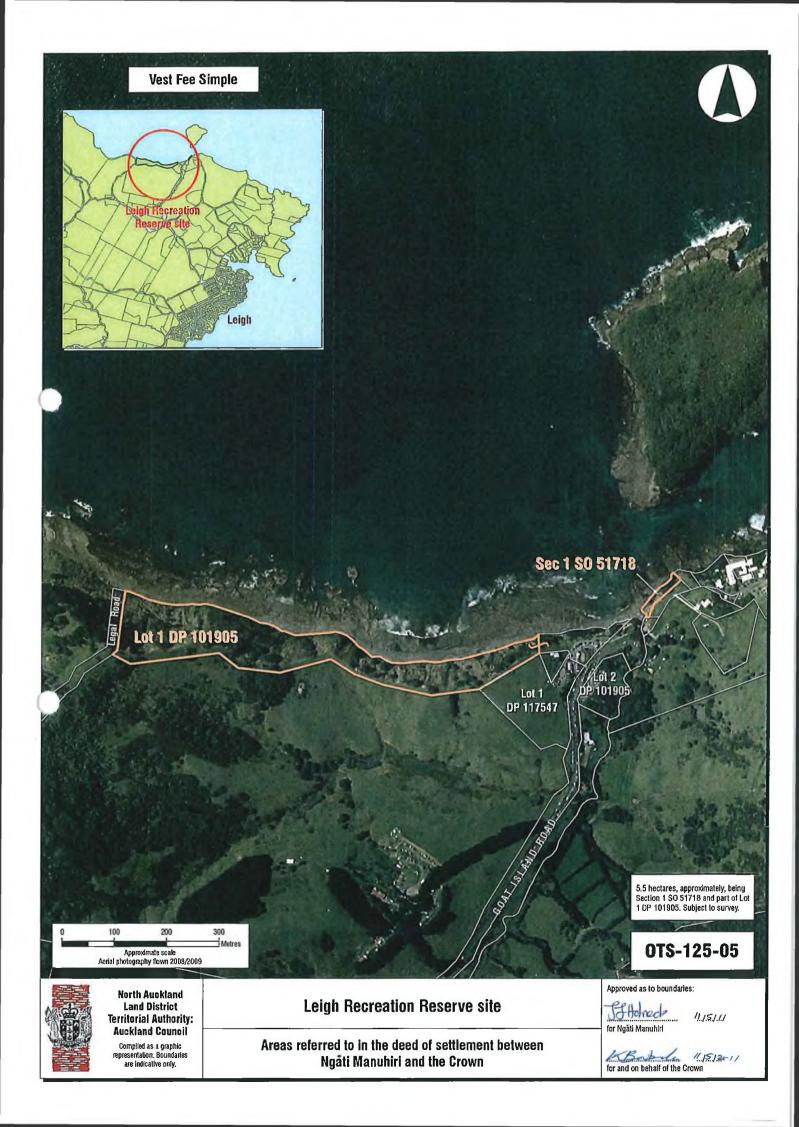


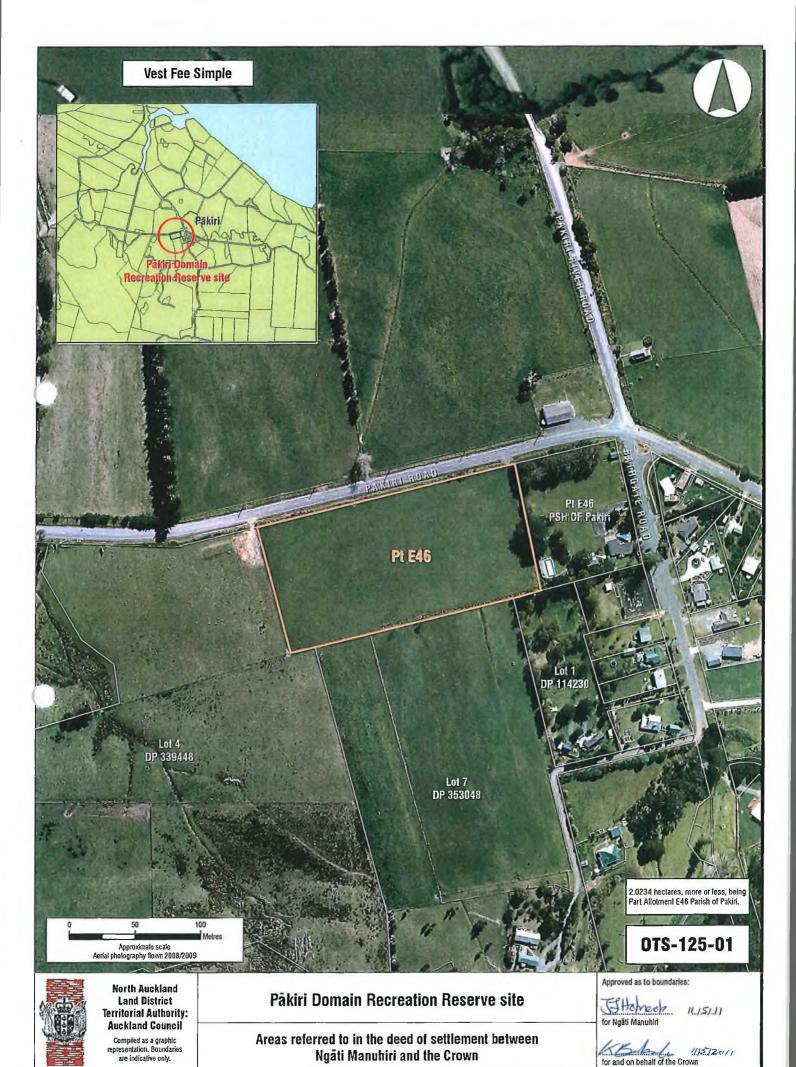










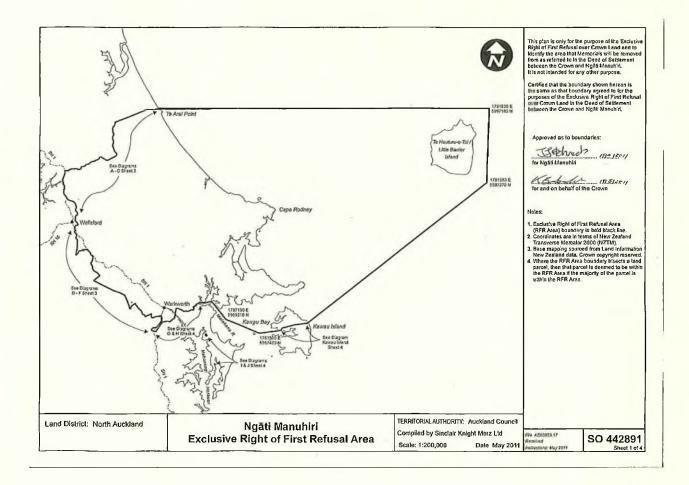


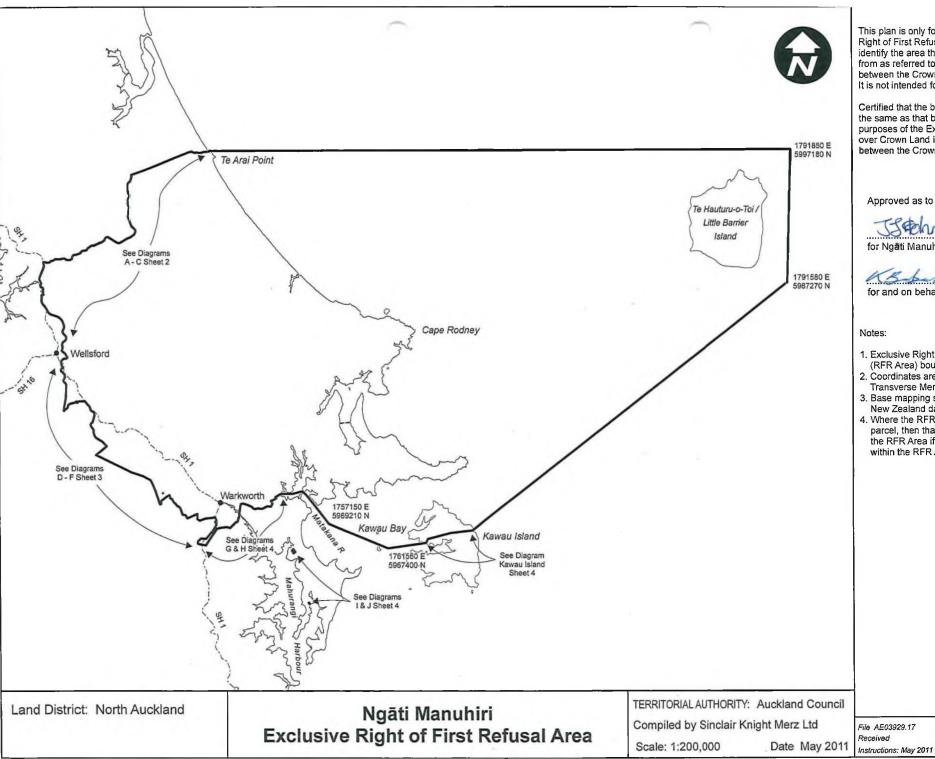




### 3: RFR LAND

## 3 RFR LAND





This plan is only for the purpose of the Exclusive Right of First Refusal over Crown Land and to identify the area that Memorials will be removed from as referred to in the Deed of Settlement between the Crown and Ngāti Manuhiri. It is not intended for any other purpose.

Certified that the boundary shown hereon is the same as that boundary agreed to for the purposes of the Exclusive Right of First Refusal over Crown Land in the Deed of Settlement between the Crown and Ngati Manuhiri.

Approved as to boundaries:

for and on behalf of the Crown

- 1. Exclusive Right of First Refusal Area (RFR Area) boundary is bold black line.
- 2. Coordinates are in terms of New Zealand Transverse Mercator 2000 (NZTM).
- 3. Base mapping sourced from Land Information New Zealand data. Crown copyright reserved.
- 4. Where the RFR Area boundary bisects a land parcel, then that parcel is deemed to be within the RFR Area if the majority of the parcel is within the RFR Area.

File AE03929.17

SO 442891 Sheet 1 of 4

