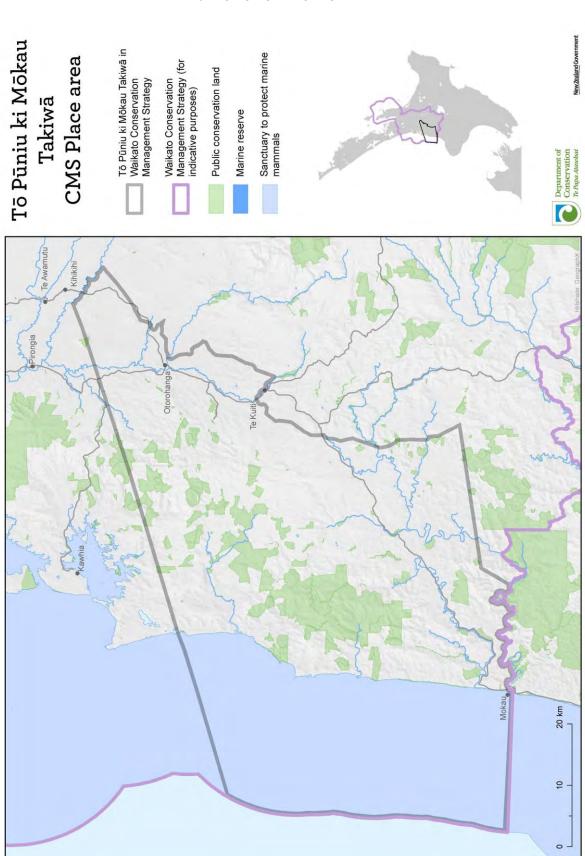


2: DEED PLANS



3. TŌ PŪNIU KI MŌKAU TAKIWĀ



3: TŌ PŪNIU KI MŌKAU TAKIWĀ

4. AREAS COVERED BY RAUMAIROA: NATURAL RESOURCES REDRESS

4: AREAS COVERED BY RAUMAIROA: NATURAL RESOURCES REDRESS



IZ009600.14 Service Layer Credits: Sources: Esri, HERE, Garmin, Intermap, increment P Corp., GEBCO, USGS, FAO, NPS, NRCAN, GeoBase, IGN,

5. SCHOOL HOUSE SITE DIAGRAMS

5: SCHOOL HOUSE SITE DIAGRAMS

5.1 ARIA SCHOOL HOUSE SITE

5: SCHOOL HOUSE SITE DIAGRAMS

ARIA SCHOOL HOUSE SITE



5: SCHOOL HOUSE SITE DIAGRAMS

5.2 KORAKONUI SCHOOL HOUSE SITE

5: SCHOOL HOUSE SITE DIAGRAMS

KORAKONUI SCHOOL HOUSE SITE

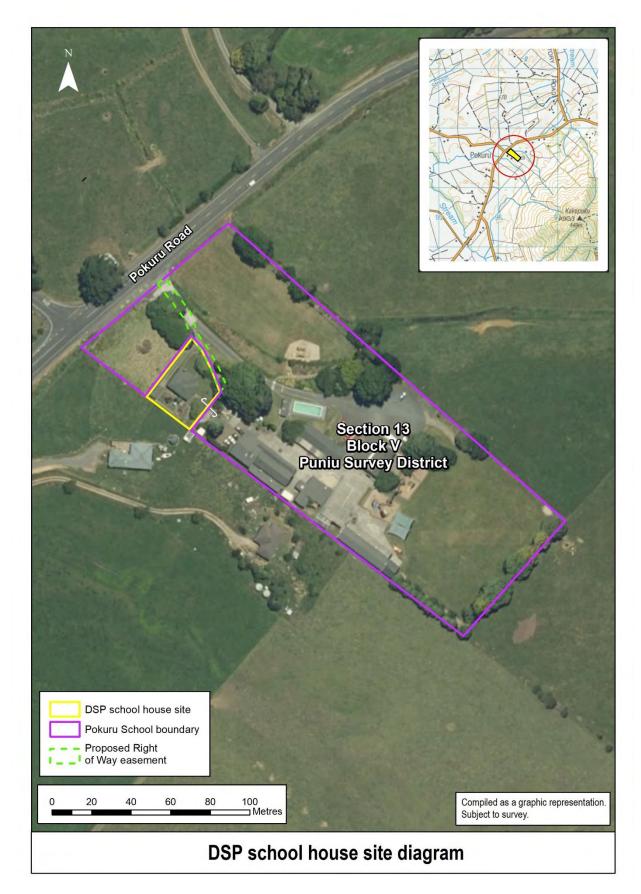


5: SCHOOL HOUSE SITE DIAGRAMS

5.3 POKURU SCHOOL HOUSE SITE

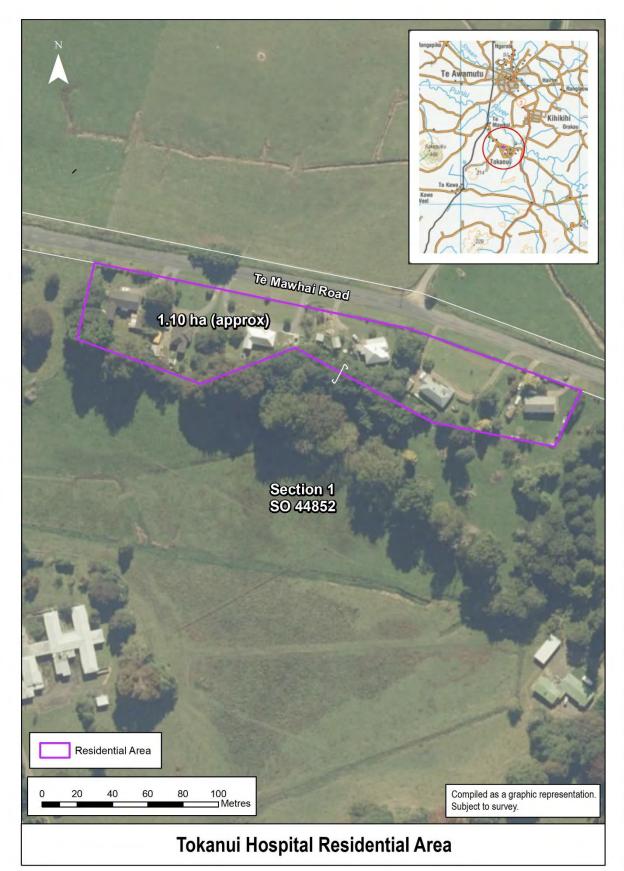
5: SCHOOL HOUSE SITE DIAGRAMS

POKURU SCHOOL HOUSE SITE



6. TOKANUI HOSPITAL RESIDENTIAL AREA DIAGRAM

6: TOKANUI HOSPITAL RESIDENTIAL AREA DIAGRAM

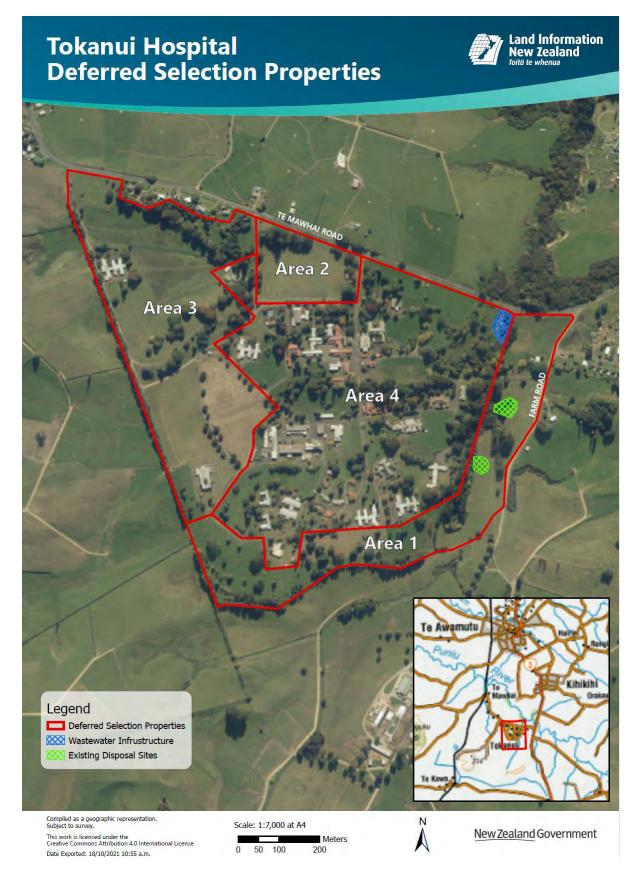


TOKANUI HOSPITAL RESIDENTIAL AREA DIAGRAM

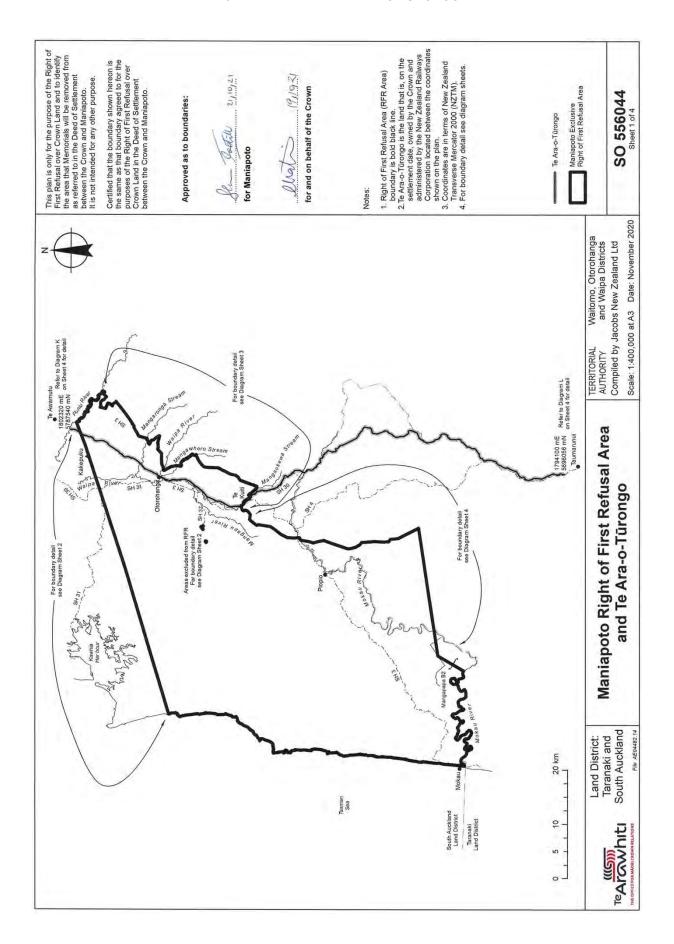
7. MAP OF TOKANUI HOSPITAL DEFERRED SELECTION PROPERTIES

7: MAP OF TOKANUI HOSPITAL DEFERRED SELECTION PROPERTIES

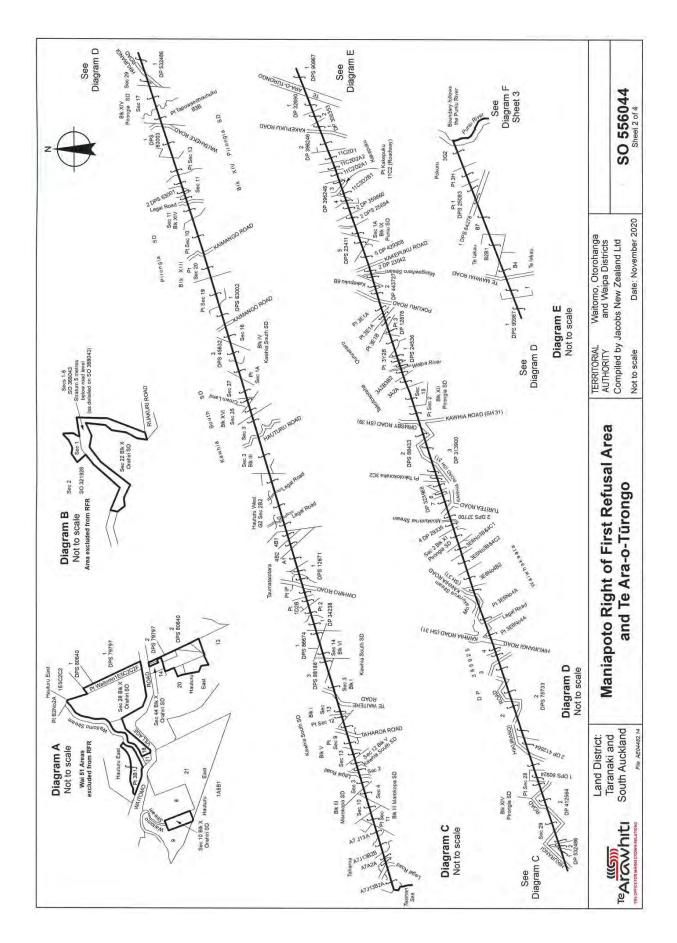
MAP OF TOKANUI HOSPITAL DEFERRED SELECTION PROPERTIES



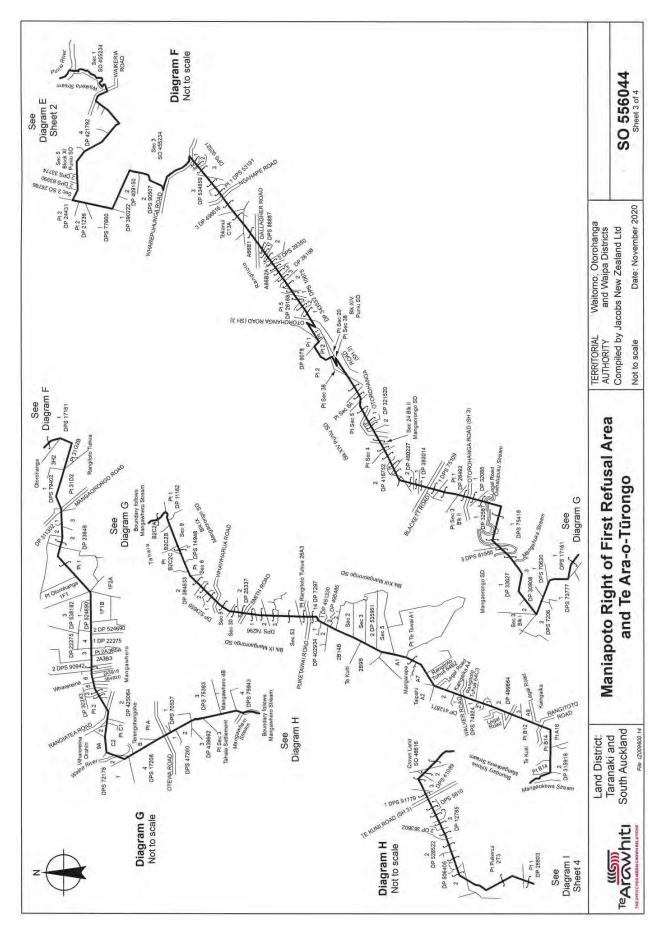
8. RFR AREA AND TE ARA-O-TŪRONGO



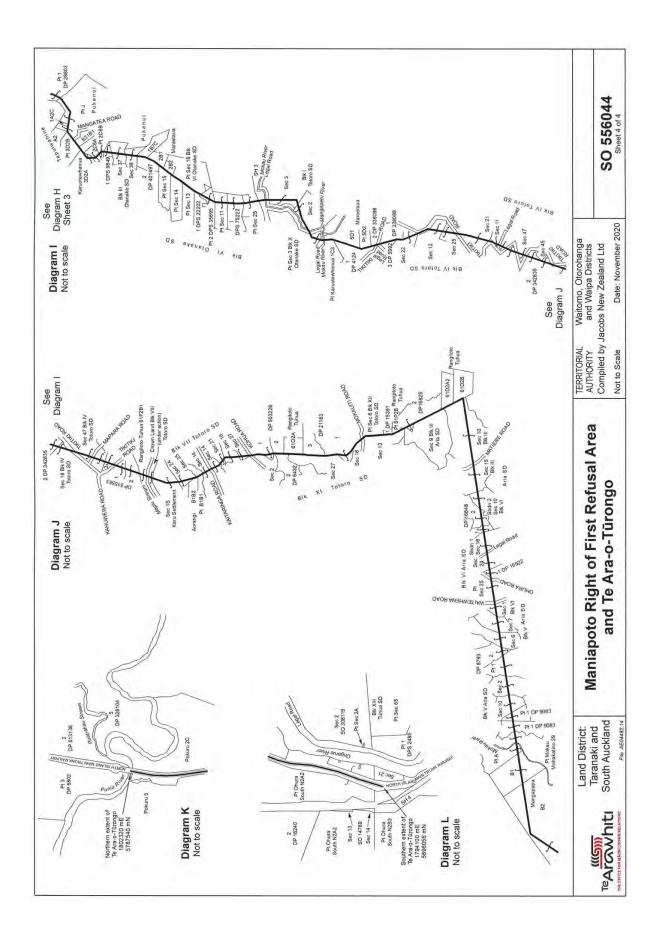
8: RFR AREA AND TE ARA-O-TŪRONGO



8: RFR AREA AND TE ARA-O-TŪRONGO



8: RFR AREA AND TE ARA-O-TŪRONGO



9. RFR LAND

| Land Holding Agency | Kāinga Ora–Homes and Communities | |
|------------------------------|----------------------------------|--------------------------------------------------------------------------------------------------------------------------------------------------------|
| Property Name/ Identifier | Location | Legal Description |
| HSS0028379 | Otorohanga | South Auckland Land District - Otorohanga District 0.0804 hectares, more or less, being Lot 17 DP 19834. All record of title SA8D/919 for the |
| | | fee simple estate. |
| TUS0006837 TUS0006838 | Otorohanga | South Auckland Land District - Otorohanga District |
| | | 0.1000 hectares, more or less, being Lot 2 DPS 35637. All record of title SA32C/894 for the fee simple estate. |
| TUS0007002 TUS0007003 | Otorohanga | South Auckland Land District - Otorohanga District |
| | | 0.1113 hectares, more or less, being Lot 3 DP 9243. All record of title SA380/27 for the fee simple estate. |
| HSS0028932 | Otorohanga | South Auckland Land District - Otorohanga District |
| | | 0.0709 hectares, more or less, being Lot 1 DP 420716. All record of title 478832 for the fee simple estate. |
| HSS0028934 | Otorohanga | South Auckland Land District - Otorohanga District |
| | | 0.0495 hectares, more or less, being Lot 2 DP 420716. All record of title 478833 for the fee simple estate. |
| HSS0028940 | Otorohanga | South Auckland Land District - Otorohanga District |
| | | 0.0974 hectares, more or less, being Lot 10 DPS 1026. All record of title SA61C/904 for the fee simple estate. |
| HSS0029040 | Otorohanga | South Auckland Land District - Otorohanga District |
| | | 0.0784 hectares, more or less, being Lot 5 DPS 1278. All record of title SA60C/667 for the fee simple estate. |

Kāinga Ora - Homes and Communities Properties

| Property Name/ Identifier | Location | Legal Description |
|------------------------------|------------|-----------------------------------------------------------------------------------------------------------------------------------------|
| HSS0029041 | Otorohanga | South Auckland Land District - Otorohanga District |
| | | 0.0796 hectares, more or less, being Lot 6 DPS 1278 and Lot 2 DPS 21573. All record of title SA29A/844 for the fee simple estate. |
| HSS0029394 | Otorohanga | South Auckland Land District - Otorohanga District |
| | | 0.1421 hectares, more or less, being Lot 1 DPS 78858. All record of title SA62C/552 for the fee simple estate. |
| HSS0029641 | Otorohanga | South Auckland Land District - Otorohanga District |
| | | 0.1012 hectares, more or less, being Lot 5 DPS 3233. All record of title SA60D/25 for the fee simple estate. |
| HSS0029642 | Otorohanga | South Auckland Land District - Otorohanga District |
| | | 0.1009 hectares, more or less, being Lot 7 DPS 3233. All record of title SA61C/533 for the fee simple estate. |
| HSS0029719 | Otorohanga | South Auckland Land District - Otorohanga District |
| | | 0.1098 hectares, more or less, being Lot 2 DPS 7810. All record of title SA29A/3 for the fee simple estate. |
| HSS0029773 | Otorohanga | South Auckland Land District - Otorohanga District |
| | | 0.1012 hectares, more or less, being Lot 8 DPS 6086. All record of title SA60C/535 for the fee simple estate. |
| HSS0030231 | Otorohanga | South Auckland Land District - Otorohanga District |
| | | 0.1009 hectares, more or less, being Lot 7 DPS 6086. All record of title SA60C/112 for the fee simple estate. |
| HSS0030250 | Otorohanga | South Auckland Land District - Otorohanga District |
| | | 0.0835 hectares, more or less, being Lot 3 DPS 516. All record of title SA60B/891 for the fee simple estate. |

| Property Name/ Identifier | Location | Legal Description |
|------------------------------|------------|--------------------------------------------------------------------------------------------------------------------------------------|
| HSS0030256 | Otorohanga | South Auckland Land District - Otorohanga District |
| | | 0.0726 hectares, more or less, being Lot 6 DPS 16082. Part <i>Gazette</i> notice H042389 (<i>Gazette</i> 1975, p 1340). |
| HSS0030317 | Otorohanga | South Auckland Land District - Otorohanga District |
| | | 0.0726 hectares, more or less, being Lot 5 DPS 16082. Part <i>Gazette</i> notice H042389 (<i>Gazette</i> 1975, p 1340. |
| TUS0007367 TUS0007368 | Otorohanga | South Auckland Land District - Otorohanga District |
| | | 0.1013 hectares, more or less, being Lot 1 DPS 27430. All record of title SA25B/875 for the fee simple estate. |
| HSS0030692 | Otorohanga | South Auckland Land District - Otorohanga District |
| | | 0.0610 hectares, more or less, being Lot 3 DPS 27430. All record of title SA25B/877 for the fee simple estate. |
| HSS0030818 | Otorohanga | South Auckland Land District - Otorohanga District |
| | | 0.0644 hectares, more or less, being Lot 7 DPS 27430. All record of title SA25B/880 for the fee simple estate. |
| HSS0030913 | Otorohanga | South Auckland Land District - Otorohanga District |
| | | 0.0663 hectares, more or less, being Lot 8 DPS 27430. All record of title SA25B/881 for the fee simple estate. |
| HSS0034282 | Otorohanga | South Auckland Land District - Otorohanga District |
| | | 0.1027 hectares, more or less, being Part Lot 12 and Lot 13 DP 33307. All record of title SA1473/81 for the fee simple estate. |
| HSS0034363 | Otorohanga | South Auckland Land District - Otorohanga District |
| | | 0.0809 hectares, more or less, being Lot 18 DP 35204. All record of title SA903/33 for the fee simple estate. |

| Property Name/ Identifier | Location | Legal Description |
|------------------------------|------------|-----------------------------------------------------------------------------------------------------------------------------|
| TUS0008400 TUS0008401 | Otorohanga | South Auckland Land District - Otorohanga District |
| | | 0.0747 hectares, more or less, being Lot 3 DPS 24349. All record of title 161762 for the fee simple estate. |
| HSS0036108 | Otorohanga | South Auckland Land District - Otorohanga District |
| | | 0.0600 hectares, more or less, being Lot 5 DP 420716. All record of title 478836 for the fee simple estate. |
| HSS0036109 | Otorohanga | South Auckland Land District - Otorohanga District |
| | | 0.0518 hectares, more or less, being Lot 4 DPS 420716. All record of title 478835 for the fee simple estate. |
| TUS0007610 TUS0007611 | Otorohanga | South Auckland Land District - Otorohanga District |
| | | 0.0770 hectares, more or less, being Lot 2 DPS 53934. All record of title SA45A/493 for the fee simple estate. |
| TUS0007612 TUS0007613 | Otorohanga | South Auckland Land District - Otorohanga District |
| | | 0.0756 hectares, more or less, being Lot 1 DPS 53934. All record of title SA45A/492 for the fee simple estate. |
| HSS0028256 | Te Kuiti | South Auckland Land District - Waitomo District |
| | | 0.1019 hectares, more or less, being Lots 2 and 5 DPS 34095. All record of title SA30C/259 for the fee simple estate. |
| HSS0028267 | Te Kuiti | South Auckland Land District - Waitomo District |
| | | 0.1446 hectares, more or less, being Lots 3 and 5 DPS 34095. All record of title SA30C/260 for the fee simple estate. |
| HSS0028323 | Te Kuiti | South Auckland Land District - Waitomo District |
| | | 0.0809 hectares, more or less, being Lot 19 DPS 14109. All record of title SA11D/1045 for the fee simple estate. |

| Property Name/ Identifier | Location | Legal Description |
|------------------------------|----------|--------------------------------------------------------------------------------------------------------------------|
| TUS0006752 | Te Kuiti | South Auckland Land District - Waitomo District |
| TUS0006753 | | 0.1042 hectares, more or less, being Lot 4 DPS 785. All record of title SA8D/1439 for the fee simple estate. |
| TUS0006780 | Te Kuiti | South Auckland Land District - Waitomo District |
| | | 0.0529 hectares, more or less, being Lot 2 DPS 8562. All record of title SA9C/418 for the fee simple estate. |
| HSS0028358 | Te Kuiti | South Auckland Land District - Waitomo District |
| | | 0.0620 hectares, more or less, being Lot 10 DPS 679. All record of title SA9B/172 for the fee simple estate. |
| HSS0028359 | Te Kuiti | South Auckland Land District - Waitomo District |
| | | 0.0597 hectares, more or less, being Lot 14 DPS 679. All record of title SA9B/176 for the fee simple estate. |
| HSS0028360 | Te Kuiti | South Auckland Land District - Waitomo District |
| | | 0.0592 hectares, more or less, being Lot 16 DPS 679. All record of title SA9B/178 for the fee simple estate. |
| HSS0028361 | Te Kuiti | South Auckland Land District - Waitomo District |
| | | 0.0799 hectares, more or less, being Lot 18 DPS 679. All record of title SA9B/180 for the fee simple estate. |
| TUS0006781 | Te Kuiti | South Auckland Land District - Waitomo District |
| TUS0006782 | | 0.0954 hectares, more or less, being Lot 21 DPS 679. All record of title SA9B/182 for the fee simple estate. |
| HSS0028393 | Te Kuiti | South Auckland Land District - Waitomo District |
| | | 0.0610 hectares, more or less, being Lot 32 DPS 308. All record of title SA8A/597 for the fee simple. |

| Property Name/ Identifier | Location | Legal Description |
|------------------------------|----------|------------------------------------------------------------------------------------------------------------------------------------------------------|
| TUS0006835 | Te Kuiti | South Auckland Land District - Waitomo District |
| TUS0006836 | | 0.0931 hectares, more or less, being Lot 30 DPS 308. All record of title SA8A/595 for the fee simple estate. |
| HSS0028395 | Te Kuiti | South Auckland Land District - Waitomo District |
| | | 0.0784 hectares, more or less, being Lot 28 DPS 306. All record of title SA8A/594 for the fee simple estate. |
| TUD0001992 | Te Kuiti | South Auckland Land District - Waitomo District |
| TUS0006978 | | 0.0967 hectares, more or less, being Lot 6 DPS 18786. All record of title SA21B/1484 for the fee simple estate. |
| HSS0028484 | Te Kuiti | South Auckland Land District - Waitomo District |
| | | 0.1104 hectares, more or less, being Lot 5 DPS 18786. All record of title SA21B/1483 for the fee simple estate. |
| TUS0006999 | Te Kuiti | South Auckland Land District - Waitomo District |
| | | 0.0524 hectares, more or less, being Lot 9B DPS 5243. All record of title SA9B/129 for the fee simple estate. |
| TUS0006998 | Te Kuiti | South Auckland Land District - Waitomo District |
| | | 0.0463 hectares, more or less, being Lot 9A DPS 5243. All record of title SA9B/128 for the fee simple estate. |
| HSS0028512 | Te Kuiti | South Auckland Land District - Waitomo District |
| | | 0.0615 hectares, more or less, being Lot 14 DPS 321. All record of title SA9B/122 for the fee simple estate. |
| HSS0028513 | Te Kuiti | South Auckland Land District - Waitomo District |
| | | 0.0609 hectares, more or less, being Lot 15 DPS 321. All record of title SA9B/123 for the fee simple estate. |
| HSS0028554 | Te Kuiti | South Auckland Land District - Waitomo District |
| | | 0.0708 hectares, more or less, being Allotment 13 Block XV Te Kuiti Maori Township. All record of title SA8D/984 for the fee simple estate. |

| Property Name/ Identifier | Location | Legal Description |
|------------------------------|----------|-----------------------------------------------------------------------------------------------------------------------------------------------------------------------------------------------------------|
| HSS0028699 | Te Kuiti | South Auckland Land District - Waitomo District 0.0809 hectares, more or less, being Allotment 5 Block XXII Te Kuiti Maori Township. All record of title SA8D/1238 for the fee simple estate. |
| TUS0007113 TUS0007114 | Te Kuiti | South Auckland Land District - Waitomo District 0.0935 hectares, more or less, being Lot 1 DP 388682. All record of title 354662 for the fee simple estate. |
| HSS0028754 | Te Kuiti | South Auckland Land District - Waitomo District 0.0860 hectares, more or less, being Lot 6 Block I DP 13682. All record of title SA60B/904 for the fee simple estate. |
| HSS0028914 | Te Kuiti | South Auckland Land District - Waitomo District 0.1034 hectares, more or less, being Part Lot 17 DPS 769. All record of title SA9A/874 for the fee simple estate. |
| HSS0028915 | Te Kuiti | South Auckland Land District - Waitomo District 0.1115 hectares, more or less, being Lot 18 DPS 769. All record of title SA9A/875 for the fee simple estate. |
| HSS0028917 | Te Kuiti | South Auckland Land District - Waitomo District 0.0822 hectares, more or less, being Lot 21 DPS 769. All record of title SA9A/878 for the fee simple estate. |
| HSS0028918 | Te Kuiti | South Auckland Land District - Waitomo District 0.0913 hectares, more or less, being Lot 2 DPS 769. All record of title SA9A/864 for the fee simple estate. |
| HSS0029275 | Te Kuiti | South Auckland Land District - Waitomo District 0.0890 hectares, more or less, being Lot 12 DPS 769. All record of title SA9A/872 for the fee simple estate. |
| HSS0029579 | Te Kuiti | South Auckland Land District - Waitomo District 0.1158 hectares, more or less, being Lot 4 DPS 6905. All record of title SA8A/549 for the fee simple estate. |

| Property Name/ Identifier | Location | Legal Description |
|------------------------------|----------|--------------------------------------------------------------------------------------------------------------------------------------------------------------------------|
| HSS0029580 | Te Kuiti | South Auckland Land District - Waitomo District 0.0870 hectares, more or less, being Lot 5 DPS 6905. All record of title SA8A/550 for the fee simple estate. |
| HSS0029878 | Te Kuiti | South Auckland Land District - Waitomo District 0.0607 hectares, more or less, being Lot 18 DPS 8650. All record of title SA60D/30 for the fee simple estate. |
| HSS0030181 | Te Kuiti | South Auckland Land District - Waitomo District 0.0759 hectares, more or less, being Lot 2 DPS 12722. All record of title SA24C/686 for the fee simple estate. |
| HSS0030416 | Te Kuiti | South Auckland Land District - Waitomo District 0.0708 hectares, more or less, being Lot 48 DPS 14338. All record of title SA60B/895 for the fee simple estate. |
| HSS0030417 | Te Kuiti | South Auckland Land District - Waitomo District 0.0880 hectares, more or less, being Lot 63 DPS 14338. All record of title SA62D/646 for the fee simple estate. |
| HSS0030465 | Te Kuiti | South Auckland Land District - Waitomo District 0.0747 hectares, more or less being Lot 1 DPS 20737. All record of title SA19A/488 for the fee simple estate. |
| HSS0030466 | Te Kuiti | South Auckland Land District - Waitomo District 0.0552 hectares, more or less, being Lot 3 DPS 20737. All record of title SA19A/490 for the fee simple estate. |
| HSS0030548 | Te Kuiti | South Auckland Land District - Waitomo District 0.0651 hectares, more or less, being Lot 6 DPS 22216. All record of title SA60B/897 for the fee simple estate. |
| HSS0030598 | Te Kuiti | South Auckland Land District - Waitomo District 0.0709 hectares, more or less, being Lot 12 DPS 23437. All record of title SA30C/176 for the fee simple estate. |

| Property Name/ Identifier | Location | Legal Description |
|------------------------------|----------|-----------------------------------------------------------------------------------------------------------------------------------------------------------------------------------------------------|
| HSS0030599 | Te Kuiti | South Auckland Land District - Waitomo District 0.0690 hectares, more or less, being Lot 13 DPS 23437. All record of title SA61C/530 for the fee simple estate. |
| HSS0030601 | Te Kuiti | South Auckland Land District - Waitomo District 0.1010 hectares, more or less, being Lot 14 DPS 23437. All record of title SA60C/481 for the fee simple estate. |
| HSS0030629 | Te Kuiti | South Auckland Land District - Waitomo District 0.0636 hectares, more or less, being Lot 17 DPS 23437. All record of title SA61C/532 for the fee simple estate. |
| HSS0030660 | Te Kuiti | South Auckland Land District - Waitomo District 0.0756 hectares, more or less, being Lot 96 DPS 23166. All record of title SA42C/1414 for the fee simple estate. |
| HSS0030670 | Te Kuiti | South Auckland Land District - Waitomo District 0.0709 hectares, more or less, being Lot 19 DPS 23165. All record of title SA25A/208 for the fee simple estate. |
| HSS0030679 | Te Kuiti | South Auckland Land District - Waitomo District 0.0801 hectares, more or less, being Lot 45 DPS 23166. All record of title SA60C/114 for the fee simple estate. |
| HSS0030680 | Te Kuiti | South Auckland Land District - Waitomo District 0.0656 hectares, more or less, being Lot 97 DPS 23166. All record of title SA28A/982 for the fee simple estate. |
| HSS0030700 | Te Kuiti | South Auckland Land District - Waitomo District 0.0675 hectares, more or less, being Section 66 Block IV Otanake Survey District. All record of title SA62D/933 for the fee simple estate. |
| TUS0007398 TUS0007399 | Te Kuiti | South Auckland Land District - Waitomo District 0.1011 hectares, more or less, being Lot 1 DPS 80117. All record of title SA64A/835 for the fee simple estate. |

| Property Name/ Identifier | Location | Legal Description |
|------------------------------|----------|-------------------------------------------------------------------------------------------------------------------------------------------------------------------------------------------------------|
| TUS0007400 TUS0007401 | Te Kuiti | South Auckland Land District - Waitomo District 0.0880 hectares, more or less, being Lot 2 DPS 80117. All record of title SA64A/836 for the fee simple estate. |
| HSS0030804 | Te Kuiti | South Auckland Land District - Waitomo District 0.0661 hectares, more or less, being Lot 20 DPS 23165. All record of title SA60B/886 for the fee simple estate. |
| HSS0030806 | Te Kuiti | South Auckland Land District - Waitomo District 0.0680 hectares, more or less, being Lot 28 DPS 14110. All record of title SA11D/1026 for the fee simple estate. |
| HSS0031149 | Te Kuiti | South Auckland Land District - Waitomo District 0.0607 hectares, more or less, being Lot 2 DPS 8650. All record of title SA14D/646 for the fee simple estate. |
| HSS0033403 HSS0033404 | Te Kuiti | South Auckland Land District - Waitomo District 0.0836 hectares, more or less, being Lot 3 DPS 7320. All record of title SA11B/924 for the fee simple estate. |
| HSS0033438 | Te Kuiti | South Auckland Land District - Waitomo District 0.0628 hectares, more or less, being Lot 46 DPS 23166. All record of title SA24C/1413 for the fee simple estate. |
| HSS0033844 | Te Kuiti | South Auckland Land District - Waitomo District 0.0669 hectares more or less, being Lot 47 DPS 23166. All record of title SA21D/687 for the fee simple estate. |
| HSS0034184 | Te Kuiti | South Auckland Land District - Waitomo District 0.0938 hectares, more or less, being Lot 17 DP 36393. All record of title for SA1001/249 the fee simple estate. |
| HSS0034290 | Te Kuiti | South Auckland Land District - Waitomo District 0.0991 hectares, more or less, being Allotment 20 Block XI Te Kuiti Maori Township. All record of title SA44A/392 for the fee simple estate. |

| Property Name/ Identifier | Location | Legal Description |
|------------------------------|----------|-----------------------------------------------------------------------------------------------------------------------------|
| HSS0034372 | Te Kuiti | South Auckland Land District - Waitomo District |
| | | 0.0567 hectares, more or less, being Lot 34 DPS 14110. All record of title SA11D/1032 for the fee simple estate. |
| HSS0034376 | Te Kuiti | South Auckland Land District - Waitomo District |
| | | 0.0860 hectares, more or less, being Lot 3 Block I DP 13682. All record of title SA1768/45 for the fee simple estate. |
| HSS0035162 | Te Kuiti | South Auckland Land District - Waitomo District |
| | | 0.0809 hectares, more or less, being Lot 2 DPS 2429. All record of title SA1099/283 for the fee simple estate. |
| HSS0030820 | Te Kuiti | South Auckland Land District - Waitomo District |
| | | 0.0795 hectares, more or less, being Lot 2 DPS 20186. All record of title SA24D/254 for the fee simple estate. |
| HSS0030821 | Te Kuiti | South Auckland Land District - Waitomo District |
| HSS0030822 | | 0.0795 hectares, more or less, being Lot 1 DPS 20186. All record of title SA24C/346 for the fee simple estate. |
| HSS0030823 | Te Kuiti | South Auckland Land District - Waitomo District |
| HSS0030824 | | 0.0796 hectares, more or less, being Lot 3 DPS 20186. All record of title SA24D/255 for the fee simple estate. |
| TUS0007430 | Te Kuiti | South Auckland Land District - Waitomo District |
| | | 0.0795 hectares, more or less, being Lot 2 DPS 20186. All record of title SA24D/254 for the fee simple estate. |
| HSM0002053 | Te Kuiti | South Auckland Land District - Waitomo District |
| HSM0002054 | | 0.4747 hectares, more or less, being Lots 1, 2, |
| HSM0002055 | | 3, 4 and 5 DPS 660. All record of title SA1A/466 for the fee simple estate. |
| HSM0002056 | | |
| HSM0002057 | | |
| HSM0002058 | | |
| HSM0002059 | | |
| HSM0002060 HSS0031036 | | |
| HSS0031036 | | |
| HSS0031038 | | |

| Property Name/ Identifier | Location | Legal Description |
|-------------------------------|----------|----------------------------------------------------------------------------------------------------------------------|
| HSS0031039 | | |
| HSS0031040 | | |
| HSS0031041 | | |
| HSS0031042 | | |
| TUS0007614 | Te Kuiti | South Auckland Land District - Waitomo District |
| TUS0007615 | | 0.1182 hectares, more or less, being Te Kuiti |
| TUS0007616 | | A22A. All record of title SA11D/520 for the fee simple estate. |
| HSS0026804 | Te Kuiti | South Auckland Land District – Te Kuiti District |
| | | 0.1164 hectares, more or less, being Lot 2 DPS 53148. All record of title SA44B/411 for the fee simple estate |
| HSS0027028, HSS0027029 and | Te Kuiti | South Auckland Land District – Waitomo District |
| HSS0027030 | | 1.0880 hectares, more or less, being Lot 1 DPS 52059. All record of title SA45A/994 for the fee simple estate. |

Waikato District Health Board Property

| Land Holding Agency | Waikato District Health Board | |
|------------------------------|-------------------------------|-----------------------------------------------------------------------------------------------------------------------------------------|
| Property Name/ Identifier | Location | Legal Description |
| Te Kuiti Hospital | 24 Ailsa Street, Te Kuiti | South Auckland Land District - Waitomo District |
| | | 0.1265 hectares, more or less, being Lot 2 DPS 1923. All record of title SA1064/234 for the fee simple estate. |
| | | 3.7097 hectares, more or less, being Lot 1 DPS 8442 and Lot 1 DPS 75279. All record of title SA56B/947 for the fee simple estate. |

9: RFR LAND

LINZ Properties

| Land Holding Agency | LINZ | |
|------------------------------|------------------------------------|----------------------------------------------------------------------------------------------------------------------|
| Property Name/ Identifier | Location | Legal Description |
| 10760 Stopped Road | Maihiihi Road, Mangaorongo | South Auckland Land District - Otorohanga District |
| | | 0.1348 hectares, more or less, being Section 31 Block II Mangaorongo Survey District. |
| 10761 - CL Hauturu | Kihi Road, Hauturu | South Auckland Land District - Otorohanga District |
| | | 1.2140 hectares, more or less, being Closed Road SO 12857. |
| 10763 - CL Whawharua | Whawharua Road (adjacent to no. | South Auckland Land District - Otorohanga District |
| | 126), Whawharua | 0.5008 hectares, more or less, being Section 11 Block IX Mangaorongo Survey District. |
| 10771 - CL Pirongia | Hanning Road, Pirongia | South Auckland Land District - Otorohanga District |
| | | 0.4830 hectares, more or less, being Sections 23 and 24 Block VIII Pirongia Survey District. |
| 10774 - CL Hauturu | Hauturu Road, Hauturu | South Auckland Land District - Otorohanga District |
| | | 11.3236 hectares, more or less, being Awaroa B4No8A. |
| 10921 - Industrial Site | Waiteti Road, Te Kuiti | South Auckland Land District - Waitomo District |
| | | 2.3730 hectares, more or less, being Lot 1 DPS 67572. All record of title SA54B/221 for the fee simple estate. |
| 11066 - Ongarue | Ongarue | Taranaki Land District - Ruapehu District |
| Railway Reservoir | | 0.1948 hectares, more or less, being Railway Land Block X Tangitu Survey District. |
| 11075 - CL Waimiha | Waimiha | South Auckland Land District - Ruapehu District |
| | | 2.61 hectares, approximately, being Part Rangitoto Tuhua 77M. |
| 11076 - CL Ongarue | Ongarue Stream Road, Waimiha | South Auckland Land District - Ruapehu District |

| Property Name/ Identifier | Location | Legal Description |
|------------------------------|---------------------------------|--------------------------------------------------------------------------------------------------------------------------------|
| | | 8.0735 hectares, more or less, being Rangitoto Tuhua 54A1. All record of title SA269/176 for the fee simple estate. |
| 11077 - CL - Okahukura | Ongarue Back Road, Okahukura | South Auckland Land District - Ruapehu District |
| | | 0.17 hectares, approximately, being Part Rangitoto Tuhua 55A. Part record of title SAPR118/34 for the fee simple estate. |
| 11078 – CL - | Ongarue Back | South Auckland Land District - Ruapehu District |
| Ongarue | Road, Taumarunui | 0.6070, hectares, more or less, being Part Rangitoto Tuhua 52A1. |
| 11079 - CL Ongarue | Ongarue | South Auckland Land District - Ruapehu District |
| | | 0.5311 hectares, more or less, being Part Rangitoto Tuhua 74B4. |
| 11080 - CL Ngakonui | Taringamotu Road, Ngakonui | South Auckland Land District - Ruapehu District |
| | | 0.1697 hectares, more or less, being Section 30 Block XIV Tuhua Survey District. |
| 11146 - CL - Taharoa | Taharoa Road, Taharoa | South Auckland Land District - Waitomo District |
| | | 8.4984 hectares, more or less, being Section 1A Block I Kawhia Survey District. |
| 11532 - Tangitu | Paraketu Road, | Taranaki Land District - Ruapehu District |
| School site | Waimiha | 1.3962 hectares, more or less, being Section 8 Block VII Tangitu Survey District. Part <i>Gazette</i> 1954, p 1764. |
| 11533 | Mangaparo Road, | Taranaki Land District - Ruapehu District |
| | Ohura | 0.1260 hectares, more or less, being Section 6 Block XXI Town of Ohura. |
| 11534 | Huia Street, Ohura | Taranaki Land District - Ruapehu District |
| | | 0.1012 hectares, more or less, being Section 8 Block V Town of Ohura. |
| 11583 - CL | Maniaiti Road, | Taranaki Land District - Waitomo District |
| | Benneydales | 137.0400 hectares, more or less, being Section 29 Block I Pahi Survey District. |
| 11607 | Kopuha Road, Ohura | Taranaki Land District - Ruapehu District |

| Property Name/ Identifier | Location | Legal Description |
|--------------------------------|--------------------------------------------|-----------------------------------------------------------------------------------------------------------------------------------------------------------------------------------------------------------------------------------------------------------------------------------------------------------------------|
| | | 0.5033 hectares, more or less, being Crown Land (under action) Huia Settlement. |
| 11613 - CL | Kiwi Street and Kakapo Street, Ohura | Taranaki Land District - Ruapehu District 0.0326 hectares, more or less, being Part Sections 13 and 15 Block III Town of Ohura. Balance Gazette 1949, p 691. 0.1113 hectares, more or less, being Section 16 Block III Town of Ohura. Part Gazette 1949, p 911. |
| 11614 - CL | Ngarimu Street, Ohura | <i>Taranaki Land District - Ruapehu District</i> 0.0951 hectares, more or less, being Section 3 Block VII Town of Ohura. Balance <i>Gazette</i> 1915, p 3177. |
| 11626 - CL | Kiwi Street, Ohura | <i>Taranaki Land District - Ruapehu District</i> 0.0203 hectares, more or less, being Part Section 8 Block III Town of Ohura. |
| 15754 - CL | Kihi Road, Hauturu | South Auckland Land District - Otorohanga District 3.1363 hectares, more or less, being Awaroa B1A1. |
| 16256 | Mokau | <i>Taranaki Land District - Waitomo District</i> 37.9039 hectares, more or less, being Mokau Mohakatino 1C1. |
| 16272 - Part Tapuwae Road | Tapuwae Road, Porootarao | <i>Taranaki Land District - Waitomo District</i> 0.0453 hectares, more or less, being Part Lot 1 DP 4283. |
| 16466 - SH 31 | Kawhia Road (SH 31), Te Rauamoa | South Auckland Land District - Otorohanga District 0.3184 hectares, more or less, being Closed Road SO 41924. |
| 16548 - Kawhia Harbour Road | Harbour Road, Hauturu | South Auckland Land District - Otorohanga District 0.1821 hectares, more or less, being Sections 23, 35 and 37 Block XI and Section 41 Block XII Kawhia North Survey District. |
| 17974 | Esplanade, Te Kuiti | South Auckland Land District - Waitomo District |

| Property Name/ Identifier | Location | Legal Description |
|------------------------------|-------------------------------|-----------------------------------------------------------------------------------------------|
| | | 0.20 hectares, approximately, being Part Pukenui 2D3G. Part <i>Gazette</i> 1978, p 1861. |
| 17987 | State Highway 30, Te Kuiti | South Auckland Land District - Waitomo District |
| | | 0.02 hectares, approximately, being Part Te Kuiti 2B1B. Part <i>Gazette</i> 1980, p 2612. |
| 17998 | State Highway 30, Te Kuiti | South Auckland Land District - Waitomo District |
| | | 0.0207 hectares, more or less, being Part Pukenui A14B1. All <i>Gazette</i> 1976, p 293. |
| 18005 | State Highway 30, Te Kuiti | South Auckland Land District - Waitomo District |
| | | 0.0163 hectares, more or less, being Part Pukenui A14B2. Part <i>Gazette</i> 1975, p 2334. |
| 18281 | State Highway 30, Te Kuiti | South Auckland Land District - Waitomo District |
| | | 0.09 hectares, approximately, being Part Lot 2 DPS 7194. Part <i>Gazette</i> 1975, p 2433. |
| 18285 | State Highway 30, Te Kuiti | South Auckland Land District - Waitomo District |
| | | 0.1205 hectares, more or less, being Part Pukenui A14B2. Part <i>Gazette</i> 1980, p 2612. |
| 18293 | State Highway 30, Te Kuiti | South Auckland Land District - Waitomo District |
| | | 0.0014 hectares, more or less, being Part Pukenui 2D3D. Part <i>Gazette</i> 1980, p 2612. |
| 18296 | State Highway 30, Te Kuiti | South Auckland Land District - Waitomo District |
| | | 0.28 hectares, approximately, being Part Pukenui 2D3B. Part <i>Gazette</i> 1976, p 1064. |
| 18334 | State Highway 30, Te Kuiti | South Auckland Land District - Waitomo District |
| | | 0.02 hectares, approximately, being Part Pukenui 2D3A. Part <i>Gazette</i> 1980, p 2612. |
| 18531 | Esplanade, Te Kuiti | South Auckland Land District - Waitomo District |

| Property Name/ Identifier | Location | Legal Description |
|--------------------------------|-------------------------------|--------------------------------------------------------------------------------------------------------------------------------------------------|
| | | 0.01 hectares, approximately, being Part Te Kuiti 2B1B1. Part <i>Gazette</i> notice H097498. |
| 18563 | State Highway 30, Te Kuiti | South Auckland Land District - Waitomo District |
| | | 0.0340 hectares, more or less, being Part Pukenui A14B2. Part <i>Gazette</i> 1975, p 2334. |
| 18568 | Esplanade, Te Kuiti | South Auckland Land District - Waitomo District |
| | | 0.1866 hectares, approximately, being Part Te Kuiti 2B1B. Part <i>Gazette</i> 1980, p 2612. |
| 18618 | State Highway 30, Te Kuiti | South Auckland Land District - Waitomo District |
| | | 0.05 hectares, approximately, being Part Pukenui A14A. Part <i>Gazette</i> 1980, p 2612. |
| 18689 | Cotter Street, Te Kuiti | South Auckland Land District - Waitomo District |
| | | 0.1845 hectares, more or less, being Part Pukenui 2D3G. Part <i>Gazette</i> 1978, p 1861. |
| 19069 – CL - Ongarue | Ongarue Back Road, Ongarue | South Auckland Land District - Ruapehu District 0.3037 hectares, approximately, being Part Lot 1 DP 9554 and Part Rangitoto Tuhua 52A1. |
| Closed Road (adjoining Bush | Bush Rd, Rewarewa, | South Auckland Land District - Otorohanga District |
| Road) | Otorohanga | 0.0850 hectares, more or less, being Closed Road SO 18360. |
| Mangaokewa Gorge Site A | Kapuhipuhi Road, Te Kuiti | South Auckland Land District - Waitomo District 104.7800 hectares, more or less, being Part Section 41 Block VIII Otanake Survey District. |

LINZ (Treaty Settlement Landbank) properties

| Land Holding Agency | LINZ (Treaty Settlements Landbank) | |
|------------------------------|------------------------------------|-------------------------------------------|
| Property Name/ Identifier | Location | Legal Description |
| PF1115 | 1787 Tikitiki Road | Taranaki Land District - Waitomo District |

| Property Name/ Identifier | Location | Legal Description |
|------------------------------|---------------------------------------------|-------------------------------------------------------------------------------------------------------------------------------------------------------|
| | | 0.2383 hectares, more or less, being Part Rangitoto Tuhua 72N3A Block. All record of title TNL1/44 for the fee simple estate. |
| PF1120 | Corner Hospital Rd & Eketone St, | South Auckland Land District - Waitomo District |
| | Te Kuiti | 3.2815 hectares, more or less, being Lot 1 DPS 70280. All Transfer B569331.1. |
| PF1197 | 22 Hill Street, Te Kuiti | South Auckland Land District - Waitomo District |
| | | 0.1659 hectares, more or less, being Lot 1 DPS 86542. All record of title SA68C/77 for the fee simple estate. |
| PF1213 | 44-46 Carroll Street, HN 10920, Te Kuiti | South Auckland Land District - Waitomo District |
| | | 0.0708 hectares, more or less, being Allotment 8 Block XV Te Kuiti Maori Township. All record of title SA30C/227 for the fee simple estate. |
| | | 0.0708 hectares, more or less, being Allotment 10 Block XV Te Kuiti Maori Township. All record of title SA30C/228 for the fee simple estate. |
| PF1311 | 15-19 Mangaparo Road/Huia St, Ohura | Taranaki Land District - Ruapehu District |
| | | 0.3209 hectares, more or less, being Sections 1, 2 and 3 Block XXI Town of Ohura. All record of title TNL1/1013 for the fee simple estate. |
| PF1312 | 22-24 Mangaparo Road, Ohura | Taranaki Land District - Ruapehu District |
| | Road, Onura | 0.2008 hectares, more or less, being Lot 1 DP 20291. All record of title TNL1/812 for the fee simple estate. |
| PF1348 | 28 Bayne Street, Te Kuiti | South Auckland Land District - Waitomo District |
| | | 0.0625 hectares, more or less, being Lot 33 DPS 14110. All record of title SA72C/912 for the fee simple estate. |
| PF1350 | 756 Maihiihi Road, Maihiihi | South Auckland Land District - Otorohanga District |
| | | 0.1214 hectares, more or less, being Lots 1 and 2 DPS 89247. All record of title SA70B/607 for the fee simple estate. |

| Property Name/ Identifier | Location | Legal Description |
|------------------------------|--------------------------------------------------------|------------------------------------------------------------------------------------------------------------------------------------------------|
| PF1458 | 20 Mangaparo | Taranaki Land District - Ruapehu District |
| | Road, Ohura | 0.1027 hectares, more or less, being Part Lot 1 DP 6172. All record of title 54501 for the fee simple estate. |
| PF1464 | 18 Williams Avenue, | Taranaki Land District - Ruapehu District |
| | Ohura | 0.1014 hectares, more or less, being Lot 13 DP 6904. All record of title TNK4/522 for the fee simple estate. |
| PF1465 | 14 Williams Avenue, | Taranaki Land District - Ruapehu District |
| | Ohura | 0.0893 hectares, more or less, being Lot 15 DP 6904. All record of title TNK3/807 for the fee simple estate. |
| PF1466 | 8 Williams Avenue, | Taranaki Land District - Ruapehu District |
| | Ohura | 0.0845 hectares, more or less, being Lot 18 DP 6904. All record of title TNK4/523 for the fee simple estate. |
| PF1467 | 6 Williams Avenue, Ohura | South Auckland Land District - Ruapehu District |
| | | 0.0893 hectares, more or less, being Lot 19 DP 6904. All record of title TNK4/524 for the fee simple estate. |
| PF1613 | 184-186 Taumarunui- Ngapuke Road, Taringamotu | South Auckland Land District - Ruapehu District |
| | | 2.0234 hectares, more or less, being Section 4 Block XIII Tuhua Survey District. All record of title SA71B/10 for the fee simple estate. |
| PF1620 | School Road, | Taranaki Land District - Waitomo District |
| | Benneydale | 0.0296 hectares, more or less, being Section 84 Block X Mapara Survey District. All record of title 233809 for the fee simple estate. |
| | | 1.3830 hectares, more or less, being Lot 2 DP 332251. All record of title 134118 for the fee simple estate. |
| PF1651 | 49 Taupiri Street, Te Kuiti | South Auckland Land District - Waitomo District |
| | | 0.1968 hectares, more or less, being Lots 1 and 2 DPS 6962 and Allotment 12 Block VII Te Kuiti Maori Township. All transfer 8601495.1. |
| PF1669 | 41 Taupiri Street, Te Kuiti | South Auckland Land District - Waitomo District |

| Property Name/ Identifier | Location | Legal Description |
|------------------------------|--------------------------------------|------------------------------------------------------------------------------------------------------------------|
| | | 0.1252 hectares, more or less, being Allotment 4 Block VII Te Kuiti Maori Township. |
| PF1814 | Waione Road, Waimiha, Ongarue | South Auckland Land District - Ruapehu District |
| | | 17.4975 hectares, more or less, being Rangitoto Tuhua 80B1B1. All transfer 9212644.1. |
| PF1901 | 54 Taringamotu Road, Taumarunui | South Auckland Land District - Ruapehu District |
| | | 0.0968 hectares, more or less, being Lot 9 DPS 6301. All record of title 564705 for the fee simple estate. |
| PF1981 | 833 Taringamotu Road, Taringamotu | South Auckland Land District - Ruapehu District |
| | | 0.1366 hectares, more or less, being DP 28488. All record of title SA738/29 for the fee simple estate. |

Ministry of Education Properties

| Land Holding Agency | Ministry of Education | |
|------------------------------|--------------------------------------|-------------------------------------------------------------------------------------------------------------------------------------------------------------------------------|
| Property Name/ Identifier | Location | Legal Description |
| Benneydale School | Mine Road, Benneydale | <i>Taranaki Land District - Waitomo District</i> 3.1211 hectares, more or less, being Part Section 9 Block X Mapara Survey District. All <i>Gazette</i> 1959, p 717. |
| Korakonui School | 734 Wharepuhunga Road, Te Awamutu | South Auckland Land District - Otorohanga District 2.8910 hectares, more or less, being Section 1A Block XVI Puniu Survey District. Part Gazette 1914, p 155. |
| Mapiu School | State Highway 4, Te Kuiti | <i>Taranaki Land District - Waitomo District</i> 1.2318 hectares, more or less, being Section 1 Block III Town of Mapiu. Part <i>Gazette</i> 1920, p 1728. |
| Matiere School | Ohura Road, Matiere | Taranaki Land District - Ruapehu District |

| Property Name/ Identifier | Location | Legal Description |
|------------------------------|-------------------------------|---------------------------------------------------------------------------------------------------------------------------------------------------------------------------------|
| | | 0.9533 hectares, more or less, being Part Section 2 Block XVI Town of Matiere. All <i>Gazette</i> 1985, p 4486. |
| Ngakonui Valley School | Taringamotu Road, Ngakonui | South Auckland Land District - Ruapehu District |
| | | 0.4047 hectares, more or less, being Lot 1 DPS 6243. All record of title SA13A/356 for the fee simple estate. |
| | | 1.9610 hectares, more or less, being Part Rangitoto Tuhua 2F2 and Part Rangitoto Tuhua 2F3. Part <i>Gazette</i> 1960, p 689. |
| Ohura Valley | Mangaparo Road, | Taranaki Land District - Ruapehu District |
| Primary | Ohura | 0.0425 hectares, more or less, being Part Section 1 Block X Town of Ohura. Balance record of title TN56/46 for the fee simple estate. |
| | | 0.1009 hectares, more or less, being Part Section 2 Block X Town of Ohura. Balance record of title TN63/58 for the fee simple estate. |
| | | 0.1012 hectares, more or less, being Section 3 Block X Town of Ohura. All record of title TN68/29 for the fee simple estate. |
| | | 0.1012 hectares, more or less, being Section 4 Block X Town of Ohura. All <i>Gazette</i> 1953, p 1170. |
| | | 0.8271 hectares, more or less, being Section 5 Block X Town of Ohura. All record of title TN133/300 for the fee simple estate. |
| | | 0.1252 hectares, more or less, being Closed Road Block X Town of Ohura. All <i>Gazette</i> 1959, p 1140. |
| | | 3.9935 hectares, more or less, being Section 13 Block IX Town of Ohura, Lot 1 DP 6885 and Part Mangaroa B2D2. All record of title TN168/156 for the fee simple estate. |
| Pokuru School | 873 Pokuru Road, | South Auckland Land District - Waipa District |
| | Pokuru | 2.0234 hectares, more or less, being Section 13 Block V Puniu Survey District. All record of title SA231/12 for the fee simple estate. |

| Property Name/ Identifier | Location | Legal Description |
|-----------------------------------|--------------------------------------------------|---------------------------------------------------------------------------------------------------------------------------------------------------------------------------------------------------------------------------------------------|
| Pukenui School (Te Kuiti) | King Street West, Te Kuiti | South Auckland Land District - Waitomo District |
| | | 1.4541 hectares, more or less, being Part Lots 1,2, and 3 DP 7224, Part Lots 2 and 3 DP 9620, Part Allotments 14, 23 and 24 and Allotments 15, 16 and 17 Block XVII Te Kuiti Maori Township. All <i>Gazette</i> notice S290997. |
| | | 0.4389 hectares, more or less, being Part Lots 2, 3, 4 and 5 DP 9641 and Allotment 18 Block XVII Te Kuiti Maori Township. All <i>Gazette</i> notice S290998. |
| Te Kuiti High School (Teachers | 33B Eketone Street, Te Kuiti | South Auckland Land District - Waitomo District |
| Residence) | | 0.0759 hectares, more or less, being Lot 49 DPS 14338. Part <i>Gazette</i> notice S513187. |
| Te Kuiti High School (Teachers | 31A-C Eketone Street, Te Kuiti | South Auckland Land District - Waitomo District |
| Residence) | | 0.0708 hectares, more or less, being Lot 52 DPS 14338. Part <i>Gazette</i> notice S651105. |
| Te Kuiti High School | 42 Eketone Street, Te Kuiti | South Auckland Land District - Waitomo District |
| (Teachers Residence) | | 0.0665 hectares, more or less, being Lot 46 DPS 14338. Part <i>Gazette</i> notice S513187. |
| Te Kuiti High School (Teachers | 23 Eketone Street, Te Kuiti | South Auckland Land District - Waitomo District |
| Residence) | | 0.0797 hectares, more or less, being Lot 56 DPS 14338. Part <i>Gazette</i> notice S651105. |
| Te Kuiti High School (Teachers | 14 Edward Street, Te Kuiti | South Auckland Land District - Waitomo District |
| Residence) | | 0.0809 hectares, more or less, being Lot 3 DPS 6613. All <i>Gazette</i> notice S224690. |
| 3 | 45 Ailsa Street, Te Kuiti | South Auckland Land District - Waitomo District |
| Residence) | | 0.1138 hectares, more or less, being Lot 13 DPS 5879. All <i>Gazette</i> notice S299491. |
| Te Kuiti High School | Eketone Street and George Street, Te Kuiti | South Auckland Land District - Waitomo District |

| Property Name/ Identifier | Location | Legal Description |
|------------------------------|-----------------------|------------------------------------------------------------------------------------------------------------------------------|
| | | 6.2408 hectares, more or less, being Part Lot 9 DP 16188 and Lots 1 and 6 DP 34583. All <i>Gazette</i> notice H136323. |
| | | 1.4262 hectares, more or less, being Part Lot 13 DP 6731 and Part 4 DP 18943. Balance Proclamation 91851. |
| Te Kuiti Primary School | Rora Street, Te Kuiti | South Auckland Land District - Waitomo District |
| | | 1.2141 hectares, more or less, being Section 27 Block III Otanake Survey District. Part <i>Gazette</i> 1902, p 734. |

Ministry of Justice property

| Land Holding Agency | Ministry of Justice | |
|---------------------------------|---------------------|---------------------------------------------------------------------------------------------------------------------------------------------------------------------------|
| Property Name/ Identifier | Location | Legal Description |
| Te Kuiti District Courthouse | Te Kuiti | South Auckland Land District - Waitomo District |
| | | 0.2370 hectares, more or less, being Part Allotments 7, 9, 11 and 33 Block XIV Te Kuiti Maori Township. All record of title SA45D/267 for the fee simple estate. |

New Zealand Police Properties

| Land Holding Agency | New Zealand Police | |
|------------------------------|--------------------|---------------------------------------------------------------------------------------------------|
| Property Name/ Identifier | Location | Legal Description |
| 44 Eketone Street | Te Kuiti | South Auckland Land District - Waitomo District 0.0663 hectares, more or less, being Lot 47 |
| | | DPS 14338. Part Gazette notice S513322. |
| 31 Eketone Street | Te Kuiti | South Auckland Land District - Waitomo District |
| | | 0.0708 hectares, more or less, being Lot 53 DPS 14338. Part <i>Gazette</i> notice S513322. |

| Property Name/ Identifier | Location | Legal Description |
|------------------------------|------------|--------------------------------------------------------------------------------------------------------------------------------------------|
| 17 Taupiri Street | Te Kuiti | South Auckland Land District - Waitomo District |
| | | 0.0673 hectares, more or less, being Lot 3 DPS 785. All record of title 747373 for the fee simple estate. |
| 62 Carroll Street | Te Kuiti | South Auckland Land District - Waitomo District |
| | | 0.1912 hectares, more or less, being Part Allotments 1 and 2 Block XIV Te Kuiti Maori Township. All <i>Gazette</i> notice H441088. |
| 26 Bayne Street | Te Kuiti | South Auckland Land District - Waitomo District |
| | | 0.0680 hectares, more or less, being Lot 32 DPS 14110. All <i>Gazette</i> notice H666281. |
| 1 Henderson Street | Te Kuiti | South Auckland Land District - Waitomo District |
| | | 0.1060 hectares, more or less, being Lot 1 DPS 6252. All <i>Gazette</i> notice S182084. |
| 66 Ellis Rd | Benneydale | <i>Taranaki Land District - Waitomo District</i> 0.2006 hectares, more or less, being Lot 9 DP 6917. All <i>Gazette</i> 1952, p 737. |

NZTA Properties

| Land Holding Agency | NZTA | |
|------------------------------|-----------------------------------|--------------------------------------------------------------------------------------------------|
| Property Name/ Identifier | Location | Legal Description |
| Parcel ID 4513707 | Ormsby Road (SH 39), Tahuahinu | South Auckland Land District - Otorohanga District |
| | | 0.0273 hectares, more or less, being Closed Road SO 42838. |
| Parcel ID 4353730 | Kawhia Road (SH 31), Ngutunui | South Auckland Land District - Otorohanga District |
| | | 0.0534 hectares, more or less, being Crown Land SO 49331. Part <i>Gazette</i> notice H506939. |
| Parcel ID 4283651 | Kawhia Road (SH 31), Ngutunui | South Auckland Land District - Otorohanga District |

| Property Name/ Identifier | Location | Legal Description |
|------------------------------|----------------------------------|-------------------------------------------------------------------------------------------------------------------|
| | | 0.0050 hectares, more or less, being Part Lot 1 DPS 3435. Part <i>Gazette</i> notice H506936. |
| Parcel ID 4439051 | Kawhia Road (SH 31), Ngutunui | South Auckland Land District - Otorohanga District |
| | | 0.0115 hectares, more or less, being Stream Bed SO 49332. Part <i>Gazette</i> notice H506936. |
| Parcel ID 4283432 | Kawhia Road (SH 31), Ngutunui | South Auckland Land District - Otorohanga District |
| | | 0.0130 hectares, more or less, being Stream Bed SO 49332. Part <i>Gazette</i> notice H506939. |
| Parcel ID 4469196 | Kawhia Road (SH 31), Ngutunui | South Auckland Land District - Otorohanga District |
| | | 0.0055 hectares, more or less, being Stream Bed SO 49332. Part <i>Gazette</i> notice H869533. |
| Parcel ID 4256555 | SH 3 (Te Kuiti) | South Auckland Land District - Waitomo District |
| | | 0.0075 hectares, more or less, being Part Lot 1 DPS 17577. Part <i>Gazette</i> notice H858072. |
| Parcel ID 4501821 | SH 3 (Te Kuiti) | South Auckland Land District - Waitomo District |
| | | 0.0860 hectares, more or less, being Part Pukenui 1B4B. Part <i>Gazette</i> 1960, p 790. |
| Parcel ID 4349392 | Maihiihi Road, Mangaorongo | South Auckland Land District - Otorohanga District |
| | | 0.1300 hectares, more or less, being Part Rangitoto A15G. Part Proclamation S318844. |
| Parcel ID 4272305 | Maihiihi Road, Mangaorongo | South Auckland Land District - Otorohanga District |
| | | 0.0582 hectares, more or less, being Part Rangitoto A15E2. Part Proclamation S318844. |
| Parcel ID 4432744 | Paewhenua Road, Maihihi | South Auckland Land District - Otorohanga District |
| | | 0.0056 hectares, more or less, being Part Section 7 Block VII Mangaorongo. Part <i>Gazette</i> 1969, p 820. |
| Parcel ID 4335186 | Rangitoto Road, Te Kuiti | South Auckland Land District - Waitomo District |

| Property Name/ Identifier | Location | Legal Description |
|------------------------------|--------------------|-----------------------------------------------------------------------------------------------------------------------|
| | | 0.0177 hectares, more or less, being Part Te Kuiti B12. Part <i>Gazette</i> 1961, p 804. |
| Parcel ID 4501813 | SH 3 (Tanehopuwai) | South Auckland Land District - Waitomo District |
| | | 0.4849 hectares, more or less, being Part Pukenui 1B4B. Part <i>Gazette</i> 1965, p 1461. |
| Parcel ID 4344878 | SH 3 (Tanehopuwai) | South Auckland Land District - Waitomo District |
| | | 0.0860 hectares, more or less, being Part Pukenui 1B4A. Part <i>Gazette</i> 1965, p 1461. |
| Parcel ID 4501611 | SH 3 (Tanehopuwai) | South Auckland Land District - Waitomo District |
| | | 0.1133 hectares, more or less, being Part Pukenui 1B4C2. Part <i>Gazette</i> 1965, p 1461. |
| Parcel ID 4436310 | SH 3 (Tanehopuwai) | South Auckland Land District - Waitomo District |
| | | 6.5282 hectares, more or less, being Part Lot 1 DPS 29493. Part <i>Gazette</i> notice H867268. |
| Parcel ID 4374783 | SH 3 (Tanehopuwai) | South Auckland Land District - Waitomo District |
| | | 0.1574 hectares, more or less, being Part Lot HH DP 7219. Part <i>Gazette</i> notice H867268. |
| Parcel ID 4416865 | SH 3 (Tanehopuwai) | South Auckland Land District - Waitomo District |
| | | 0.0500 hectares, more or less, being Part Lot 11 DP 7219. Part <i>Gazette</i> 1960, p 790. |
| Parcel ID 4669896 | SH 4 (Ongarue) | Taranaki Land District - Ruapehu District |
| | | 0.0500 hectares, more or less, being Closed Road Block II Rangi Survey District. Part <i>Gazette</i> 1965, p 3. |
| Parcel ID 4630617 | SH 4 (Ongarue) | Taranaki Land District - Ruapehu District |
| | | 0.7608 hectares, more or less, being Closed Road Block II Rangi Survey District. Part <i>Gazette</i> 1965, p 3. |

| Property Name/ Identifier | Location | Legal Description |
|------------------------------|----------------|---------------------------------------------------------------------------------------------------------------------------------------------------------------------------|
| Parcel ID 4646215 | SH 4 (Ongarue) | <i>Taranaki Land District - Ruapehu District</i> 0.0200 hectares, more or less, being Closed Road Block II Rangi Survey District. Part <i>Gazette</i> 1965, p 3. |

Department of Conservation Properties

| Land Holding Agency | Department of Conservation | |
|--------------------------------------|------------------------------------------------|--------------------------------------------------------------------------------------------------------------------------------------|
| Property Name/ Identifier | Location | Legal Description |
| Marginal Strip - Puniu River | Waikeria Road, Waikeria | South Auckland Land District - Otorohanga District |
| | | 2.1 hectares, approximately, being Crown Land SO 34536. |
| Marginal Strip - Mangatutu Stream | Korakonui | South Auckland Land District - Otorohanga District |
| | | 3.8 hectares, approximately, being Crown Land SO 15463. |
| Cemetery - Blackett Road | Otorohanga Road (State Highway 3), Kioki | South Auckland Land District - Otorohanga District |
| | | 0.5720 hectares, more or less, being Part Section 5A Block II Mangaorongo Survey District. Part <i>Gazette</i> 1902, p 2559. |
| | | 0.0047 hectares, more or less being, Part Section 14 Block II Mangarongo Survey District. Balance <i>Gazette</i> 1941, p 2096. |
| Mangatutu Stream Roa | Wharepuhanga Road, Wharepuhanga | South Auckland Land District - Otorohanga District |
| | | 21.3 hectares, approximately, being Crown Land SO 35440, Crown Land SO 35440 and Crown Land SO 47104. |
| Otoru Scenic Reserve | Otewa Road, Waimahora | South Auckland Land District - Otorohanga District |
| | | 0.6238 hectares, more or less, being Lot 1 DPS 24564. All transfer H332141.1. |

| Property Name/ Identifier | Location | Legal Description |
|---------------------------------|--------------------------|---------------------------------------------------------------------------------------------------------------------------------------------------------|
| | | 49.0681 hectares, more or less, being Section 48 Block X Mangaorongo Survey District. All <i>Gazette</i> notice S607319. |
| | | 134.7603 hectares, more or less, being Sections 41, 42 and 43 Block X Mangaorongo Survey District. All <i>Gazette</i> 1950, p 328. |
| | | 48.5673 hectares, more or less, being Part Section 28 Block X Mangaorongo Survey District. Balance <i>Gazette</i> 1950, p 238. |
| | | 16.9636 hectares, more or less, being Lot 1 DPS 20706. All transfer H116081.4. |
| Conservation Area - Pureora | Hoddle Road, Tauraroa | South Auckland Land District - Otorohanga District |
| | | 2.2434 hectares, more or less, being Section 13 Block IX Wharepapa Survey District. |
| Marginal Strip - Waipa River | Otewa Road Toa Bridge | South Auckland Land District - Otorohanga District |
| | | 1.0 hectares, approximately, being Crown Land SO 36570. |
| Marginal Strip - Waipa River | Toa Bridge | South Auckland Land District - Otorohanga District |
| | | 0.3 hectares, approximately, being Crown Land SO 16338. |
| Part Pureora Forest Park | | South Auckland Land District - Otorohanga District |
| | | 0.5038 hectares, more or less, being Section 18 Block XIII Wharepapa Survey District. All record of title SA35B/889 for the fee simple estate. |
| | | 2.3370 hectares, more or less, being Section 58 Block IX Wharepapa Survey District. All record of title SA35B/887 for the fee simple estate. |
| | | 3.3190 hectares, more or less, being Lot 1 DPS 31652. All record of title SA35B/893 for the fee simple estate. |
| | | 0.5117 hectares, more or less, being Section 57 Block IX Wharepapa Survey District. All record of title SA35B/888 for the fee simple estate. |

| Property Name/ Identifier | Location | Legal Description |
|-------------------------------------------------|-------------------------------|------------------------------------------------------------------------------------------------------------------------------------------------------------------------------------------------------------------------------------------------------------------------------------------------------------------------------------------------------------------------------------------------------------|
| | | 3.4000 hectares, more or less, being Lot 1 DPS 31651. All record of title SA35B/892 for the fee simple estate. |
| | | 0.0264 hectares, more or less, being Section 56 Block IX Wharepapa Survey District. All record of title SA35B/886 for the fee simple estate. |
| | | 292.3258 hectares, more or less being Part Section 41 block IX Wharepapa Survey District. All <i>Gazette</i> 1965, p 1719. |
| | | 245.8971 hectares, more or less, being Section 45 Block IX Wharepapa Survey District. All <i>Gazette</i> 1965, p 1769. |
| | | 367.6567 hectares, more or less, being Sections 10, 11, 39 and 40 Block IX Wharepapa Survey District. All <i>Gazette</i> 1965, p 1770. |
| | | 0.60 hectares, approximately, being Part Rangitoto A31B. Part <i>Gazette</i> 1967, p 953. |
| | | 6084.67 hectares, approximately, being Crown Land SO 22420. |
| | | Part Section 1 Block VI, Part Sections 1 and 2 Block IX and Part Section 4 Block X Ranginui Survey District, Sections 25 and 45 and Part Section 21 Block IX and Sections 6, 7, 8, 9 and 11 and Part Sections 6 and 10 Block XIII Wharepapa Survey District, Part Rangitoto A24A, A25A, A25B, A29A, A29B, A31A, A32A and B and Part Maraeroa A1. Part <i>Gazette</i> 1964, p 1556. |
| | | 1.9492 hectares, more or less, being Crown Land SO 59547. |
| | | 241.24 hectares, approximately, being Part Section 2 Block X Ranginui Survey District. |
| | | 242.47 hectares, approximately, being Part Section 3 Block X Ranginui Survey District. |
| Marginal Strip - Waipa River | Pururu | South Auckland Land District - Otorohanga District |
| | | 4.8 hectares, approximately, being Crown Land SO 20526. |
| Conservation Area - Maniapoto Area Office | 78 Taupiri Street Te Kuiti | South Auckland Land District - Waitomo District |

| Property Name/ Identifier | Location | Legal Description |
|-------------------------------------------------|-------------------------------|-----------------------------------------------------------------------------------------------------------------------------------------------------------|
| | | 0.0816 hectares, more or less, being Part Allotment 14 Block X Te Kuiti Maori Township. |
| Conservation Area - Maniapoto Area Office | 81 Taupiri Street Te Kuiti | South Auckland Land District - Waitomo District |
| | | 0.1437 hectares, more or less, being Allotment 11 Block IX Te Kuiti Maori Township. All <i>Gazette</i> notice H871329. |
| Conservation Area - Waipa River - Ahora | Pataka Road, Rangitoto | South Auckland Land District - Waitomo District |
| | | 1.2393 hectares, more or less, being Section 22 Block VI Pakaumanu Survey District. |
| | | 0.7000 hectares, more or less, being Section 26 Block II Pakaumanu Survey District. |
| | | 1.1000 hectares, more or less, being Section 28 Block II Pakaumanu Survey District. |
| | | 0.7537 hectares, more or less, being Section 20 Block VI Pakaumanu Survey District. |
| | | 1.0243 hectares, more or less, being Section 21 Block VI Pakaumanu Survey District. |
| | | 0.3000 hectares, more or less, being Section 27 Block II Pakaumanu Survey District. |
| | | 11.0000 hectares, more or less, being Section 6 Block VI Pakaumanu Survey District. |
| | | 0.7486 hectares, more or less, being Section 18 Block VI Pakaumanu Survey District. |
| | | 56.5800 hectares, more or less, being Section 24 Block VI Pakaumanu Survey District. |
| | | 1.1685 hectares, more or less, being Section 19 Block VI Pakaumanu Survey District. |
| Marginal Strip - Waipa River | Pataka Road, Rangitoto | South Auckland Land District - Waitomo District |
| | | 6.40 hectares, approximately, being Crown Land SO 17408. |
| Cowan Wildlife Refuge | Duncan Road, Waimahora | South Auckland Land District - Otorohanga District |
| | | 1253.9690 hectares, more or less, being Part Lots 2 and 3 DP 7232 and Part Rangitoto A40 No. 1 and A40 No. 2. All <i>Gazette</i> notice H570641. |

| Property Name/ Identifier | Location | Legal Description |
|------------------------------------------------------|-------------------------------|----------------------------------------------------------------------------------------------------------------------------------------------------------------|
| Ahoroa Scenic Reserve | Ahoroa Road Te Kuiti | South Auckland Land District - Waitomo District |
| | | 47.2570 hectares, more or less, being Sections 34 and 35 Block VI Pakaumanu Survey District. All record of title SA49B/746 for the fee simple estate. |
| Parcel ID 4365991 | Owawenga Road, Waimahora | South Auckland Land District - Otorohanga District |
| | | 53.2518 hectares, more or less, being Lot 1 DPS 55593. Part Transfer B093683.2. |
| Marginal Strip - Mangaokewa Stream | State Highway 30, Te Kuiti | South Auckland Land District - Waitomo District |
| | | 4.08 hectares, approximately, being Crown Land SO 40442. |
| | | 3.66 hectares, approximately, being Crown Land SO 39912. |
| Marginal Strip - Mangaokewa & | State Highway 30, Te Kuiti | South Auckland Land District - Waitomo District |
| Mahorehore confluence | | 11.92 hectares, approximately, being Crown Land SO 40438. |
| Marginal Strip - Waipa River | Owawenga Road, Waimahora | South Auckland Land District - Otorohanga District |
| | | 1.90 hectares, approximately, being Crown Land SO 21126. |
| Marginal Strip - Mahorehore Stream Ahoroa Road | Ahoroa Road, Te Kuitii | South Auckland Land District - Otorohanga District |
| | | 6.00 hectares, approximately, being Crown Land SO 56516. |
| Marginal Strip - | Mokau Road, Puketutu | Taranaki Land District - Waitomo District |
| Mokau River | | 9.59 hectares, approximately, being Crown Land Block I (under action) Mapara Survey District. |
| Conservation Area - Pureora | Waipa Valley | South Auckland Land District - Waitomo District |
| | | 6.0702 hectares, more or less, being Section 3 Block XII Pakaumanu Survey District. |
| | | 1186.1334 hectares, more or less, being Section 1 Block VIII Pakaumanu Survey District. |

| Property Name/ Identifier | Location | Legal Description |
|----------------------------------------|-----------------------------------------|--------------------------------------------------------------------------------------------------------|
| | | 131.5228 hectares, more or less, being Section 2 Block XII Pakaumanu Survey District. |
| Marginal Strip - Mangapehi Stream | Tuhua Road, Eight Mile Junction | Taranaki Land District - Waitomo District |
| | | 1.0 hectares, approximately, being Crown Land Block II (under action) Totoro Survey District. |
| Meyer Block Wildlife Refuge Reserve | Rangimaire | South Auckland Land District - Waitomo District |
| | | 476.4162 hectares, more or less, being Part Lot 1 DP 35582. All Transfer H653614. |
| Marginal Strip - Mangapehi Stream | State Highway 4, Eight Mile Junction | Taranaki Land District - Waitomo District |
| | | 18.59 hectares, approximately, being Crown Land Block I (under action) Mapara Survey District. |
| Marginal Strip - Waipa River | Waipa Valley Road, Waipa Valley | South Auckland Land District - Waitomo District |
| | | 0.03 hectares, approximately Crown Land SO 34330. |
| | | 4.02 hectares, approximately, being Crown Land SO 36430. |
| Marginal Strip - | Pukerimu Road, Te Mapara | Taranaki Land District - Waitomo District |
| Mangapehi Stream | | 5.89 hectares, approximately, being Crown Land Block I (under action) Mapara Survey District. |
| | | 8.54 hectares, approximately, being Crown Land Block III (under action) Mapara Survey District. |
| Marginal Strip - | Pukerimu Road, Te Mapara | Taranaki Land District - Waitomo District |
| Mangapehi Stream | | 3.8445 hectares, more or less, being Crown Land Block III (under action) Mapara Survey District. |
| Marginal Strip - Mapara Stream | Mapara Road, Te Mapara | Taranaki Land District - Waitomo District |
| | | 8.91 hectares, approximately, being Crown Land Block V (under action) Totoro Survey District. |
| Mangaokewa Road Scenic Reserve | Mangaokewa Road, Mangaokewa | South Auckland Land District - Waitomo District |

| Property Name/ Identifier | Location | Legal Description |
|-------------------------------------|--------------------------------|------------------------------------------------------------------------------------------------------------------------------------------------------------------------------------------------------------------------------------------------------------------------------------------------------------------------------------------------------------------------------------------------------------------------------------------------------|
| | | 215.6000 hectares, more or less, being Section 16 Block X Pakaumanu Survey District. All <i>Gazette</i> notice H810680. |
| Conservation Area - Mapara Road | Mapara Road, Te Mapara | Taranaki Land District - Waitomo District 0.1518 hectares, more or less, being Section 20 Block V Totoro Survey District. 1.0117 hectares, more or less, being Section 21 Block V Totoro Survey District. |
| Marginal Strip - Mapara Stream | Mapara Road, Te Mapara | <i>Taranaki Land District - Waitomo District</i> 9.52 hectares, approximately, being Crown Land Block V (under action) Totoro Survey District. |
| Mapara Scenic Reserve | Mapara Road, Te Mapara | <i>Taranaki Land District - Waitomo District</i> 6.8038 hectares, more or less, being Sections 7 and 22 Block V Totoro Survey District. All <i>Gazette</i> notice 171507 and Part <i>Gazette</i> 1912, p 2695. |
| Raepahu Fernbird Ecological Area | Mangaokewa Road, Mangaokewa | South Auckland Land District - Waitomo District 125.96 hectares, approximately, being Part Section 2 Block XV Pakaumanu Survey District. Balance <i>Gazette</i> 1983, p 2030. |
| Recreation Reserve - Kopaki | Kopaki Road, Kopaki | <i>Taranaki Land District - Waitomo District</i> 1.6187 hectares, more or less, being Section 9 Block V Mapara Survey District. All <i>Gazette</i> 1977, p 133. |
| Conservation Area - Raepahu | Manu Road, Benneydale | South Auckland Land District - Waitomo District 158.0387 hectares, more or less, being Part Section 1 Block XV Pakaumanu Survey District. 148.1149 hectares, more or less, being Section 3 Block XV Pakaumanu Survey District. 245.6441 hectares, more or less, being Section 6 Block XIV Pakaumanu Survey District. 320.90 hectares, approximately, being Part Section 2 Block XV Pakaumanu Survey District. |

| Property Name/ Identifier | Location | Legal Description |
|---------------------------------------|---------------------------------|--------------------------------------------------------------------------------------------------------|
| Marginal Strip - Mapara Stream | Tikitiki Road, Te Mapara | Taranaki Land District - Waitomo District |
| | | 1.4164 hectares, more or less, being Crown Land Block IV (under action) Totoro Survey District. |
| Conservation Area - Waterfall Hill | State Highway 4, Aratoro | Taranaki Land District - Waitomo District |
| | | 1.76 hectares, approximately, being Closed Road Block III Mapara Survey District. |
| Marginal Strip - | Manu Road, Benneydale | Taranaki Land District - Waitomo District |
| Mokau River | | 3.79 hectares, approximately, being Crown Land Block VI (under action) Mapara Survey District. |
| Marginal Strip - | Tikitiki Road, Te Mapara | Taranaki Land District - Waitomo District |
| Mapiu Stream Tikitiki Road | | 0.5716 hectares, more or less, being Crown Land Block VII (under action) Totoro Survey District. |
| Marginal Strip - | Rahui Road, | Taranaki Land District - Waitomo District |
| Mapara Stream | Aratoro | 1.82 hectares, approximately, being Crown Land Block VIII (under action) Mapara Survey District. |
| Marginal Strip - Mokau River | State Highway 30, Benneydale | South Auckland Land District - Waitomo District |
| | | 4.57 hectares, approximately, being Crown Land SO 40688. |
| Part Marginal Strip - | Tikitiki Road, Te Mapara | Taranaki Land District - Waitomo District |
| Mapiu Stream | | 3.03 hectares, approximately, being Crown Land Block VII (under action) Totoro Survey District. |
| | | 2.60 hectares, approximately, being Crown Land Block VIII (under action) Totoro Survey District. |
| Marginal Strip - | State Highway 30, Benneydale | Taranaki Land District - Waitomo District |
| Mokau River | | 2.1955 hectares, more or less, being Crown Land Block I (under action) Pahi Survey District. |
| | | 2.6130 hectares, more or less, being Crown Land Block X (under action) Mapara Survey District. |

| Property Name/ Identifier | Location | Legal Description |
|-------------------------------------------|--------------------------------|---------------------------------------------------------------------------------------------------------------------------------------------------------------------------|
| Marginal Strip - Mapiu Stream Tikitiki | Tikitiki Road, Te Mapara | South Auckland Land District - Otorohanga District |
| Road | | 19.59 hectares, approximately, being Crown Land Block V (under action) Totoro Survey District. |
| Kohua Road Scenic | Kohua Road, | Taranaki Land District - Waitomo District |
| Reserve | Ngatamahine | 8.1900 hectares, more or less, being Lot 1 DP 14388. All record of title TNK3/342 for the fee simple estate. |
| | | 15.6967 hectares, more or less, being Section 7S Karu Settlement. All <i>Gazette</i> 1970, p 803. |
| Conservation Area - | State Highway 30, | Taranaki Land District - Waitomo District |
| Herekawe | Benneydale | 1.6347 hectares, more or less, being Section 28 Block I Pahi Survey District. |
| Herekawe Scenic | State Highway 30, | Taranaki Land District - Waitomo District |
| Reserve | Benneydale | 214.70 hectares, approximately, being Sections 26 and 27 Block I Pahi Survey District and Part Section 125 Block X Mapara. Balance <i>Gazette</i> notice 248019. |
| Marginal Strip - | Sargents Road, | Taranaki Land District - Waitomo District |
| Mapiu Stream Sargents Road | Te Mapara | 3.31 hectares, approximately, being Crown Land Block VIII (under action) Totoro Survey District. |
| Marginal Strip - | State Highway 30, | Taranaki Land District - Waitomo District |
| Mangapehi Stream | Mangapehi | 0.0733 hectares, more or less, being Crown Land Block IX (under action) Mapara Survey District. |
| Kaitaringa Scenic | Kaitaringa Road, | Taranaki Land District - Waitomo District |
| Reserve | Ngatamahine | 31.8816 hectares, more or less, being Section 25 Block VII Totoro Survey District. All <i>Gazette</i> notice 190426. |
| Conservation Area - | State Highway 30, Mangapehi | Taranaki Land District - Waitomo District |
| Raepahu | | 7.9192 hectares, more or less, being Subdivision 1 Section 2 Block IX Mapara Survey District. |
| | | 125.8276 hectares, more or less, being Part Section 2 Block IX Mapara Survey District. |

| Property Name/ Identifier | Location | Legal Description |
|-------------------------------|-----------------------------------|----------------------------------------------------------------------------------------------------------------------------|
| | | 91.8636 hectares, more or less, being Subdivision 1 Section 1 Block V Mapara Survey District. |
| | | 172.1937 hectares, more or less, being Subdivision 1 and Subdivision 2 Section 1 Block V Mapara Survey District. |
| | | 37.0287 hectares, more or less, being Subdivision 1 Section 1 Block VI Mapara Survey District. |
| Conservation Area - | Kohua Road, | Taranaki Land District - Waitomo District |
| Ngatamahine | Ngatamahine | 0.16 hectares, approximately, being Part Section 12 Block VII Totoro Survey District. |
| Part Ngatamahine | Kohua Road, | Taranaki Land District - Waitomo District |
| Scenic Reserve | Ngatamahine | 33.9936 hectares, more or less, being Section 16 Block VII Totoro Survey District. Part <i>Gazette</i> 1978, p 2057. |
| Mangapehi Scenic | Ellis Road | Taranaki Land District - Waitomo District |
| Reserve | (State Highway 30), Benneydale | 46.5388 hectares, more or less, being Section 122 Block X Mapara Survey District. All <i>Gazette</i> 1970, p 420. |
| Marginal Strip - | Omaru Road, Aria | Taranaki Land District - Waitomo District |
| Mapiu Stream | | 9.60 hectares, approximately, being Crown Land Block VII (under action) Totoro Survey District. |
| | | 14.52 hectares, approximately, being Crown Land Block VIII (under action) Totoro Survey District. |
| Ambulance Building | Maniaiti Road, | Taranaki Land District - Waitomo District |
| - Maniaiti Road, Bennydale | Bennydale | 0.0716 hectares, more or less, being Lot 1 DP 6635. All <i>Gazette</i> 1962, p 562. |
| Marginal Strip - | State Highway 4, | Taranaki Land District - Waitomo District |
| Mapiu Stream | Aria | 0.9434 hectares, more or less, being Section 28 Block VII Mapara Survey District. |
| Mapara Wildlife | Mapara South Road, | Taranaki Land District - Waitomo District |
| Management Reserve | Aratoro | 35.7084 hectares, more or less, being Lot 1 DP 14949. All record of title TNG4/904 for the fee simple estate. |

| Property Name/ Identifier | Location | Legal Description |
|------------------------------|--------------------|------------------------------------------------------------------------------------------------------------------------------|
| | | 66.7800 hectares, more or less, being Part Lot 1 DP 14070. Balance record of title TNG4/216 for the fee simple estate. |
| | | 68.8880 hectares, more or less, being Lot 2 DP 14070. All record of title TNG4/217 for the fee simple estate. |
| | | 322.9490 hectares, more or less, being Lot 4 DP 15015. All record of title TNH1/365 for the fee simple estate. |
| | | 265.2880 hectares, approximately, being Part Lot 1 14904 and Lots 2 and 3 DP 14903. Balance Transfer 339165.4. |
| | | 409.7808 hectares, more or less, being Part Rangitoto Tuhua 68I2B6B. Balance Transfer 280206. |
| Water Supply - | Waimiha Road, | Taranaki Land District - Waitomo District |
| Poro-o-Tarao | Porootarao | 0.1948 hectares, more or less, being Crown Land Block XIII (under action) Mapara Survey District. |
| Marginal Strip - | State Highway 4, | Taranaki Land District - Waitomo District |
| Mapiu Stream | Aria | 9.28 hectares, approximately, being Crown Land Block VII (under action) Mapara Survey District. |
| Marginal Strip - | Ramaroa Road, | Taranaki Land District - Waitomo District |
| Mapiu Stream Ramaroa Road | Mapiu | 6.82 hectares, approximately, being Crown Land Block XI (under action) Mapara Survey District. |
| Conservation Area - | Ramaroa Road, | Taranaki Land District - Waitomo District |
| Ramaroa | Mokauiti | 9.3255 hectares, more or less, being Section 44 Block XI Mapara Survey District. |
| Conservation Area - | Mangaiti Road, | Taranaki Land District - Waitomo District |
| Mangaiti | Aratoro | 2.7367 hectares, more or less, being Section 33 Block XII Mapara Survey District. |
| Conservation Area - | Mapara South Road, | Taranaki Land District - Waitomo District |
| Mapara | Aratoro | 221.0317 hectares, more or less being Section 2 Block XIII Mapara Survey District. |
| Conservation Area - | Kakara Road, | Taranaki Land District - Waitomo District |
| Kakara | Mokauiti | 167.5779 hectares, more or less, being Part Section 6 Block IV Aria Survey District. |

| Property Name/ Identifier | Location | Legal Description |
|--------------------------------------|------------------------------------------------|-------------------------------------------------------------------------------------------------------------------------------------------------------------------------------------|
| Otamati Scenic | Kakara Road, | Taranaki Land District - Waitomo District |
| Reserve | Mokauiti | 17.6038 hectares, more or less, being Section 5 Block IV Aria Survey District. All <i>Gazette</i> notice 132454 and <i>Gazette</i> 1918, p 306. |
| Marginal Strip - Mangauika Stream | Hanning Road, Pirongia | South Auckland Land District - Otorohanga District |
| | | 0.47 hectares, approximately, being Crown Land. |
| Marginal Strip - Mangauika Stream | Hanning Road, Pirongia | South Auckland Land District - Otorohanga District |
| | | 1.47 hectares, approximately, being Crown Land SO 38052. |
| Marginal Strip - Waipa River | Ormsby Road (State Highway 39), Pirongia | South Auckland Land District - Otorohanga District |
| Wyatt Road | | 1.16 hectares, approximately, being Crown Land SO 38052. |
| Marginal Strip - | Candy Road, Pokuru | South Auckland Land District - Waipa District |
| Waipa River Puketotara | | 1.62 hectares, approximately, being Crown Land SO 21912. |
| Part Pirongia Forest Park | Pekanui Road, Pirongia Forest Park | South Auckland Land District - Otorohanga and Waipa Districts |
| | | 269.36 hectares approximately, being Pt Pirongia West 3A. Part <i>Gazette</i> 1900, p 6. |
| | | 287.6303 hectares, more or less, being Mangauika A1. All <i>Gazette</i> 1934, p 2119. |
| | | 1464.65 hectares, approximately, being Part Kopua 1, Pt Pirongia West 3A and Part Sections 10 and 11 Block XIII Pirongia Survey District. Part <i>Gazette</i> 1935, p 581. |
| | | 127.4759 hectares, more or less, being Section 15 Block VI Pirongia Survey District. All <i>Gazette</i> 1937, p 1664. |
| | | 298.89 hectares, approximately being part Sections 19 and 20 Block XIII Pirongia Survey District. Part <i>Gazette</i> 1940, p 280. |
| | | 160.2681 hectares, more or less being, Section 18 Block VII Pirongia Survey District. Part <i>Gazette</i> 1948, p 1341. |

| Property Name/ Identifier | Location | Legal Description |
|---------------------------------------|----------------------------|-------------------------------------------------------------------------------------------------------------------------------------------------------------------------------------------------------------------------------------------------------------------------|
| | | 201.8166 hectares, more or less, being Part Section 17 and Sections 19 and 20 Block VI Pirongia Survey District. Balance <i>Gazette</i> 1950, p 1945. |
| | | 380.9850 hectares, more or less, being Lot 1 DPS 5709 and Sections 4 and 21 Block VI Pirongia Survey District. All <i>Gazette</i> 1961, p 884. |
| | | 8.5220 hectares, more or less, being Section 23 Block XIII Pirongia Survey District. All <i>Gazette</i> 1976, p 379. |
| | | 941.74 hectares, approximately, being Part Section 6 Block III, Sections 22 and 24 Block VII, Section 20 Block IX, Part Section 3 and Sections 2 and Section 5 Block XIII and Part Sections 11 and 13 and Section 26 Block XIV Pirongia Survey District. |
| Marginal Strip - Whakarautawa | Mangati Road, Mangati | South Auckland Land District - Otorohanga District |
| Stream | | 0.72 hectares, approximately, being Crown Land SO 44238. |
| Marginal Strip - Mangakiekie & | Mangati Road, Mangati | South Auckland Land District - Otorohanga District |
| Ngakoaohia Stream | | 9.77 hectares, approximately, being Crown Land SO 25966. |
| Marginal Strip - Ngakoaohia Stream | Mangati Road, Mangati | South Auckland Land District - Otorohanga District |
| | | 3.36 hectares, approximately, being Crown Land SO 43851. |
| Marginal Strip - Ngakoaohia Stream | Ngutunui Road, Ngutunui | South Auckland Land District - Otorohanga District |
| | | 9.84 hectares, approximately, being Crown Land SO 25966. |
| Part Kakepuku | Kakepuku, Pokuru | South Auckland Land District - Waipa District |
| Mountain Historic Reserve | | 1.2930 hectares, more or less being, Lot 2 DPS 23411. Part Transfer H213226. |
| | | 38.44 hectares, approximately, being Lots 3 and 4 and Part Lot 5 DPS 23411. Part Transfer H213224.4. |

| Property Name/ Identifier | Location | Legal Description |
|---------------------------------------|--------------------------------------------------|------------------------------------------------------------------------------------------------------------------------------------------------------------|
| | | 1.2020 hectares, more or less, being Lot 6 DPS 23411. Part Transfer H213230.1. |
| | | 23.42 hectares, approximately, being Part Section 1A Block IX Puniu Survey District. Part <i>Gazette</i> notice H103747. |
| Marginal Strip - Moakurarua Stream | Ormsby Road (State Highway 39), | South Auckland Land District - Otorohanga District |
| | Puketotara | 8.57 hectares, approximately, being Crown Land SO 52113. |
| Parkinson Scenic Reserve | Kawhia Road (State Highway 31), | South Auckland Land District - Otorohanga District |
| | Te Rauamoa | 53.8737 hectares, more or less, being Lot 1 DPS 15259. All <i>Gazette</i> 1975, p 2094. |
| Marginal Strip - Waiinumia Stream | Te Kauri Road, Hauturu | South Auckland Land District - Otorohanga District |
| | | 1.52 hectares, approximately, being Crown Land. |
| Conservation Area - Te Rauamoa | Kawhia Road (State Highway 31), Te Rauamoa | South Auckland Land District - Otorohanga District |
| | | 0.96 hectares, approximately, being Part Section 4 Block IX Pirongia Survey District. |
| Te Kauri Park Scenic Reserve | State Highway 31, Hauturu | South Auckland Land District - Otorohanga District |
| | | 51.8405 hectares, more or less, being Lot 1 DPS 64485. All record of title SA52A/693 for the fee simple estate. |
| | | 23.5476 hectares, more or less, being Section 18 Block XII Kawhia North Survey District. All record of title SA666/205 for the fee simple estate. |
| | | 41.1419 hectares, more or less, being Lot 1 DPS 63079. All record of title SA51C/265 for the fee simple estate. |
| | | 202.4419 hectares, more or less, being Part Section 43 Block XII Kawhia North. Balance <i>Gazette</i> 1971, p 154. |
| | | 55.9224 hectares, more or less, being Lot 1 DPS 15193 and Section 46 Block XII Kawhia |

| Property Name/ Identifier | Location | Legal Description |
|---------------------------------|---------------------------------|-----------------------------------------------------------------------------------------------------------------------------------------------------------|
| | | North Survey District. Part <i>Gazette</i> notice H027372. |
| | | 31.4380 hectares, more or less, being Section 33 Block IX Pirongia Survey District. All <i>Gazette</i> notice H782909. |
| | | 74.6897 hectares, more or less, being Section 47 Block XII Kawhia North Survey District. All <i>Gazette</i> notice S627101. |
| | | 1.7452 hectares, more or less, being Lot 1 DPS 15436. All Transfer H098279.3. |
| | | 286.5046 hectares, more or less, being Part Section 1 Block XII Kawhia North Survey District. All Transfer S448573. |
| | | 108.6137 hectares, more or less, being Lot 2 DPS 11694 and Section 34 Block XII Kawhia North Survey District. All <i>Gazette</i> notice S455101. |
| | | 16.9588 hectares, more or less, being Lot 1 DPS 6047. All <i>Gazette</i> notice S249045. |
| | | 6.4400 hectares, more or less, being Lot 1 DPS 32945. All Transfer H642875.3. |
| | | 0.6626 hectares, more or less, being Closed Road SO 43254. Part <i>Gazette</i> 1975, p 1969. |
| | | 0.4264 hectares, more or less, being Part Section 4 Block XII Kawhia North Survey District. All <i>Gazette</i> notice S068280. |
| | | 101.6950 hectares, more or less, being Section 32 Block IX Pirongia Survey District. All <i>Gazette</i> notice H516091. |
| | | 8.8327 hectares, more or less, being Section 14 Block XII Kawhia North Survey District. All <i>Gazette</i> 1976, p 14. |
| Matariki Wildlife Management | Awaroa River, Kawhia Harbour | South Auckland Land District - Otorohanga District |
| Reserve | | 8.7260 hectares, more or less, being Part Awaroa A2H2. All <i>Gazette</i> 1980, p 2346. |

| Property Name/ Identifier | Location | Legal Description |
|---------------------------------------|------------------------------------|----------------------------------------------------------------------------------------------------------------------------------------------------------|
| Marginal Strip - Moakurarua Stream | Kawhia Road (State Highway 31), | South Auckland Land District - Otorohanga District |
| | Tihiroa | 1.49 hectares, approximately, being Crown SO 16816. |
| Marginal Strip - Ngutunui Stream | Kawhia Road (State Highway 31), | South Auckland Land District - Otorohanga District |
| | Te Rauamoa | 3.41 hectares, approximately, being Crown SO 49456. |
| Te Rauamoa Scenic Reserve | Kawhia Road (State Highway 31), | South Auckland Land District - Otorohanga District |
| | Te Rauamoa | 14.9987 hectares, more or less, being Part Section 4 Block X Pirongia Survey District. All record of title SA433/41, for the fee simple estate. |
| | | 1.2610 hectares, approximately, being Part Section 4A Block X Pirongia Survey District. Part <i>Gazette</i> 1898, p 1467. |
| | | 51.5164 hectares, more or less, being Part Section 16 Block XIV Pirongia Survey District. Balance <i>Gazette</i> 1946, p 1462. |
| Conservation Area - Pirongia | Pirongia | South Auckland Land District - Otorohanga District |
| | | 14.5415 hectares, more or less, being Lot 1 DPS 66301, Lots 1, 2 and 3 DPS 66302 and Lot 1 DPS 78012. All Transfer B556800.3 |
| Marginal Strip - Ngutunui Stream | Kawhia Road (State Highway 31), | South Auckland Land District - Otorohanga District |
| | Ngutunui | 5.18 hectares, approximately, being Crown Land. |
| Conservation Area - Te Awaiti | Hauturu | South Auckland Land District - Otorohanga District |
| | | 29.7063 hectares, more or less, being Part Hauturu West 1A. |
| Marginal Strip - Te Toi Stream | Harbour Road, Pukeinoi | South Auckland Land District - Otorohanga District |
| | | 8.48 hectares, approximately, being Crown Land. |

| Property Name/ Identifier | Location | Legal Description |
|--------------------------------------|------------------------------|---------------------------------------------------------------------------------------------------------------------------|
| Marginal Strip - Awaroa River | Hauturu Road, Hauturu | South Auckland Land District - Otorohanga District |
| | | 2.78 hectares, approximately, being Crown Land. |
| Marginal Strip - Kaimango Stream | Kaimango Road, Hauturu | South Auckland Land District - Otorohanga District |
| | | 3.80 hectares, approximately, being Crown Land. |
| Conservation Area - Pirongia | Kaimango Road, Hauturu | South Auckland Land District - Otorohanga District |
| | | 0.0185 hectares, more or less, being Section 16 Block XIII Pirongia Survey District. |
| Marginal Strip - Te Arero Point | Te Arero Point | South Auckland Land District - Waitomo District |
| | | 0.17 hectares, approximately, being Crown Land SO 28420. |
| Marginal Strip - Te Waitere Road | Te Waitere Road, Kinohaku | South Auckland Land District - Waitomo District |
| | | 3.1844 hectares, more or less, being Crown Land SO 20944. |
| Marginal Strip - Mangauika Stream | Te Tahi Road, Te Tahi | South Auckland Land District - Otorohanga District |
| | | 3.11 hectares, approximately, being Crown Land SO 46508. |
| Marginal Strip - Pirorua Stream | Kaimango | South Auckland Land District - Otorohanga District |
| | | 5.94 hectares, approximately, being Crown Land. |
| Part Awaroa Scenic Reserve | Hauturu Road, Hauturu | South Auckland Land District - Otorohanga District |
| | | 161.8742 hectares, more or less, being Hauturu West F2No2. All record of title SA266/172 for the fee simple estate. |
| | | 5.7978 hectares, more or less, being Lot 2 DPS 91190. All record of title SA72A/825 for the fee simple estate. |

| Property Name/ Identifier | Location | Legal Description |
|------------------------------------|----------------------------------|---------------------------------------------------------------------------------------------------------------------------------------------------------------------|
| | | 0.6613 hectares, more or less, being Lot 5 DPS 91190. All record of title SA72A/828 for the fee simple estate. |
| | | 200.0612 hectares, more or less, being Sections 1 and 4 SO 61712 and Section 19 Block XVI Kawhia North Survey District. All <i>Gazette</i> notice S578235. |
| | | 45.85 hectares, approximately, being Part Section 35 Block XVI Kawhia North SD. Part <i>Gazette</i> notice H452856. |
| | | 122.32 hectares, approximately, being Part Section 3 Block XVI Kawhia South Survey District. Part <i>Gazette</i> 1937, p 1558. |
| Ngutunui Stream Scenic Reserve | State Highway 31 (Ngutunui) | South Auckland Land District - Otorohanga District |
| | | 0.0958 hectares, more or less, being Closed Road SO 41848. Part <i>Gazette</i> notice H309324. |
| | | 37.9706 hectares, more or less, being Part Section 19 Block X Pirongia Survey District. Balance <i>Gazette</i> 1947, p 369. |
| | | 2.4534 hectares, more or less, being Part Section 19A Block X Pirongia Survey District. All <i>Gazette</i> notice S559379. |
| Te Toi Stream Scenic Reserve | Owhiro | South Auckland Land District - Otorohanga District |
| | | 105.8614 hectares, more or less, being Section 6 Block III Kawhia South Survey District. All <i>Gazette</i> 1984, p 1171. |
| Marginal Strip - Waimiha River | State Highway 30 (Barryville) | South Auckland Land District - Waitomo District |
| Te Kakaho Stream | | 14.9 hectares, approximately, being Crown Land SO 43456. |
| Marginal Strip - Waimiha Stream | State Highway 30 (Barryville) | South Auckland Land District - Waitomo District |
| | | 4.4 hectares, approximately, being Crown Land SO 43455. |
| Marginal Strip - Waimiha Stream | State Highway 30 (Barryville) | South Auckland Land District - Waitomo District |
| | | 1.2 hectares, approximately, being Crown Land SO 43455. |

ATTACHMENTS

| Property Name/ Identifier | Location | Legal Description |
|-------------------------------------|--------------------------|---------------------------------------------------------------------------------------------------------------------------------------------------------------------------------|
| Conservation Area Part Mangapehi | Mine Road, Benneydale | Taranaki and South Auckland Land Districts - Ruapehu and Waitomo Districts |
| | Te Kuiti | 159.4967 hectares, more or less, being Subdivision 2 Section 4 Block I Pahi Survey District. |
| | | 121.1022 hectares, more or less, being Section 6 Block III Pahi Survey District. |
| | | 116.4483 hectares, more or less, being Section 3 Block I Pahi Survey District. |
| | | 42.0873 hectares, more or less, being Section 10 Block I Pahi Survey District. |
| | | 68.0884 hectares, more or less, being Section 17 Block I Pahi Survey District. |
| | | 600 hectares, approximately, being Subdivision 2 and Part Subdivision 1 of Section 2, and Sections 3, 4, 5, 6 and 7 and Part Section 2 Block III Pahi Survey District. |
| Marginal Strip - | Waimiha | Taranaki Land District - Waitomo District |
| Waimiha Stream | | 0.3 hectares, approximately, being Crown Land (under action) Block III Pahi Survey District. |
| Marginal Strip - Waimiha Stream | Waimiha | South Auckland Land District - Waitomo District |
| | | 0.3 hectares, approximately, Crown Land SO 28178. |
| Conservation Area - Mangapehi | Mine Road, Benneydale | South Auckland Land District - Waitomo District |
| | Te Kuiti | 0.5640 hectares, more or less, being Section 1 Block II Ongarue Survey District. |
| Marginal Strip - | Waimiha | Taranaki Land District - Ruapehu District |
| Waimiha Stream | | 6.68 hectares, approximately, being Crown Land (under action) Block III Pahi Survey District. |
| Marginal Strip - Waimiha Stream | Waimiha | South Auckland Land District - Ruapehu District |
| | | 7.11 hectares, approximately, being Crown Land SO 20788. |
| Conservation Area - | Mine Road, | Taranaki Land District - Ruapehu District |
| Mangapehi | Benneydale Te Kuiti | 32.5670 hectares, more or less, being Section 8 Block III Pahi Survey District. |

| Property Name/ Identifier | Location | Legal Description |
|------------------------------------|--------------------------|--------------------------------------------------------------------------------------------------------------------------------------------------------------------------|
| Marginal Strip - Ongarue River | Ongaruhe Stream Road, | South Auckland Land District - Ruapehu District |
| | Waimiha | 5.1 hectares, approximately, being Crown Land SO 21376/2. |
| | | 0.9 hectares, approximately, being Crown Land SO 21376/4. |
| Ongarue Scenic Reserve | Ongaruhe Stream Road, | South Auckland Land District - Ruapehu District |
| | Waimiha | 126.2619 hectares, more or less, being Section 8 Block VI Ongaruhe Survey District. All <i>Gazette</i> notice S598864. |
| Marginal Strip - Ongarue River | Ongaruhe Stream Road, | South Auckland Land District - Ruapehu District |
| | Waimiha | 6.2 hectares, approximately, being Crown Land SO 21592. |
| Marginal Strip - Ongarue River | Pureora | South Auckland Land District - Ruapehu District |
| | | 2.3 hectares, approximately, being Crown Land SO 21592. |
| Marginal Strip - Ongarue River | Ongarue Stream Road, | South Auckland Land District - Ruapehu District |
| Waimiha | Waimiha | 38.5 hectares, approximately, being Crown Land SO 40622, Crown Land SO 21376/4 and Crown Land SO 21376/5. |
| Marginal Strip - Okauaka Stream | Okauaka Road, Waimiha | South Auckland Land District - Ruapehu District |
| | | 51.0 hectares, approximately, being Crown Land SO 21376/4, Crown Land SO 21765/5 and Crown Land SO 21590. |
| Marginal Strip - Ongarue River | Jones Road, Waimiha | South Auckland Land District - Ruapehu District |
| | | 0.1738 hectares, more or less, being Lot 1 DPS 6077. |
| Otamati Scenic | Tangitu | Taranaki Land District - Waitomo District |
| Reserve | | 35.8020 hectares, more or less, being Section 5 Block IV Aria Survey District and Section 46 Block I Tangitu Survey District. All <i>Gazette</i> notice 132454. |
| | | 5.9691 hectares, more or less, being Section 41 Block I Tangitu Survey District. All <i>Gazette</i> 1918, p 306. |

| Property Name/ Identifier | Location | Legal Description |
|--------------------------------------|---------------------------|--------------------------------------------------------------------------------------------------------------------------|
| | | 4.8562 hectares, more or less, being Section 9 Block IV Aria Survey District. All <i>Gazette</i> 1987, p 202. |
| Huioteko Scenic | Matiere Road, Aria | Taranaki Land District - Waitomo District |
| Reserve | | 13.5393 hectares, more or less, being Section 12 Block III Aria Survey District. Part <i>Gazette</i> 1911, p 3007. |
| Quarry - Paraketu | Paraketu Road, | Taranaki Land District - Ruapehu District |
| Road | Waimiha | 2.2485 hectares, more or less, being Section 4 Block VII Tangitu Survey District. |
| Conservation Area - Pureora | Kokomiko Road, Ongarue | South Auckland Land District - Ruapehu District |
| | | 4.0468 hectares, more or less, being Section 9 Block X Ongarue Survey District. |
| Conservation Area - Pureora | Amos Road, Waimiha | South Auckland Land District - Ruapehu District |
| | | 87.7700 hectares, more or less, being Section 20 Block IX Ongarue Survey District. |
| Marginal Strip - Maramataha River | Waione Road, Waimiha | South Auckland Land District - Ruapehu District |
| | | 12.3 hectares, approximately, being Crown Land SO 17668. |
| Conservation Area - | Pirere Road, Matiere | Taranaki Land District - Ruapehu District |
| Waitewhena | | 183.3226 hectares, more or less, being Subdivision 2 of Section 2 Block VII Aria Survey District. |
| Conservation Area - | Ohura Road, Aria | Taranaki Land District - Waitomo District |
| Waitewhena | | 0.3576 hectares, more or less, being Section 19 Block VI Aria Survey District. |
| Marginal Strip - Maramataha River | Piropiro | South Auckland Land District - Ruapehu District |
| | | 11.5 hectares, approximately, being Crown Land SO 21376/6. |
| Quarry - Ongarue | Ongaruhe Waimiha | Taranaki Land District - Ruapehu District |
| Road | Road, Waimiha | 1.8363 hectares, more or less, being Section 5 Block VII Tangitu Survey District. |
| Marginal Strip - Maramataha River | Waimiha | South Auckland Land District - Ruapehu District |

| Property Name/ Identifier | Location | Legal Description |
|----------------------------------------|-----------------------------------|---------------------------------------------------------------------------------------------------------------------------------------------------------|
| | | 5.8 hectares, approximately, being Crown Land SO 45368. |
| Marginal Strip - Ongarue River | Waimiha | South Auckland Land District - Ruapehu District |
| | | 6.1 hectares, approximately, being Crown Land SO 42630. |
| Marginal Strip - Ongarue River | Waimiha | South Auckland Land District - Ruapehu District |
| | | 3.0 hectares, approximately, being Crown Land SO 45368. |
| Conservation Area - Panirau | Waitewhena Road, Aria | Taranaki Land District - Ruapehu and Waitomo Districts |
| | | 3124.7 hectares, approximately, being Crown Land (under action) Block IX, Section 13 and Part Sections 11 and 12 Block V Aria Survey District. |
| Conservation Area - Ongarue River - | Ongaruhe Waimiha Road, Waimiha | Taranaki Land District - Ruapehu District |
| Waione Junction | , | 0.6289 hectares, more or less, being Section 9 Block VII Tangitu Survey District. |
| Marginal Strip - Waione Stream | Waimiha | South Auckland Land District - Ruapehu District |
| | | 11.6 hectares, approximately, being Crown Land SO 45368. |
| Marginal Strip - Maramataha River | Piropiro | South Auckland Land District - Ruapehu District |
| | | 5.8 hectares, approximately, being Crown Land SO 21594. |
| Marginal Strip - Ongarue & | Waimiha | South Auckland Land District - Ruapehu District Council |
| Mangatukutuku confluence | | 3.4 hectares, approximately, being Crown Land and Crown Land SO 45370. |
| Waitaka Scenic Reserve | Upper Waikaka | Taranaki Land District - Ruapehu District |
| Reserve | Road, Matiere | 427.5000 hectares, more or less, being Section 12 Block VII Aria Survey District. Part <i>Gazette</i> 1911, p 3007. |
| | | 122.6197 hectares, more or less, being Section 12 Block XI Aria Survey District. Part <i>Gazett</i> e 1907, p 1236. |

| Property Name/ Identifier | Location | Legal Description |
|-----------------------------------|---------------------------|-------------------------------------------------------------------------------------------------------------------------------------------------------------------------------------------------------------------------------------------------------------------------------------------------------------------------------|
| | | 371.3243 hectares, more or less, being Sections 13 and 14 Block VIII Aria Survey District. All <i>Gazette</i> 1975, p 655. |
| Jones Point | Mokau River | Taranaki Land District - Waitomo District |
| Conservation Area | | 28.4292 hectares, more or less, being Lot 3 DP 7459. Part record of title TNK1/26 for the fee simple estate. |
| Conservation Area - Waitewhena | Waitewhena Road, Ohura | Taranaki Land District - Ruapehu and Waitomo Districts |
| | | 3072.7 hectares, approximately being Part Section 9, Subdivision 2 of Section 10, Subdivision 3 of Section 16, Subdivision 1 of Section 17, Section 21 and Section 23 Block VI, Part Section 5 and Section 8 Block VII and Part Section 3, Section 4, Section 6 and Section 7 Block X Aria Survey District. |
| Marginal Strip - | Ongaruhe Waimiha | Taranaki Land District - Ruapehu District |
| Ongarue River | Road, Waimiha | 1.4 hectares, approximately, being Crown Land (under action) Block X Tangitu Survey District. |
| Marginal Strip - Waione Stream | Waimiha | South Auckland Land District - Ruapehu District |
| | | 19.9 hectares, approximately, being Crown Land. |
| | | 10.7 hectares, approximately, being Crown Land SO 23208. |
| Conservation Area - | Waitewhena Road, | Taranaki Land District - Ruapehu District |
| Waitewhena | Ohura | 728.2012 hectares, more or less, being Section 13 Block VI Aria and Sections 1 and 2 and Part Section 3 Block IX Aria Survey District. |
| Marginal Strip - | Ongaruhe Waimiha | Taranaki Land District - Ruapehu District |
| Ongarue River | Road, Waimiha | 1.3 hectares, approximately, being Crown Land (under action) Block X Tangitu Survey District. |
| Mokau River | Mokau River | Taranaki Land District - Waitomo District |
| Conservation Area | | 1.1129 hectares, more or less, being Subdivision 1 of Section 3 Block IV Mokau Survey District. |
| Mokau River Marginal Strip | Awakau Road, Mokau | Taranaki Land District - Waitomo District |

| Property Name/ Identifier | Location | Legal Description |
|---------------------------------------|-----------------------------|-----------------------------------------------------------------------------------------------------------------------------------------------------------------------------------------------------------------------------|
| | | 11.7182 hectares, more or less, being Crown Land (under action) Block III Mokau Survey District. |
| Tuhingakakapo | Mokau Road | Taranaki Land District - Waitomo District |
| Conservation Area | (State Highway 3), Mokau | 11.3 hectares, approximately, being Part Lot 1 DP 3223, Crown Land (under action) Block I Tainui Survey and Part Mokau Mohakatino 2C3B. |
| Remopango Stream Conservation Area | Mokau River | South Auckland Land District - Ruapehu District |
| | | 8.1949 hectares, more or less, being Lot 2 DP 7459. Part record of title TNK1/26 for the fee simple estate. |
| Conservation Area - | Ohura Road, | Taranaki Land District - Ruapehu District |
| Mangatupoto | Ongaruhe | 0.0202 hectares, more or less, being Section 12 Block IX Tangitu Survey District. |
| Marginal Strip - | Ongaruhe Waimiha | Taranaki Land District - Ruapehu District |
| Ongarue River | Road, Waimiha | 1.82 hectares, approximately, being Crown Land (under action) Block X Tangitu Survey District. |
| Mokau Conservation | Mokau | Taranaki Land District - Waitomo District |
| Area | | 12.3934 hectares, more or less, being Lots 4, 5 and 6 DP 7459. Part record of title TNK1/26 for the fee simple estate. |
| | | 5.5920 hectares, more or less, being Lot 27 DP 3174 and Section 5 Block II Tainui Survey District. All <i>Gazette</i> 1998, p 137. |
| | | 82.4880 hectares, more or less, being Sections 1, 2 and 3 SO 13604. All <i>Gazette</i> notice 443643.2. |
| | | 45.1369 hectares, more or less, being Lot 29 DP 3174 and Sections 6 and 7 Block II Tainui Survey District. |
| Mokau River Scenic | Mokau | Taranaki Land District - Waitomo District |
| Reserve | | 709.5699 hectares, more or less, being the surface only of Sections 1, 2, 3 and 4 Block II Tainui Survey District, Section 9 Block III and Sections 1,2,3 Block V Mokau Survey District. Part Proclamation 539. |
| | | 961.5330 hectares, more or less, being the surface only of Section 1 Block VI Mokau Survey District. All <i>Gazette</i> 1965, p 1338. |

| Property Name/ Identifier | Location | Legal Description |
|-------------------------------|-------------------------------------|-------------------------------------------------------------------------------------------------------------------------------------------|
| Panirau | Mokau River | Taranaki Land District - Waitomo District |
| Conservation Area | | 6.6773 hectares, more or less, being Lot 1 DP 7459. Part record of title TNK1/26 for the fee simple estate. |
| Conservation Area - | Waitewhena Road, | Taranaki Land District - Ruapehu District |
| Waitewhena | Ohura | 130.7135 hectares, more or less, being Part Section 1 Block XIV Aria Survey District. |
| Marginal Strip - | Ongaruhe | Taranaki Land District - Ruapehu District |
| Ongarue Town | | 0.4249 hectares, more or less, being Crown Land (under action) Block X Tangitu Survey District. |
| Marginal Strip - | Ongaruhe | Taranaki Land District - Ruapehu District |
| Ongarue Town | | 0.43009 hectares, more or less, being Crown Land (under action) Block X Tangitu Survey District. |
| Hapu Scenic | Waitewhena Road, | Taranaki Land District - Ruapehu District |
| Reserve | Ohura | 16.3898 hectares, more or less, being Section 5 Block X Aria Survey District. Part <i>Gazette</i> 1911, p 3007. |
| Pura Scenic | Pura Road, Ohura | Taranaki Land District - Ruapehu District |
| Reserve | | 21.6911 hectares, more or less, being Subdivision 1 of Section 5 Block XIII Aria Survey District. Part <i>Gazette</i> 1911, p 3007. |
| Waikaka Scenic | Waikaka Road, | Taranaki Land District - Ruapehu District |
| Reserve | Matiere | 40.8732 hectares, more or less, being Section 27 Block XV Aria Survey District. Part <i>Gazette</i> 1907, p 1236. |
| Conservation Area - | Ohura | Taranaki Land District - Ruapehu District |
| Panirau | | 293.6862 hectares, more or less, being Part Subdivision 2 of Section 3 Block XIII Aria Survey District. |
| Ongarue Recreation Reserve | Ongarue Village Road and Ongarue | South Auckland and Taranaki Land Districts - Ruapehu District |
| | Back Road, Ongarue | 9.1054 hectares, more or less, being Section 4 Block I Tuhua Survey District. Part <i>Gazette</i> 1914, p 911. |
| | | 0.1338 hectares, more or less, being Section 14 Block X Tangitu Survey District. All <i>Gazette</i> 1956, p 619. |

| Property Name/ Identifier | Location | Legal Description |
|---------------------------------------------|---------------------------------|--------------------------------------------------------------------------------------------------------------------------------------------------------------------------------------------------------------------------------------------------------------------------------------------------------------------------------------------------------------------------------------------------------------------------------------------------------------------------------------------------------------------|
| | | 0.4586 hectares, more or less, being Subdivision 2 of Subdivision 1 of Section 1, Subdivision 2 of Subdivision 2 of Section 1 and Subdivision 1 of Section 9 Block X Tangitu Survey District. All <i>Gazette</i> 1929, p 2663. 1.3441 hectares, more or less, being Subdivision 1 of Section 2 Block X Tangitu Survey District. Balance <i>Gazette</i> 1923, p 27. |
| Koromiko Gravel Local Purpose Reserve | Koromiko Road, Matiere | <i>Taranaki Land District - Ruapehu District</i> 2.7468 hectares, more or less, being Section 14 Block XI Tangitu Survey District. Part <i>Gazette</i> 1914, p 155. |
| Marginal Strip - Ongarue River | State Highway 4, Ongarue | <i>Taranaki Land District - Ruapehu District</i> 1.2 hectares, more or less, being Crown Land (under action) Block XII Tangitu Survey District. |
| Marginal Strip - Ohura River | Ohura Road, Matiere | <i>Taranaki Land District - Ruapehu District</i> 14.0 hectares, approximately, being Crown Land (under action) Block XI Tangitu Survey District. |
| Matiere Scenic Reserve | Ohau Matiere Road, Matiere | <i>Taranaki Land District - Ruapehu District</i> 0.9330 hectares, more or less, being Section 46 Block XV Aria Survey District. Part <i>Gazette</i> 1907, p 1236. |
| Piki Scenic Reserve | Waitewhena Road, Ohura | <i>Taranaki Land District - Ruapehu District</i> 80.1278 hectares, more or less, being Section 23 Block II Ohura Survey District. Part <i>Gazette</i> 1908, p 838. |
| Okahukura Scenic Reserve | Okahukura Saddle Road, Tuhua | Taranaki Land District - Ruapehu District 191.2140 hectares more or less, being Section 5, 18, 22 and 23 Block I Rangi Survey District. All Gazette 1926, p 1318. 20.2343 hectares, more or less, being Subdivision 3 Section 8 Block XI Tangitu Survey District. Part Gazette 1935, p 1021. 32.2737 hectares, more or less, being Sections 15 and 16 Block XI Tangitu Survey District. All Proclamation 526. |

| Property Name/ Identifier | Location | Legal Description |
|-------------------------------------------|-----------------------------------|-------------------------------------------------------------------------------------------------------------------------------------------------------------------------------------------------------------------------------------------------------------------------------------------------------------------------------------------|
| Ongarue No2 Marginal Strip | State Highway 4, Matiere | <i>Taranaki Land District - Ruapehu District</i> 0.6 hectares, approximately, being Crown Land (under action) Block II Rangi Survey District. |
| Ongarue No3 Marginal Strip | State Highway 4, Okahukura | <i>Taranaki Land District - Ruapehu District</i> 1.51 hectares, approximately, being Crown Land (under action) Block II Rangi Survey District. |
| Ongarue Marginal Strip | Ongaruhe Back Road, Taumarunui | South Auckland Land District - Ruapehu District 4.2 hectares, approximately, being Crown Land. |
| Marginal Strip - Ohura River | Ohura North Road, Ohura | <i>Taranaki Land District - Ruapehu District</i> 1.5 hectares, approximately, being Crown Land (under action) Huia Settlement. |
| Ohura River No 5 Marginal Strip | MacClure Road, Ohura | <i>Taranaki Land District - Ruapehu District</i> 0.8 hectares, approximately, being Crown Land (under action) Huia Settlement. |
| Kara Conservation Area | Mangakara Road, Ohura | <i>Taranaki Land District - Ruapehu District</i> 537.8272 hectares, more or less, being Section 5 Block I and Section 15 Block V Ohura Survey District. |
| Strip Marginal Strip - Mangaroa Stream | Huia Road, Ohura | <i>Taranaki Land District - Ruapehu District</i> 2.3 hectares, approximately, being Crown Land (under action) Huia Settlement. |
| Taringamotu River Marginal Strip | Taringamotu | South Auckland Land District - Ruapehu District 14.8 hectares, approximately, being Crown Land SO 19354. |
| Waihuka Scenic Reserve | Waihuka Road | <i>Taranaki Land District - Ruapehu District</i> 36.45 hectares, approximately, being Part Section 14 Block VI Tangitu Survey District. Part <i>Gazette</i> notice 160471. 192.7315 hectares, more or less, being Subdivisions 1 and 2 Section 8 Block VI Tangitu Survey District. All <i>Gazette</i> notice 124819. |

ATTACHMENTS

9: RFR LAND

Property currently vested in trust in the Ruapehu District Council

| Property Name/ Identifier | Location | Legal Description |
|-----------------------------------|--------------------------------------|-------------------------------------------------------------------------------------------------------------------------------------------------|
| Taringamotu Recreation Reserve | 176 Taringamotu Road, Taringamotu | South Auckland Land District – Ruapehu District |
| | | 0.2933 hectares, more or less, being Section 5 Block XIII Tuhua Survey District. All record of title SA25C/320 for the fee simple estate. |

10. MANIAPOTO MARAE AND MANIAPOTO HAPŪ/TORONGA

10: MANIAPOTO MARAE AND MANIAPOTO HAPŪ/TORONGA

MANIAPOTO MARAE

- 1. Hia Kaitupeka
- 2. Hiona
- 3. Kahotea
- 4. Kakepuku Papakāinga
- 5. Kaputuhi
- 6. Ko te Hokinga mai ki te Nehenehenui
- 7. Manu Ariki
- 8. Mangapeehi
- 9. Mangarama
- 10. Mangatoatoa
- 11. Māniaroa
- 12. Marokopa
- 13. Mōkai Kāinga
- 14. Mōkau Kohunui
- 15. Mokoroa
- 16. Mōtiti
- 17. Napinapi
- 18. Oparure
- 19. Petania
- 20. Pōhatuiri
- 21. Pūrekireki
- 22. Rākaunui
- 23. Rereamanu
- 24. Taanehopuwai
- 25. Taarewaanga
- 26. Te Ahoroa

- 27. Te Hape
- 28. Te Ihingarangi
- 29. Te Kauae
- 30. Te Kawau Papakāinga
- 31. Te Keeti
- 32. Te Kōpua
- 33. Te Korapatū
- 34. Te Kotahitanga
- 35. Te Koura Putaroa
- 36. Te Kūiti
- 37. Te Kumi
- 38. Te Māhoe
- 39. Te Miringa te Kakara
- 40. Te Paemate
- 41. Te Piruru Papakāinga
- 42. Te Rongoroa
- 43. Te Rukirangi
- 44. Te Whakaaro Kotahi
- 45. Tokikapu
- 46. Tokopiko
- 47. Tomotuki
- 48. Tū Whenua
- 49. Turitea
- 50. Waipū
- 51. Wharauroa

10: MANIAPOTO MARAE AND MANIAPOTO HAPŪ/TORONGA

MANIAPOTO HAPŪ/TORONGA

The following are hapū/toronga that have traditional and historical links with Ngāti Maniapoto in addition to those listed in 9.6.3. This should not be considered an exhaustive list. It is also recognised that some of these hapū/toronga connect to other iwi as well. Furthermore, it is acknowledged that there are some persons who consider their tribal identity mentioned here quite independent of Ngāti Maniapoto.

Ngāti Akamapuhia Ngāti Amaru Ngāti Arawaere Ngāti Ariki Ngāti Awaroa Ngāti Hamupaku Ngāti Hanuku Ngāti Hape Ngāti Harotake Ngāti Heke Ngāti Hekeitewā Ngāti Hia Ngāti Hinatō Ngāti Hine Ngāti Hinehape Ngāti Hinekino Ngāti Hinekiore Ngāti Hinekuia Ngāti Hinemānia Ngāti Hinepare Ngāti Hinerangi Ngāti Hinerua Ngāti Hineterā Ngāti Hineuru Ngāti Hineuto Ngāti Hinewāhi Ngāti Hinewehi Ngāti Hinewhare Ngāti Hinewhatihua Ngāti Hira Ngāti Hopu Ngāti Hore Ngāti Hounuku Ngāti Hua Ngāti Huahua Ngāti Huakatoa Ngāti Huamoetū Ngāti Huhu

Ngāti Huru Ngāti Ingoa Ngāti Inurangi Ngāti Kahinga Ngāti Kahumoana Ngāti Kahupatatē Ngāti Kahupounamu Ngāti Kahurekereke Ngāti Kahutōtara Ngāti Kaiawhi Ngāti Kaikaramu Ngāti Kairarunga Ngāti Karere Ngāti Kauwhakarewa Ngāti Korokino Ngāti Korotā Ngāti Kowainga Ngāti Kuiarua Ngāti Kumikumi Ngāti Kupa Ngāti Māhuri Ngāti Makahori Ngāti Manga Ngāti Maniaiwaho Ngāti Manu Ngāti Maringi Ngāti Materangi Ngāti Māui Ngāti Mauri Ngāti Mihi Ngāti Moenoho Ngāti Motemote Ngāti Muriwaka Ngāti Ngahia Ngāti Ngaihape Ngāti Ngatu Ngāti Ngaungatahi Ngāti Ngautauhunu

Ngāti Ngāwai Ngāti Paenga Ngāti Paeriki Ngāti Paia Ngāti Paihau Ngāti Pākau Ngāti Pākira Ngāti Pākorotangi Ngāti Parahia Ngāti Paratai Ngāti Parehe Ngāti Parehuia Ngāti Parekahu Ngāti Parekahuki Ngāti Parekaihewa Ngāti Parekaihina Ngāti Parekaihuia Ngāti Parekarau Ngāti Parekaruhi Ngāti Parekauri Ngāti Parekōhuru Ngāti Parengutu Ngāti Parepō Ngāti Pareraukawa Ngāti Parerautao Ngāti Paretāwhaki Ngāti Paretāwhero Ngāti Pareteata Ngāti Pareteho Ngāti Paretekati Ngāti Paretona Ngāti Paretūiri Ngāti Paretuna Ngāti Pareuekaha Ngāti Parewhakawe Ngāti Parewhata Ngāti Pari Ngāti Patupō

10: MANIAPOTO MARAE AND MANIAPOTO HAPŪ/TORONGA

Ngāti Pēhi Ngāti Pikiahawae Ngāti Pioteamate Ngāti Poa Ngāti Pou Ngāti Poutū Ngāti Pūhā Ngāti Puhi Ngāti Puhiawe Ngāti Pukaei Ngāti Pūkauae Ngāti Pūkenga Ngāti Punga Ngāti Purapura Ngāti Puta Ngāti Raeapa Ngāti Rāhere Ngāti Rāhiri Ngāti Rahopūpūwai Ngāti Rāhui Ngāti Rahurahu Ngāti Rahutarateka Ngāti Rairōrā Ngāti Rākeiora Ngāti Rangi Ngāti Rangimahinga Ngāti Rangimāhora Ngāti Rangingonge Ngāti Raparapa Ngāti Raukura Ngāti Raureti Ngāti Rauru Ngāti Roa Ngāti Rongo Ngāti Ropū Ngāti Ruahine

Ngāti Ruakopiri Ngāti Ruanui Ngāti Ruaroa Ngāti Ruru Ngāti Tāhinga Ngāti Taiharuru Ngāti Taihoropaki Ngāti Taipoto Ngāti Tanetinorau Ngāti Taohua Ngāti Tarahuia Ngāti Tauhinu Ngāti Te Ake Ngāti Te Ariari Ngāti Te Hana Ngāti Te Herewini Ngāi Te Kawa Ngāti Te Puta Ngāti Te Rā Ngāti Te Rau Ngāti Te Ruawhakaki Ngāti Te Rukirangi Ngāi Te Uru Ngāti Te Waha Ngāti Te Waka Ngāti Te Whānaupani Ngāti Tinirau Ngāti Tionga Ngāti Tīpā Ngāti Tipi Ngāti Toa Ngāti Toakai Ngāti Toreihu Ngāti Tū Ngāti Tūhoro Ngāti Tūirirangi

Ngāti Tūkawakawa Ngāti Tukitaua Ngāti Tūmatahuna Ngāti Tūnae Ngāti Tunahore Ngāti Tūpāhau Ngāti Tūpatu Ngāti Tupuriri Ngāti Tūrāhui Ngāti Tūriu Ngāti Tūrongo Ngāti Uai Ngāti Uenuku Ngāti Uetonga Ngāti Urereko Ngāti Urukahutaraheke Ngāti Urupare Ngāti Wai Ngāti Waiehu Ngāti Waiharoto Ngāti Waihurihia Ngāti Waipāhekeheke Ngāti Waimauku Ngāti Waipuia Ngāti Waiti Ngāti Waiuku Ngāti Wera Ngāti Werawera Ngāti Whakairi Ngāti Whakatere Ngāti Wharekōkōwai Ngāti Whāro Te Rahurahu

11. REDRESS PROPERTIES AND DEFERRED SELECTION PROPERTIES TO WHICH SECTION 21 OF THE DRAFT SETTLEMENT BILL APPLIES AS AT THE DATE OF THIS DEED

Redress Properties and Deferred Selection Properties to which section 21 of the draft settlement bill applies as at the date of this deed

Cultural Redress Properties

| Name of Property |
|------------------------------|
| Hikurangi property |
| Mangakahu property |
| Ngaherenga property |
| Piropiro Ketemairingi site A |
| Piropiro Ketemairingi site B |
| Tangitu property |
| Waihuka property |

Deferred Selection Properties

| Name of Property |
|-----------------------------------------|
| 11583 – CL – Maniaiti Road, Benneydale |
| Waione Road, Waimiha, Ongarue (PF 1814) |

12. DRAFT SETTLEMENT BILL

12: DRAFT SETTLEMENT BILL

[Insert draft settlement bill].