

()

U


, 35



 \bigcirc

 \bigcirc

6 36

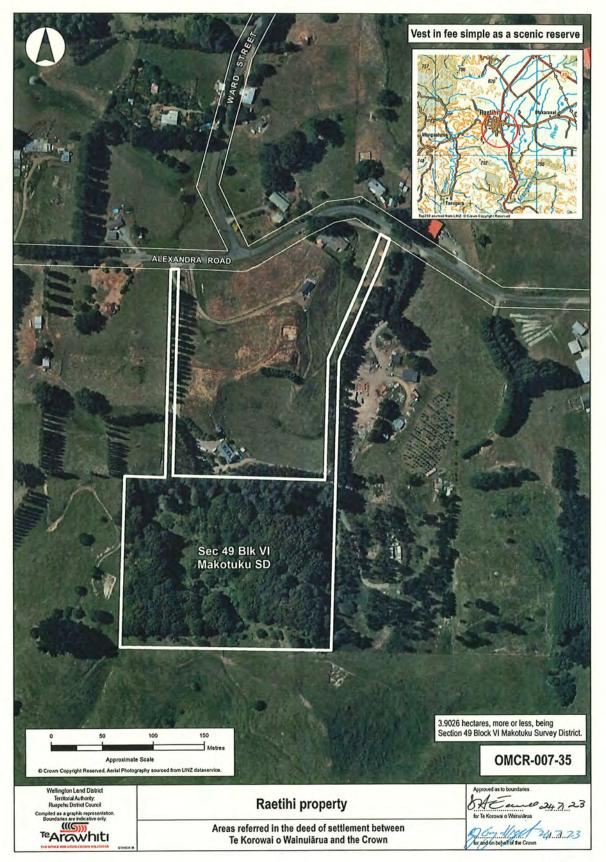


0

St 37



SH 38

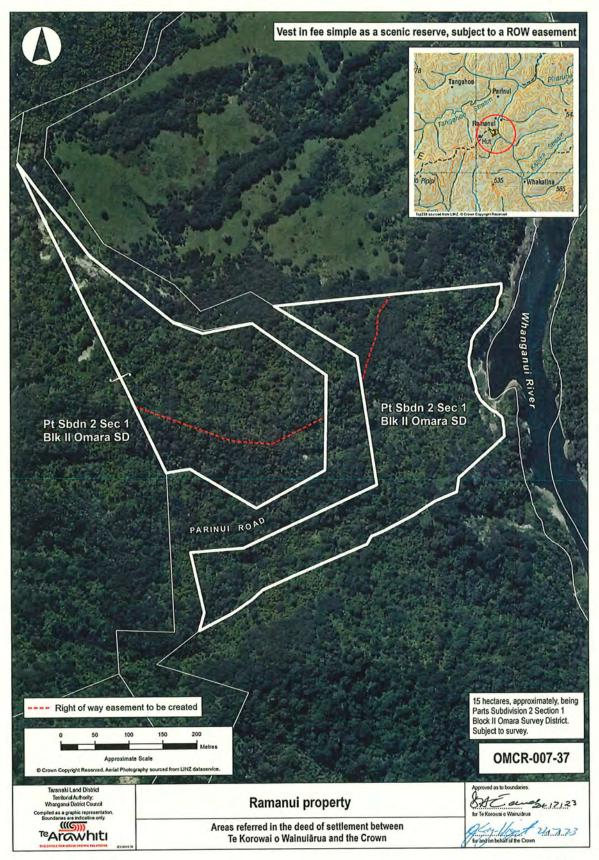


39

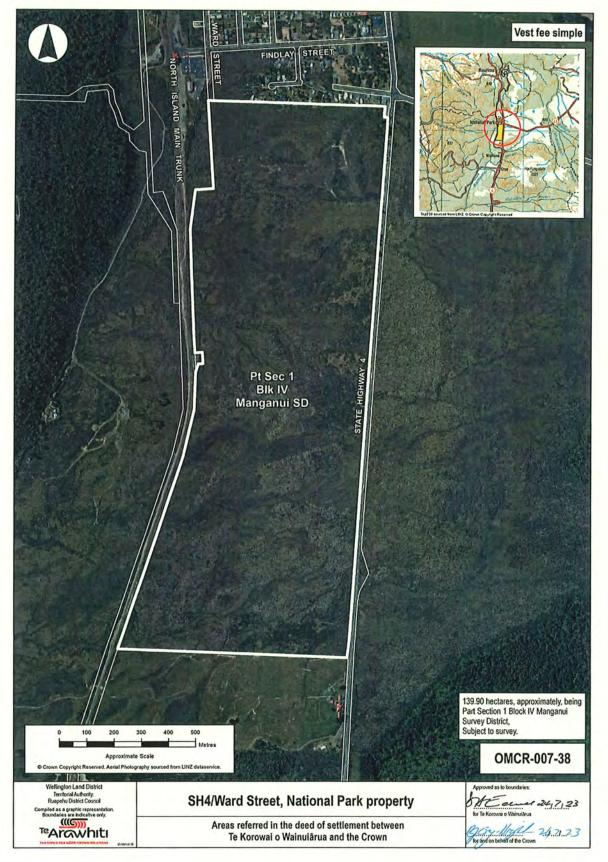


()

2 SI

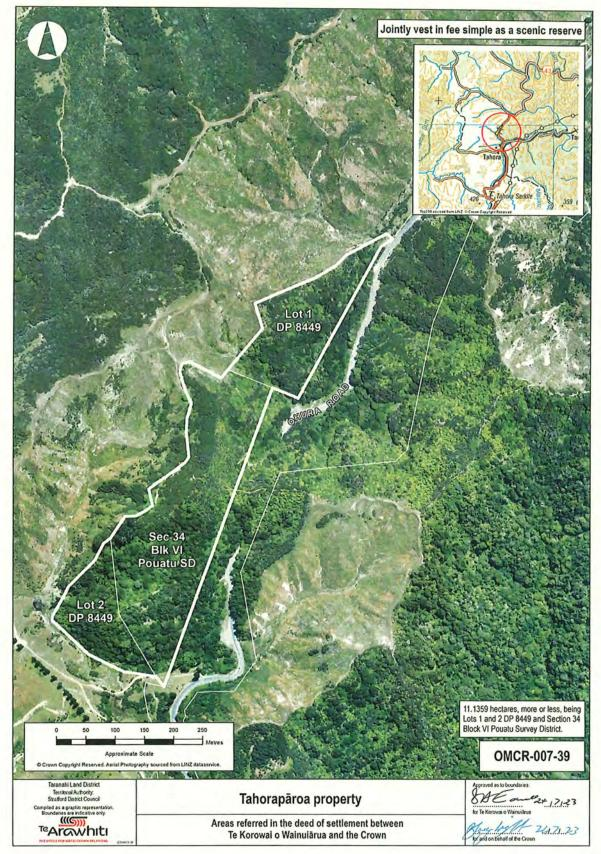


()

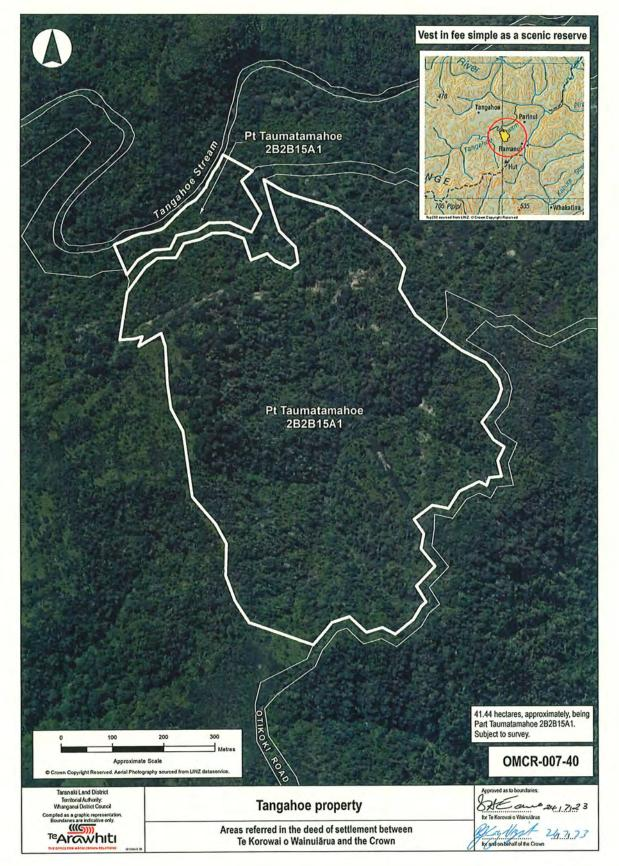


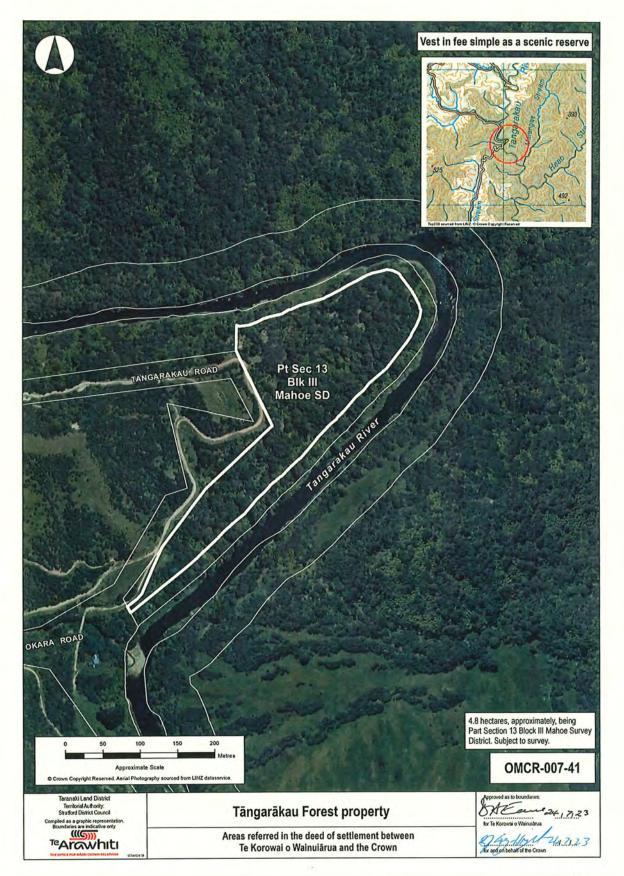
 \bigcirc

42



EK 43 (





()

45



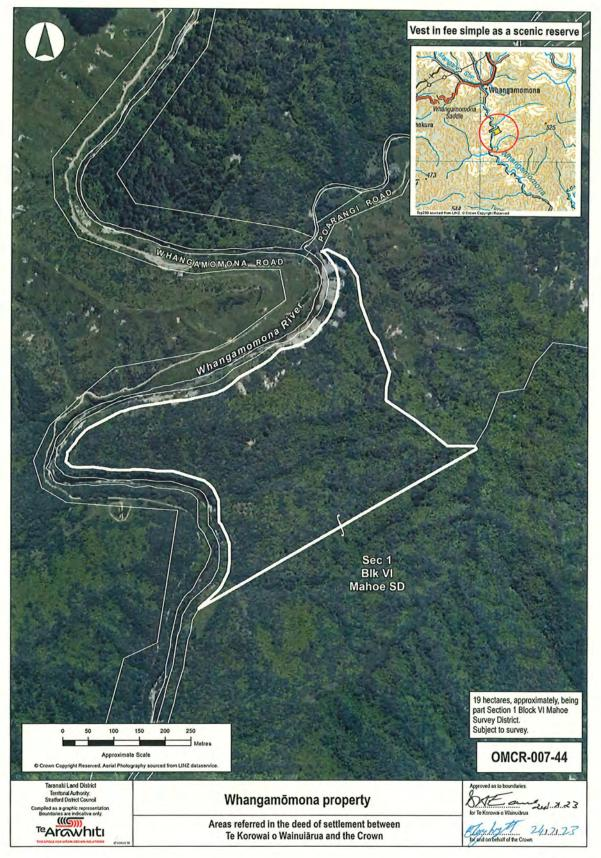
 \bigcirc

46



0

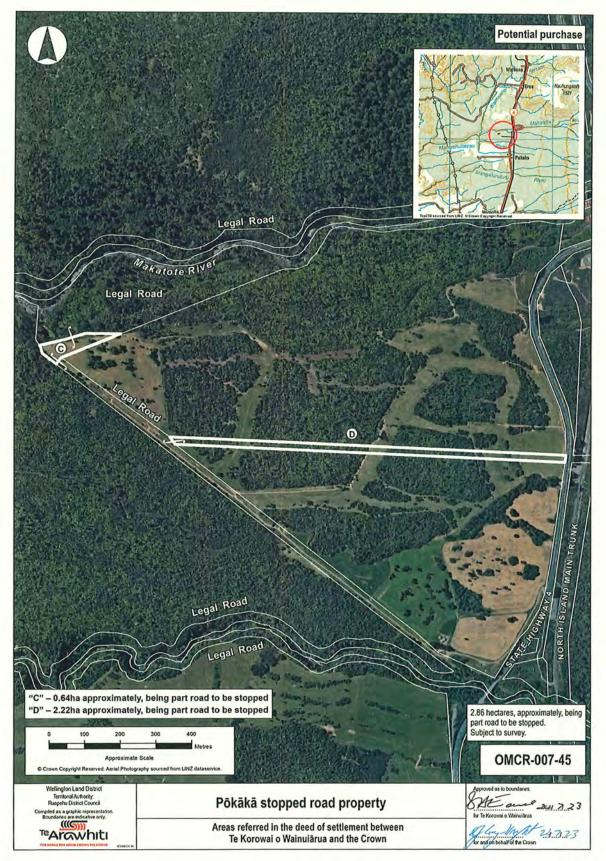
EH 47



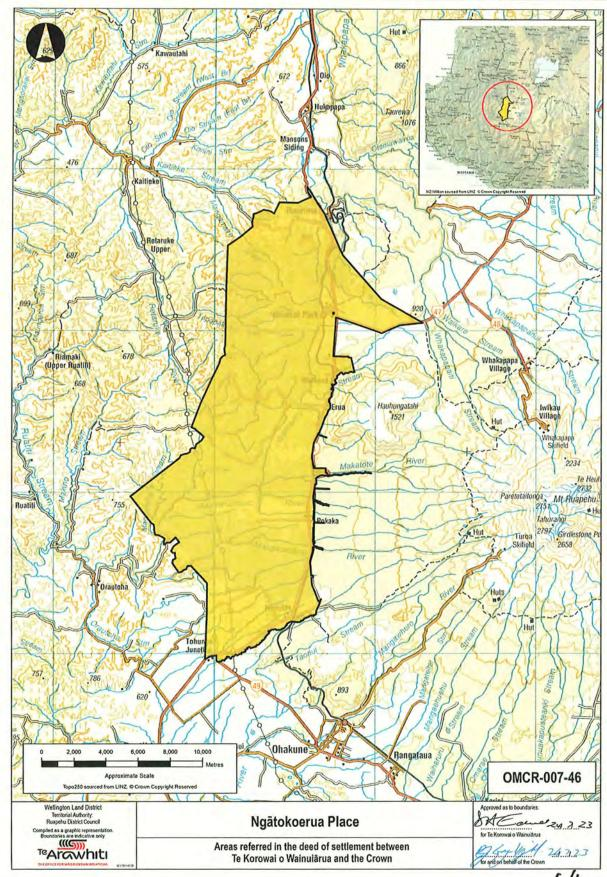
()

 \bigcirc

48

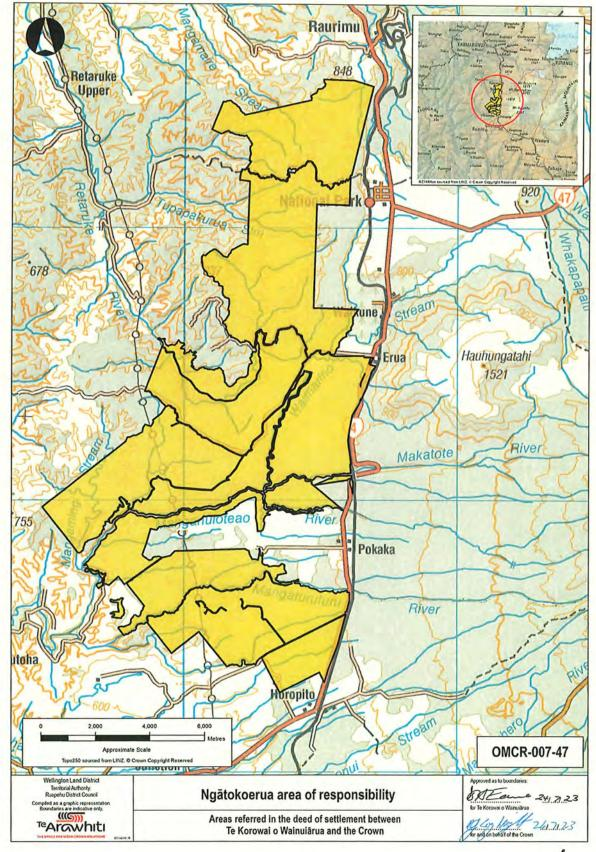


()



0

50

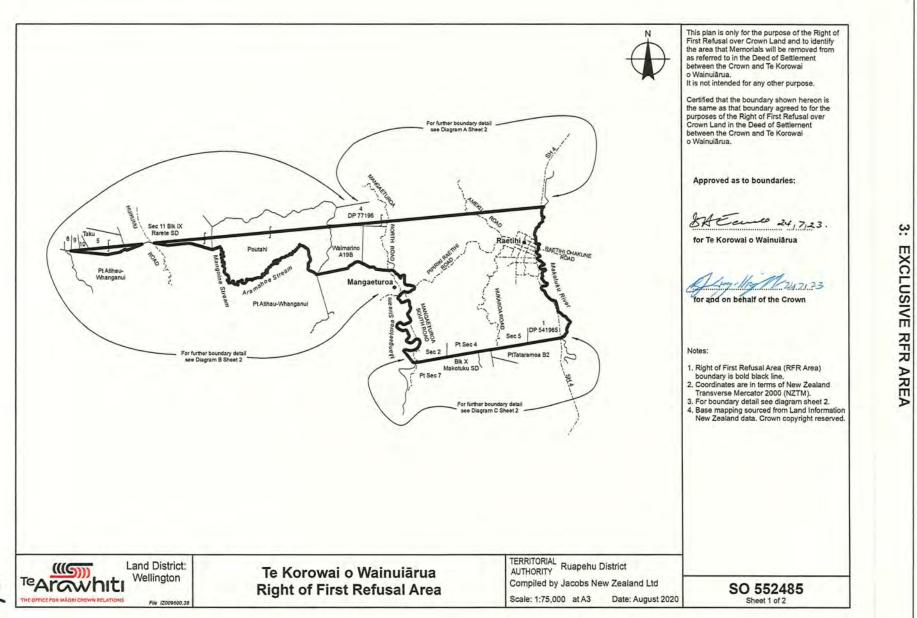


- 1

51

3. EXCLUSIVE RFR AREA





ATTACHMENTS

4. EXCLUSIVE RFR LAND



Property Name/ Address	Description	Land holding Agency	
Part National Park Sections Conservation Area (29 Millar Street, National Park)	Wellington Land District – Ruapehu District 0.4047 hectares, more or less, being Section 2 Block IX Town of Waimarino. Part <i>Gazette</i> 1887, p 675.	Department of Conservation	
Part National Park Sections Conservation Area (7 Findlay Street, National Park)	wonington Eana District Mapona District		
Part Makatote Scenic Reserve (Site A)	Wellington Land District – Ruapehu District 2.18 hectares, approximately, being Part Section 27 Block VIII Manganui Survey District. Part Gazette 1936, p 1519.	Department of Conservation	
Part Makatote Scenic Reserve (Site B)	Wellington Land District – Ruapehu District 2.19 hectares, approximately, being Part Section 27 Block VIII Manganui Survey District. Part Gazette 1936, p 1519.	Department of Conservation	
Manganui o te Ao Conservation Area	Wellington Land District – Ruapehu District 0.90 hectares, approximately, being Parts Section 17 Block VIII Manganui Survey District. Part proclamation 4595.	Department of Conservation	
Ohura Rd/SH43, Marco (11517)	<i>Taranaki Land District – Stratford District</i> 0.3728 hectares, more or less, being Sections 88, 89 and 90 Block XIV Pouatu Survey District.	LINZ	
Ohura Rd/SH43, Marco (11518)	<i>Taranaki Land District – Stratford District</i> 0.1295 hectares, more or less, being Section 179 and 180 Block XIII Pouatu Survey District.	LINZ	
Ohura Rd/SH43, Marco (11519)	Taranaki Land District – Stratford District 0.0331 hectares, more or less, being Section 91 Block XIV Pouatu Survey District.	LINZ	

8/ 55

Property Name/ Address	perty Name/ Address Description	
Main St, Kaitieke Road and Marama Street, Kaitieke (11830)	Wellington Land District – Ruapehu District 0.1012 hectares, more or less, being Section 1 Block III Town of Kaitieke. All Gazette 1949 p 1320.	LINZ
	0.1012 hectares, more or less, being Section 6 Block IV Town of Kaitieke. All Transfer 259162.1.	
	1.6776 hectares, more or less, being Sections 1, 2, 3, 4, 5, 7, 8, 9, 10, 11, 12, 13, 14, 15 and 16 Block IV and Section 4 Block VIII Town of Kaitieke.	
Ihaka Street, Kaitieke	Wellington Land District – Ruapehu District	LINZ
(11829)	0.1897 hectares, more or less, being Section 1 Block I Town of Kaitieke.	
Ihaka Street, Kaitieke (11937)	Wellington Land District – Ruapehu District	LINZ
	0.6384 hectares, more or less, being Sections 1, 2, 3 and 4 Block II Town of Kaitieke.	
War Memorial and planting SH4, National Park (11875)	Wellington Land District – Ruapehu District	LINZ
	0.0997 hectares, more or less, being Section 1 SO 559580. Part <i>Gazette</i> notice B212290.1.	
Vacant land adjacent Waimarino Reserve,	Wellington Land District – Ruapehu District	LINZ
National Park (15277)	0.4047 hectares, more or less, being Part Section 8 Block XVI Kaitieke Survey District. All <i>Gazette</i> 1913 p 1352.	
Land adjacent Waimarino Reserve, National Park	Wellington Land District – Ruapehu District	LINZ
(15278)	1.13 hectares, approximately, being Part Section 8 Block XVI Kaitieke Survey District.	
Mangatiti Rd, Ruatiti (15805)	Wellington Land District – Ruapehu District	LINZ
	7.99 hectares, approximately being Lots 1 and 2 of Section 9 Block VIII Whirinaki Survey District.	
Hohere Rd, Horopito (11826)	Wellington Land District – Ruapehu District	LINZ
	0.6827 hectares, more or less, being Section 9 Block IX Town of Horopito West. Part <i>Gazette</i> notice K43192.	

, ⁵⁶ Ø

Property Name/ Address	Description	Land holding Agency	
Horopito Yard, SH4, Horopito (15258)	Wellington Land District – Ruapehu District 0.4559 hectares, more or less, being Section 1 SO	LINZ	
	585290. Part <i>Gazette</i> 1910, p 8.	1.15.199	
Smash Palace - Horopito Yard, Hohere Rd, Horopito (15256)	Wellington Land District – Ruapehu District 3.0720 hectares, more or less, being Section 3 SO	LINZ	
(560545. Part <i>Gazette</i> 1912, p 802.		
Preservation of Scenery, SH4, Makotuku River,	Wellington Land District – Ruapehu District	LINZ	
Raetihi (16389)	0.45 hectares, approximately, being Section 2 SO 35252. Part Gazette notice 403290.2.		
SH 49, Raetihi (11954)	Wellington Land District – Ruapehu District	LINZ	
	0.3259 hectares, more or less, being Sections 1 and 2 SO 559541. Part <i>Gazette</i> notice 772393 and part proclamation 931.		
SH 49, Raetihi (11926)	Wellington Land District – Ruapehu District	LINZ	
	3.9780 hectares, more or less, being Sections 1, 2 and 3 SO 32694, Section 1 SO 32695 and Section 1 SO 32696. Part <i>Gazette</i> notice 772393.		
Makakaho Rd, Makakaho (11584 and 11585)			
	550.0000 hectares, more or less, being Sections 1 and 2 SO 559457. All <i>Gazette</i> 1926, p 2477 and all <i>Gazette</i> 1919, p 896.		
Closed Road - SH 4 Raetihi (WN1034) (11923)	Wellington Land District – Ruapehu District	LINZ	
	0.1444 hectares, more or less, being Section 3 SO 24887 and Part Ohutu 1B. Part <i>Gazette</i> notice 759045.		
Domain Road, Raurimu (12014)	Wellington Land District – Ruapehu District	LINZ	
	3.2122 hectares, more or less, being Section 21 Block XII Kaitieke Survey District. All <i>Gazette</i> 1927, p 2074.		

6/ 1 57 (

Property Name/ Address	Description	Land holding Agency	
SH 4 Raurimu (12027)	Wellington Land District – Ruapehu District 0.3227 hectares, more or less, being Part Sections 18 and 19 Block V Town of Raurimu. Partial surrender of lease 927183A.	LINZ	
Station Road Main Block, National Park (15273)	Wellington Land District – Ruapehu District 5.57 hectares, approximately, being Part Section 1 SO 562645. Part <i>Gazette</i> Notice 4954571.1.	LINZ	
House on ROW WN1927, 6 Pehi Road, National Park (12110)	Wellington Land District – Ruapehu District 0.1270 hectares, more or less, being Section 2 SO 562645. Part <i>Gazette</i> Notice 4954571.1.	LINZ	
House on ROW – WN1928, National Park (12111)	Wellington Land District – Ruapehu District 0.1015 hectares, more or less, being Section 3 SO 562645. Part <i>Gazette</i> Notice 4954571.1.	LINZ	
House on ROW – WN1929, National Park (12112)	Wellington Land District – Ruapehu District 0.1081 hectares, more or less, being Section 4 SO 562645. Part Gazette Notice 4954571.1.	LINZ	
House on ROW – WN1931, National Park (12114)	Wellington Land District – Ruapehu District 0.0999 hectares, more or less, being Section 5 SO 562645. Part <i>Gazette</i> Notice 4954571.1.	LINZ	
House on Station Road – WN1939, C41219, National Park (12122)	Wellington Land District – Ruapehu District 0.0965 hectares, more or less, being Section 6 SO 562645. Part <i>Gazette</i> Notice 4954571.1.	LINZ	
28 Station Road – WN1938, National Park (12121)	Wellington Land District – Ruapehu District 0.1097 hectares, more or less, being Section 7 SO 562645. Part <i>Gazette</i> Notice 4954571.1.	LINZ	
Ward Street – Lot 4 LO 1136, National Park (12123)	Wellington Land District – Ruapehu District 0.1603 hectares, more or less, being Section 8 SO 562645. Part <i>Gazette</i> Notice 4954571.1.	LINZ	

 $\left\{ \right\}$

Property Name/ Address	perty Name/ Address Description	
22 Station Road – WN1936, National Park (12119)	Wellington Land District – Ruapehu District	LINZ
	0.0998 hectares, more or less, being Section 9 SO 562645. Part <i>Gazette</i> Notice 4954571.1.	
20 Station Road – WN1935, National Park (12118)	Wellington Land District – Ruapehu District	LINZ
	0.0999 hectares, more or less, being Section 10 SO 562645. Part <i>Gazette</i> Notice 4954571.1.	
18 Station Road – C41214, National Park (16375)	Wellington Land District – Ruapehu District	LINZ
	0.1098 hectares, more or less, being Section 11 SO 562645. Part <i>Gazette</i> Notice 4954571.1.	
Sawmill Site, Findlay Street, National Park (12108)	Wellington Land District – Ruapehu District	LINZ
	1.2394 hectares, more or less, being Section 12 SO 562645. Part <i>Gazette</i> Notice 4954571.1.	
Waste Land south of Sawmill (15274)	Wellington Land District – Ruapehu District	LINZ
	3.1652 hectares, more or less, being Section 21 SO 562645. Part <i>Gazette</i> notice 495457.1.	
Vacant Land, Ward Street – WN1933, C41212, National	Wellington Land District – Ruapehu District	LINZ
Park (12116)	1.5147 hectares, more or less, being Section 22 SO 562645. Part <i>Gazette</i> Notice 4954571.1.	
Roadway – C41213 on LO 25565, National Park	Wellington Land District – Ruapehu District	LINZ
(16374)	0.5605 hectares, more or less, being Section 23 SO 562645. Part <i>Gazette</i> Notice 4954571.1.	
26 Station Road – WN1937, National Park (12120)	Wellington Land District – Ruapehu District	LINZ
	0.1377 hectares, more or less, being Section 24 SO 562645. Part <i>Gazette</i> Notice 4954571.1.	
Tennis Court, Ward Street – WN1941, C41221, National	Wellington Land District – Ruapehu District	LINZ
Park (15276)	0.1187 hectares, more or less, being Section 25 SO 562645. Part <i>Gazette</i> Notice 4954571.1.	

 (γ)

61 59

Property Name/ Address	Description	Land holding Agency	
Rear of Tennis Court, Ward Street – WN2044, C43757, National Park (15311)	Wellington Land District – Ruapehu District 0.1155 hectares, more or less, being Section 26 SO 562645. Part <i>Gazette</i> Notice 4954571.1.	LINZ	
Roadway, Carrol Street – WN2047, National Park (12181)	Wellington Land District – Ruapehu District 0.3031 hectares, more or less, being Section 27 SO 562645. Part <i>Gazette</i> Notice 4954571.1.	LINZ	
House on ROW – WN1930, National Park (12113)	Wellington Land District – Ruapehu District 0.1003 hectares, more or less, being Section 28 SO 562645. Part <i>Gazette</i> Notice 4954571.1.	LINZ	
Grazing Land – WN1925, National Park (12109)	Wellington Land District – Ruapehu District 1.0661 hectares, more or less, being Section 29 SO 562645. Part <i>Gazette</i> Notice 4954571.1.	LINZ	
Carroll Street/Pehi Road – WN1932, National Park (12115)	Wellington Land District – Ruapehu District 0.2607 hectares, more or less, being Section 30 SO 562645. Part <i>Gazette</i> Notice 4954571.1.	LINZ	
Former House Site on ROW – WN1926, National Park (15275)	Wellington Land District – Ruapehu District 0.3282 hectares, more or less, being Section 31 SO 562645. Part <i>Gazette</i> Notice 4954571.1.	LINZ	
Roadway – WN2067, National Park (15320)	Wellington Land District – Ruapehu District 0.2214 hectares, more or less, being Section 32 SO 562645. Part <i>Gazette</i> Notice 4954571.1.	LINZ	
16 Okioi Road, Owhango (LB PF 304)	Wellington Land District – Ruapehu District 0.1012 hectares, more or less, being Section 5 Block II Town of Owhango. All record of title WN44A/501 for the fee simple estate.	LINZ (Treaty Settlements Landbank)	
Kaitieke School	Wellington Land District – Ruapehu District 1.1268 hectares, more or less, being Part Section 1 Block IX Town of Kaitieke. All record of title WN544/279 for the fee simple estate.	Ministry of Education	

Property Name/ Address	Description	Land holding Agency	
National Park School	Wellington Land District – Ruapehu District 1.8822 hectares, more or less, being Lot 3 DP 498732. All record of title 750348 for the fee simple estate.	Ministry of Education	
Orautoha School	Wellington Land District – Ruapehu District 2.4389 hectares, more or less, being Part Section 24 Block XIV Manganui Survey District. All <i>Gazette</i> notice 555014.1.	Ministry of Education	
Raurimu School Camp	Wellington Land District – Ruapehu District 2.2951 hectares, more or less, being Sections 35 and 36 Block XII Kaitieke Survey District. All records of title WN480/225 and WN553/271 for the fee simple estate.	Ministry of Education	
16-18 Omaki Street, Owhango	Wellington Land District – Ruapehu District 0.1618 hectares, more or less, being Sections 4 and 5 Block IX Town of Owhango. Part <i>Gazette</i> 1913, p 3639.	Ministry of Education	
National Park Police Station and houses, 16 Buddo Street, National Park	Wellington Land District – Ruapehu District 0.2113 hectares, more or less, being Section 21, Part Section 5, and Parts Section 20 Block V Town of Waimarino. All proclamations 2700 and 3793, and all Gazette Notice 206146.1.	New Zealand Police	
National Park Fire Station	Wellington Land District – Ruapehu District 0.1012 hectares, more or less, being Section 6 Block VI Town of Waimarino. All record of title WN592/96 for the fee simple estate.	Fire and Emergency New Zealand	
Owhango Fire Station	Wellington Land District – Ruapehu DistrictFi0.0485 hectares, more or less, being Lot 1 DP 498354.ZeAll record of title 737984 for the fee simple estate.Ze		
Raetihi Fire Station	Wellington Land District – Ruapehu District 0.0506 hectares, more or less, being Part Section 53 Block IV Town of Raetihi. All record of title WN974/61 for the fee simple estate.	Fire and Emergency New Zealand	

61

Property Name/ Address	Address Description Land holding Agency	
HSS0025792 HSS0025793	Wellington Land District – Ruapehu District 0.2541 hectares, more or less, being Part Section 241	Kāinga Ora– Homes and Communities
HSS0025795	Town of Raetihi. All record of title WN50C/210 for the fee simple estate.	
HSS0025796, Raetihi		
HSM0001764, Raetihi	Wellington Land District – Ruapehu District	Kāinga Ora– Homes and
	0.0896 hectares, more or less, being Lot 5 DP 50460. All record of title WN14B/635 for the fee simple estate.	Communities
HSS00022715, Raetihi	Wellington Land District – Ruapehu District	Kāinga Ora– Homes and
	0.1000 hectares, more or less, being Lot 2 DP 15937. All record of title WN50A/180 for the fee simple estate.	Communities
HSS00023655, Raetihi	Wellington Land District – Ruapehu District	Kāinga Ora– Homes and
	0.0874 hectares, more or less, being Lot 1 DP 15028. All record of title WN48C/398 for the fee simple estate.	Communities
HSS00025889, Raetihi	Wellington Land District – Ruapehu District	Kāinga Ora– Homes and
	1 [√] ₂ share in fee simple estate being 0.0899 hectares, more or less, being Lot 2 DP 50309 and leasehold estate being Flat 1 and Garage 1 DP 56900. All record of title WN28A/645 (cross lease).	
HSS00024001, Raetihi	Wellington Land District – Ruapehu District	Kāinga Ora– Homes and
	0.0809 hectares, more or less, being Lot 5 DP 21605. All Commercial record of title WN49B/665 for the fee simple estate.	
Part Railway Land	Wellington Land District – Ruapehu District	New Zealand Railways
	0.0091 hectares, more or less, being Part Section 36 Block IV Kaitieke Survey District shown A on SO 35211. All <i>Gazette</i> notice 898290.1.	Corporation
Part Railway Land	Wellington Land District – Ruapehu District 0.0350 hectares, more or less, being Part Section 36	New Zealand Railways Corporation
	Block X Hunua Survey District shown A on SO 35111. Part <i>Gazette</i> notice 874595.1.	corporation

Sf 62

Property Name/ Address	Description	Land holding Agency	
Part Railway Land	Wellington Land District – Ruapehu District 0.0660 hectares, more or less, being Part Section 36 Block X Hunua Survey District shown B on SO 35111. Part <i>Gazette</i> notice 874595.1.	New Zealand Railways Corporation	
Part Railway Land	Wellington Land District – Ruapehu District 0.3120 hectares, more or less, being Part Section 36 Block X Hunua Survey District shown C on SO 35111. Part <i>Gazette</i> notice 874595.1.	New Zealand Railways Corporation	
Part Railway Land	Wellington Land District – Ruapehu District 0.1385 hectares, more or less, being Lot 2 DP 63794. All record of title WN33C/769 for the fee simple estate.	New Zealand Railways Corporation	
Part Railway Land	Wellington Land District – Ruapehu District 0.1385 hectares, more or less, being Lot 3 DP 63794. All record of title WN33C/770 for the fee simple estate.	New Zealand Railways Corporation	
Part Railway Land	Wellington Land District – Ruapehu District 1.2450 hectares, more or less, being Section 1 SO 33977. All Gazette notice 730409.1.	New Zealand Railways Corporation	
Part Railway Land	Wellington Land District – Ruapehu District 0.1313 hectares, more or less, being Section 1 SO 315627. All Gazette notice WN77106.	New Zealand Railways Corporation	
Part Railway Land	d <i>Wellington Land District – Ruapehu District</i> 21.6507 hectares, more or less, being Part Raetihi 4B. Part <i>Gazette</i> 1910, p 597.		
Part Railway Land	Wellington Land District – Ruapehu District 0.1826 hectares, more or less, being Section 6 Block IV Makotuku Survey District. All <i>Gazette</i> 1985, p 4493 .	New Zealand Railways Corporation	
Plantation Reserve, SH 4 Raetihi	Wellington Land District – Ruapehu District 0.7895 hectares, more or less, being Part Section 31 Block VI Makotuku Survey District. Balance <i>Gazette</i> notice 725774.	Department of Conservation (currently vested in trust in Ruapehu District Council)	

63 63

Property Name/ Address	Description	Land holding Agency	
SH 4, Road for Better Utilisation, National Park	Wellington Land District – Ruapehu District 0.1462 hectares, more or less, being Section 17 Block XVI Kaitieke Survey District. All <i>Gazette</i> notice 932020.	New Zealand Transport Agency	
Waimarino Health Centre, 20 Seddon Street, Raetihi	Wellington Land District – Ruapehu District 0.1012 hectares, more or less, being Section 25 Block II Town of Raetihi. All record of title WN20B/1354 for the fee simple estate.	Health New Zealand (formerly Whanganui District Health Board)	
Waimarino Health Centre, 13 Queen Street, Raetihi	Wellington Land District – Ruapehu District 0.1012 hectares, more or less, being Section 36 Block II Town of Raetihi. All record of title WN20B/1355 for the fee simple estate.	Health New Zealand (formerly Whanganui District Health Board)	
Waimarino Health Centre, 22 Seddon Street, Raetihi	Wellington Land District – Ruapehu District 0.0337 hectares, more or less, being Lot 2 DP 4430. All record of title WN44A/516 for the fee simple estate.	Health New Zealand (formerly Whanganui District Health Board)	
Waimarino Health Centre, 16 Seddon Street, Raetihi	Wellington Land District – Ruapehu District 0.0753 hectares, more or less, being Lot 1 DP 79459. All record of title WN46A/33 for the fee simple estate.	Health New Zealand (formerly Whanganui District Health Board)	
Waimarino Health Centre, 11 Queen Street, Raetihi	Wellington Land District – Ruapehu District 0.0738 hectares, more or less, being Lot 3 DP 79459. All record of title WN46A/35 for the fee simple estate.	Health New Zealand (formerly Whanganui District Health Board)	

64 G4

5. SHARED RFR LAND



ATTACHMENTS 5: SHARED RFR LAND

SHARED RFR LAND

Land Holding Agency	Department of Conservation Taranaki Land District - Stratford District		
Property Name/Identifier	Location	Legal Description	
Kohuratahi Road Gravel Reserve	Stratford	3.4778 hectares, more or less, being Section 20 Block XVI Pouatu Survey District. All <i>Gazette</i> 1960, p 1472.	
Mangapapa Roadman's Cottage Local Purpose Reserve	Stratford	1.2335 hectares, more or less, being Lot 1 of Subdivision 1 of Section 11 Block II Pouatu Survey District. All <i>Gazette</i> notice 428712.	
Tahora Domain	Stratford	Stratford 3.0236 hectares, more or less, being Sections 44, 46, 47, 48, 65 and Part Section 45 Town of Tahora, and Section 17 Block VI Pouatu Surve District. All record of title 499187 for the fee simple estate.	
Land Holding Agency	LINZ Taranaki Land District - Stratford District		
Property Name/Identifier	Location	Legal Description	
Raekohua Road (11588)	Stratford	2.4827 hectares, more or less, being Section 1 SO 7031. Part <i>Gazette</i> 1899, p 1361.	
Land Holding Agency	LINZ (Treaty Settlements Landbank) Taranaki Land District - Stratford District		
Property Name/Identifier	Location	Legal Description	
593-595 Raekohua Road (PF 1006)	Stratford	1.3405 hectares, more or less, being Section 17 Block VII Pouatu Survey District. All record of title TNK3/819 for the fee simple estate.	
Land Holding Agency	Office for Māori Crown Relations – Te Arawhiti Taranaki Land District - Stratford District		
Property Name/Identifier	Location	Legal Description	
Mangapapa Road	Stratford	0.46 hectares, approximately, being Crown Land Block II Pouatu Survey District. SO 1581. PID 4629267.	

66

ATTACHMENTS

6. RAURIMU STATION PROPERTY



ATTACHMENTS 6: RAURIMU STATION PROPERTY

RAURIMU STATION PROPERTY

Property Name/ Address	Description	Land holding Agency
Raurimu Station property	Wellington Land District – Ruapehu District	Landcorp Holdings Limited
	2503.8638 hectares, more or less, being Sections 2, 3 and 4 SO 36593, and Lot 2 DP 394961. All record of title 382148 for the fee simple estate.	



7. TAHORA BUS STOP PROPERTY

81 69

ATTACHMENTS 7: TAHORA BUS STOP PROPERTY

TAHORA BUS STOP PROPERTY

Land Holding Agency Property Name/Identifier	LINZ (Treaty Settlements Landbank) Taranaki Land District - Stratford District	
	Location	Legal Description
Tahora Bus Stop property (PF 1984)	Stratford	0.0838 hectares, more or less, being Section 37 Town of Tahora. All record of title 637600 for the fee simple estate.

70

8. SCHOOL HOUSE SITE DIAGRAMS



ATTACHMENTS 8: SCHOOL HOUSE SITE DIAGRAMS



ATTACHMENTS 8: SCHOOL HOUSE SITE DIAGRAMS



0

()

9. DEFERRED SELECTION PROPERTY DIAGRAMS

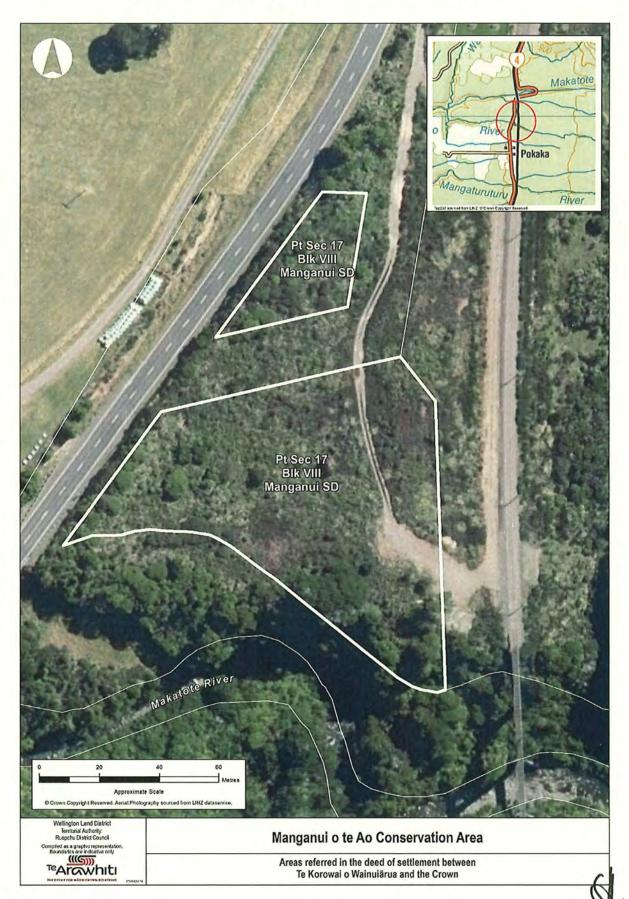




0

ATTACHMENTS 9: DEFERRED SELECTION PROPERTY DIAGRAMS

75



0

ATTACHMENTS 9: DEFERRED SELECTION PROPERTY DIAGRAMS

76



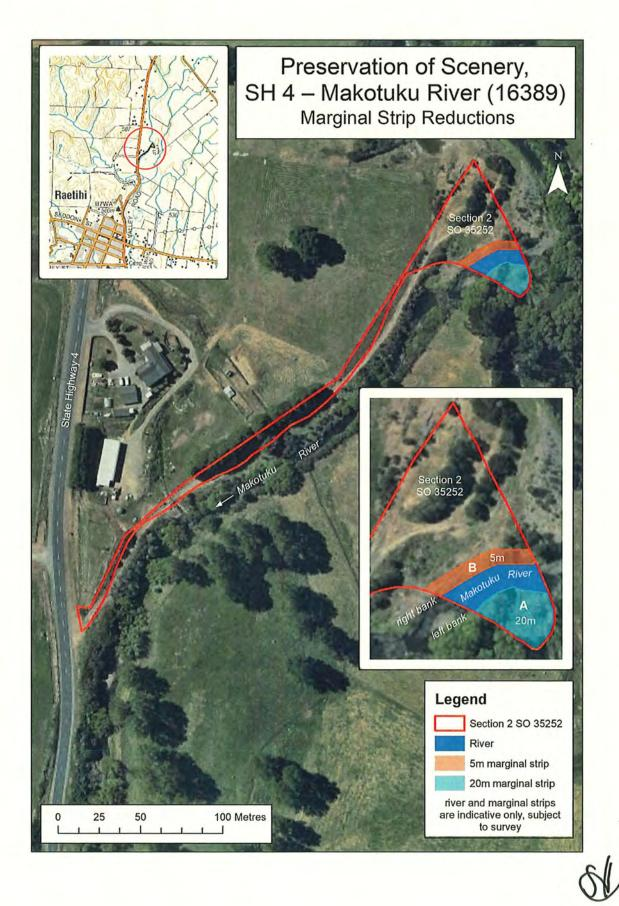
)

ATTACHMENTS 9: DEFERRED SELECTION PROPERTY DIAGRAMS

10. MARGINAL STRIP REDUCTION MAP



ATTACHMENTS 10: PRESERVATION OF SCENERY, SH4, MAKOTUKU RIVER, RAETIHI



()

11. REDRESS PROPERTIES AND DEFERRED SELECTION PROPERTIES



ATTACHMENTS 11: REDRESS PROPERTIES AND DEFERRED SELECTION PROPERTIES

REDRESS PROPERTIES AND DEFERRED SELECTION PROPERTIES TO WHICH SECTION 19 OF THE DRAFT SETTLEMENT BILL (LAND SUBJECT TO TE AWA TUPUA (WHANGANUI RIVER CLAIMS SETTLEMENT) ACT 2017) APPLIES AS AT THE DATE OF THIS DEED

Cultural Redress Properties

Name of Property
Ohoutahi property
Pīpīriki property
Taumatamāhoe property
Tahorapāroa property
Ramanui property
Putikituna property
Tangahoe property
Tāngarākau Forest property
Whangamōmona property
SH4/Ward St, National Park property
Mangatiti Road, Ruatiti property

Commercial Redress Properties

Name of Property	
28 Carroll Street, National Park (PF921)	

ATTACHMENTS 11: REDRESS PROPERTIES AND DEFERRED SELECTION PROPERTIES

Deferred Selection Properties

Name of Property
Part Makatote Scenic Reserve site A
Part Makatote Scenic Reserve site B
Manganui o te Ao Conservation Area
Ohura Rd/SH43, Marco (11519)
Ohura Rd/SH43, Marco (11517)
Main St, Kaitieke Road and Marama Street, Kaitieke (11830)
Ihaka St, Kaitieke (11937)
Ihaka St, Kaitieke (11829)
Ohura Rd/SH43, Marco (11518)
Vacant Land adjacent Waimarino Reserve, National Park (15277)
Mangatiti Rd, Ruatiti (15805)



12. DRAFT SETTLEMENT BILL

SI 83

ATTACHMENTS 12: DRAFT SETTLEMENT BILL

64 84